### TBNRD Stakeholder Meeting #1 Minutes

Project: 2<sup>nd</sup> Increment Stakeholder Process for Tri-Basin NRD Integrated

Management Plan (IMP)

Subject: Stakeholder Meeting #1

Date: Wednesday, September 12, 2018 from 7:00 p.m. – 8:30 p.m.

Location: Tri-Basin NRD Office, 1723 Burlington St, Holdrege, NE 68949

#### I. Welcome

- a. John Thorburn, Tri-Basin NRD (TBNRD) general manager, opened the meeting at 7:02 p.m. CT. He acknowledged the open meetings act on the wall and stated that the notice of the meeting was published in the newspaper. John introduced Jennifer Schellpeper, NeDNR, and invited the stakeholders and the public to introduce themselves. The attendance sheet is included. (Attachment A).
- b. John Thorburn stated that the purpose of the meeting is to begin the process of the second increment of the TBNRD Platte Basin Integrated Management Plan (IMP) and emphasized the importance of the stakeholders in this process. He stated this is more of an introductory meeting to get everyone on the same page and there will be at least two more meetings to come. John thanked the stakeholders for their attendance during this busy time of the year.
- **c.** John went over the agenda (Attachment B), and discussed the contents of the stakeholders' binders.
- **d.** Copies of all presentations are included (Attachment C).

#### II. Who are we?

a. John Thorburn briefly discussed background information on TBNRD, including their primary purpose and responsibilities regarding the protection of soil and water in Gosper, Phelps, and Kearney counties. He discussed how water is measured in the area via wells and how they monitor changes over time including groundwater levels and changes due to rainfall and irrigation. He stated that the purpose of integrated water resources management is to manage groundwater to protect streamflows, and reiterated that is why we are here tonight.

**Question:** Does each county have to have a separate integrated management plan?

- John: Each basin has to regulate for specific conditions in that basin. Each basin has different limitations and requires different regulations.
- b. Jennifer Schellpeper, NeDNR, presented a history of the role of NeDNR in state water planning and how NeDNR supports integrated management across Nebraska as well as the interstate agreements. She acknowledged the mission statement of NeDNR and information available on the NeDNR website. She discussed the pillars of water management, which include: policy, science, and the planning process, and indicated the necessity of all three. She referenced a graphic in the presentation demonstrating Nebraska Water Policy and the various agencies across the state and their roles water management in Nebraska.

#### III. Why are we here?

a. Jennifer Schellpeper discussed the components of integrated management planning, starting with science as the base of management plans, stakeholder involvement, the goals and objectives for water planning, and implementation of the plan. She acknowledged that the process is iterative and changes and improvements are made to the goals and objectives based on updated science and stakeholder involvement. The purpose of this group is to update the goals and objectives of the first increment IMP. She reiterated that this is a collaborative process between the state, the NRD, and the stakeholders, and that the ultimate goal is agreement from all parties. She stated the stakeholder roles and responsibilities, which are to: communicate local water issues and concerns, guide the development of goals and objectives, relay information learned at meetings to the public, bring back comments to the meetings, and commit to attend meetings and fulfill these roles. She stated the roles of the NRD and NeDNR are to: acquire information from stakeholders, help formulate goals, coordinate with each other, determine feasible actions for plan implementation, and write the IMP.

#### IV. How did we get here?

a. Jennifer Schellpeper covered the statutory authorities for this process – Legislative Bill 962 that passed in 2004, which allows this proactive process for integrated management. She explained the criteria in statute that define the overappropriated basin designation. She stated the area upstream of Elm Creek was declared overappropriated in September of 2004. She noted the integrated management process includes working with all NRDs across the overappropriated basin to develop IMP's, along with a basin-wide plan on which all the basin NRDs and NeDNR agree. She discussed the statutory requirements for what needs to be contained in the IMP's. She then detailed the Platte River Recovery and Implementation Plan (PRRIP) – the interstate agreement that applies in the Platte Basin – and how it guides water management decisions due to necessary compliance with the Endangered Species Act. She acknowledged that costs are likely to increase in the second increment.

#### V. What has been done?

a. Jennifer Schellpeper went over the first increment of TBNRD IMP and current status of the basin-wide planning effort, which is still a draft at this point. She directed stakeholders to the first tab in their binders that includes a copy of the first increment TBNRD IMP and encouraged stakeholders to read through the goals and objectives listed.

#### VI. Tri-Basin NRD IMP

a. Tri-Basin NRD Projects: John Thorburn discussed specific projects that TBNRD is executing to implement their IMP. He noted past regulatory actions to protect streamflows including certifying groundwater irrigated acres, transfers of certified irrigated acres, and regulation of increases in water use for large commercial and industrial uses. He stated that TBNRD agrees to offset depletions from groundwater pumping over 1997 levels as part of their IMPs. The current IMP includes both overappropriated and fully appropriated portions of the Platte basin and targets for offset to reduce impact to or supplement streamflow by 2020.

Question: Are these numbers going up or down?

John: It looks like they are in a steady state. There is going to be a substantial adjustment in post-1997 offset requirements in Central Platte and Twin Platte NRDs, but in TBNRD, we are right where we expected to be.

John Thorburn stated TBNRD has done several things to offset impacts. Their main offset mechanism has been working with CNPPID to divert high Platte flows into canals to be recharged into the ground. He then discussed the cost of high flow diversions, and the difference between direct and indirect streamflow augmentation. An alternative to augmentation includes paying farmers not to irrigate, but that is expensive and economically counterproductive. He discussed the North Dry Creek Streamflow Augmentation Project as an example of direct streamflow augmentation in TBNRD.

- b. COHYST data & modeling: Jennifer Schellpeper discussed the type of data needed to run the models, including: how water recharges into the system, the variability in geology throughout the basin, water use in different crops, and irrigation development throughout time and throughout the basin. She briefly went over the history of COHYST and its purpose, which is to predict, evaluate, and inform water resources management in the Platte Basin throughout time by looking at water supply and uses and the aquifer response and aquifer/stream interaction.
- c. Stream depletions 101: Jennifer Schellpeper discussed how water moves through the system and how modeling can indicate past impacts or predict effects of new impacts to streamflow depletions due to several factors. She also discussed the variables that affect stream depletions including geology, aquifer size, geometry of the surface water streams, well location, and pumping rates. She then summarized why we need models and the importance of understanding the connection between groundwater and surface water. Current modeling

efforts include COHYST and the Western Water Use Model (WWUM), which is used in the western parts of Nebraska.

d. Lessons learned: Jennifer Schellpeper discussed the lessons learned from the first increment of the IMP. They have learned that water is expensive and not always readily available and that funding fluxes over time. She noted the Platte Overappropriated Area Committee (POAC) & the Platte Basin Coalition (PBC) have been very successful so far. She noted that there is a need for better communication and better timeliness of analyses and that education and outreach need improvement. There are also challenges in identifying fully appropriated and overappropriated distinctions, challenges in finding water demand and supply balance, and in defining sustainability.

John Thorburn then discussed the lessons learned specifically for the TBNRD. They found that the North Dry Creek Project would be most cost-effective project, but is very dependent on streamflows. He stated excess flow diversions are cost effective and have multiple benefits, but high streamflows don't occur every year, so there is risk in relying on that option alone as an offset mechanism.

#### VII. Stakeholder discussion

a. John Thorburn asked stakeholders what motivated them to participate in this planning process:

#### Responses:

- Young farmer, wants to learn more about groundwater management
- Motivated by fear of the past (fear of no more irrigation in 90s) and has been involved for benefit of future generations – important to livelihood
- Seen problems over time being solved & had no idea 50 years ago this was possible - impressed with better water management
- Writing water book, have interest in new information on water; has history in NRD; wants to pass info to new generation; educational benefit of being here – to spread the word
- Involved in first IMP 10 years ago, economic viability of agriculture
- Positive outlook here in Tri-Basin similar to 10 years ago
- Central Director & irrigator, here to learn the process and to see another perspective (from IMP side)
- NPPD: here to protect surface water uses in Platte to make sure PRRIP succeeds
- Lifelong interest in irrigation

**Question:** Have we drilled more wells than we should have?

John: I wouldn't state it that way because there are no illegal wells in TBNRD; every well that has been drilled was drilled legally. We probably should have evaluated our use and our capacity for use of water, but in this district we are very fortunate with a plentiful groundwater supply.

**Question:** Is there ever a possibility of limiting the amount of water pumped in an overappropriated area?

John: Yes, that is a possibility. Regulation is the cheapest form of offset, but it's also one that has a significant impact on the economy, and we want to avoid regulation unless it is absolutely necessary because that is economically not beneficial for the area, which is key.

**Question:** Have other offset projects been working? (Phelps, Elwood, etc.)

John: We will review effects of offset projects in future meetings. Initial results show we have covered required offsets and probably even overcompensated. So, we are in a pretty good position.

### b. John asked stakeholders, as water users, what are your worries about the future?

#### Responses:

- Denver's demand for more water
- Continued depletions from wells
- Sustainability those that use water for non-agriculture, the general public doesn't understand importance of agriculture
- South Platte & North Platte River flows coming into the state, will these decrease?
- Economic viability of agriculture, taxes, land value
- Worried about the choice of wording when educating (e.g., pumping), give bad impression by way of speaking to public. We need to clarify the difference between pumping and consumptive use when we use those words.
- Don't worry too much about it currently; people seem to be educated and are using their water wisely now
- Don't worry so much anymore: in the past, neighboring states viewed "our irrigation" as negative. Worried about having a hard time holding onto our water in the future. As a farmer, I used to use more water, but use less now that is a positive thing. We will adjust and if you don't, someone else will.
- Worried about the increase in cost of irrigation if we pay more for water or having to pay for water at all

## c. John asked, as a stakeholder, what other information do we need to provide in order for you to be successful?

#### Response:

 Would like to see where are we in regards to the goal and what the future holds

#### VIII. Next steps

a. Jennifer Schellpeper discussed the timeline of the second increment including stakeholder meetings, drafting the IMP, party agreement, initial agreement letters, public hearing, final agreement letters, orders, and effective date (summer of 2019 for TBNRD). **Question:** Are there any other water management entities in Colorado or Wyoming that are worth visiting with or learning from? Specifically, regarding water use for cities and how they control that.

Stakeholder: In Colorado, there are multiple projects that are still in development. I don't know that they will be able to give us much. Our situation is different and we have different things going on. They do the same kind of stuff though, they have an offset program for their wells.

John: In terms of groundwater management, we don't have all the answers, but Nebraska's NRDs are way ahead of the rest of the United States in regards to groundwater management.

#### IX. Public comment:

- a. Referring to the question earlier "Did we over-pump too many wells?" It depends on the supply. This year, we had plenty of water and no part of the basin was overappropriated this year. We need to address how to manage a drought scenario for the future.
- X. Meeting adjourned: 8:52 p.m.
- XI. Attachments:

Next Meeting: December 12, 2018 at 1:00 p.m. @ TBNRD Office

### TBNRD IMP Meeting

### September 12, 2018

#### NAME

#### REPRESENTING

Randy Zach	NPPD	`
DAVE ROWR	CNPPID	
Son Krans	ENPPID	
Brian Hamon	NEDUR	
dessie Strom	Newe	
Kari Durgart	NeDNR	
Larry Keynolds	Tri-Basin-	
Dave Nickel	Kearney	
Bussell & Edeal	Kearney	
Jim Ostgrin	Phelps Eventy Commi, Holdberg	pe
Overson I helm	Landowner	J
Blake Reynolds	Land/water user	
Jenile Scholm	NeDUR	
John Thorburn	TBNRD	
Bob Pahlgren	Bertrand	
J	,	
	÷	





#### **Agenda**

Project: 2<sup>nd</sup> Increment Stakeholder Process for Tri-Basin NRD Integrated

Management Plan (IMP)

Subject: Stakeholder Meeting #1

Date: Wednesday, September 12, 2018 from 7:00 p.m. – 8:30 p.m.

Location: Tri-Basin NRD Office, 1723 Burlington St, Holdrege, NE 68949

#### **Topics:**

1. Welcome

2. Who are we?

3. Why are we here?

4. How did we get here?

5. What has been done?

6. Tri-Basin NRD IMP

a. Tri-Basin NRD Projects

b. Stream depletions 101

c. COHYST data & modeling

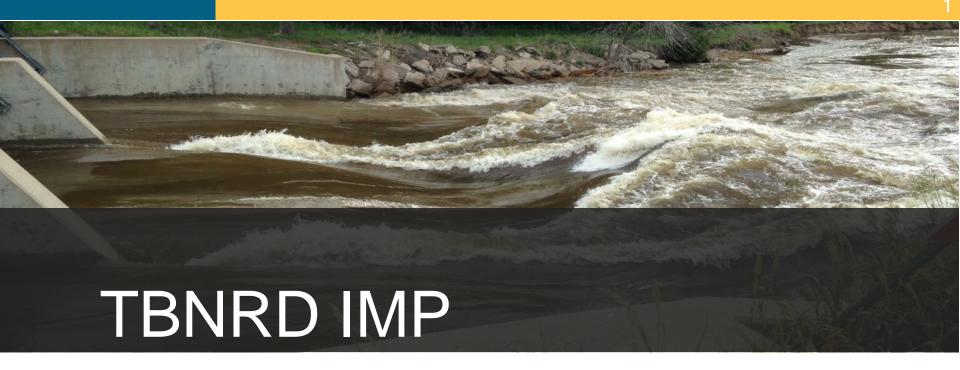
d. Lessons learned

7. Stakeholder discussion

8. Next Steps

9. Public comment

Next Meeting: December 12, 2018 at 1:00 p.m. @ TBNRD Office



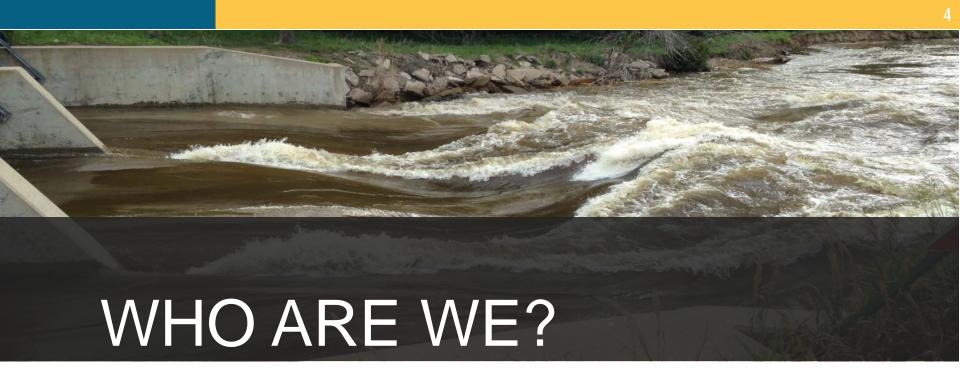
Meeting 1

## TODAY'S AGENDA

- Welcome
- Who are we?
- Why are we here?
- How did we get here?
- What has been done?
- Tri-Basin NRD IMP
  - Tri-Basin NRD Projects
  - Stream depletions 101
  - COHYST Data & Modeling
  - Lessons learned
- Stakeholder discussion
- Next Steps
- Public comment

## WELCOME

- Open meeting notice
- Safety & logistics
- Introductions



Tri-Basin Natural Resources District (TBNRD)

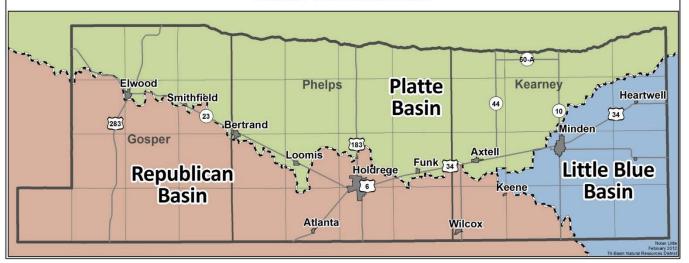
Nebraska Department of Natural Resources (NeDNR)



## Tri-Basin NRD

- Responsible for protecting soil and water resources of Gosper, Phelps and Kearney counties
- Governed by a 13-member board of directors
- District includes portions of Platte, Republican and Little Blue river basins

## Tri-Basin Natural Resources District Basin Boundaries





## We plant trees and shrubs



## We create and maintain wildlife habitat



## We operate seven drainage improvement projects (IPAs)



## We educate students and the public about natural resources conservation



## We provide cost-share to landowners for soil and water conservation practices



## We enforce state laws prohibiting humancaused erosion damage



## We enforce state laws prohibiting excessive irrigation runoff



## We protect groundwater



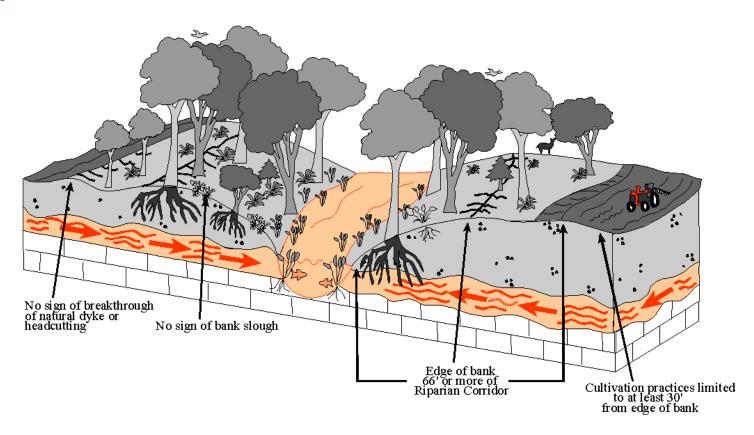
## We protect it from diminishment



## We protect it from contamination



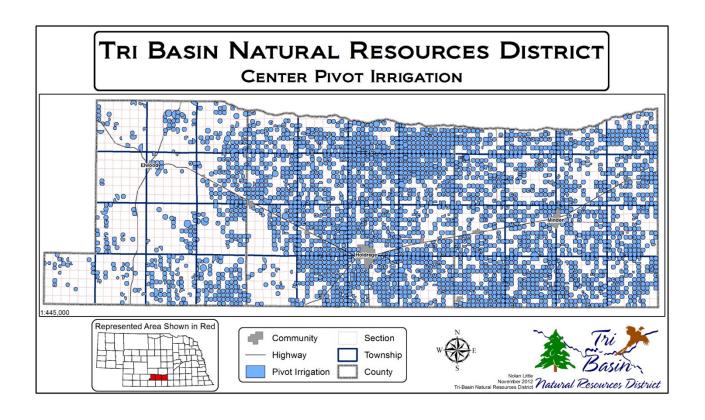
## We protect streamflows

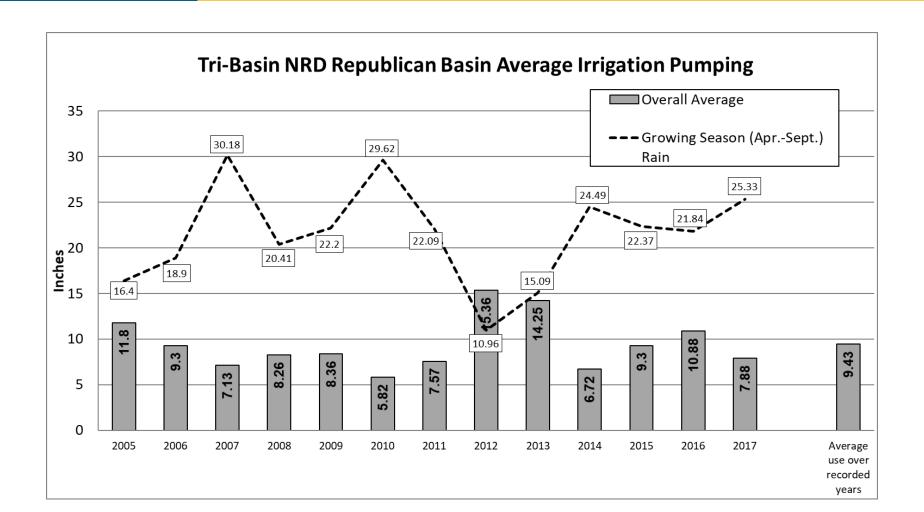


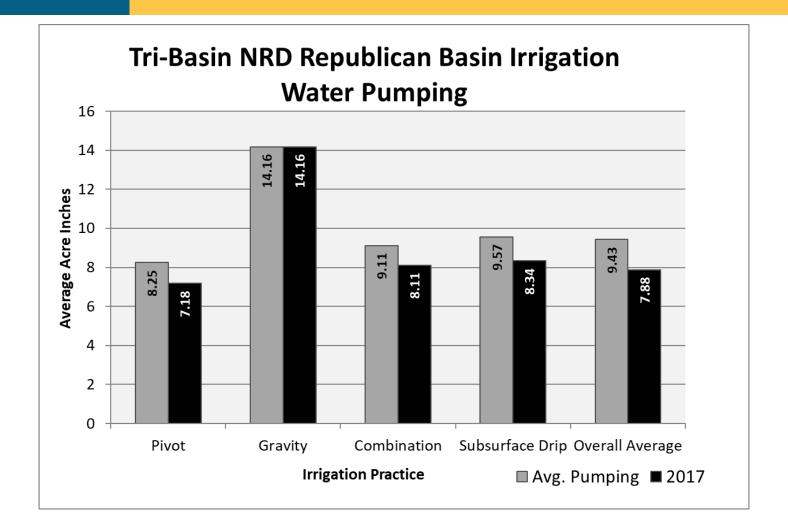
## Nebraska Groundwater Law

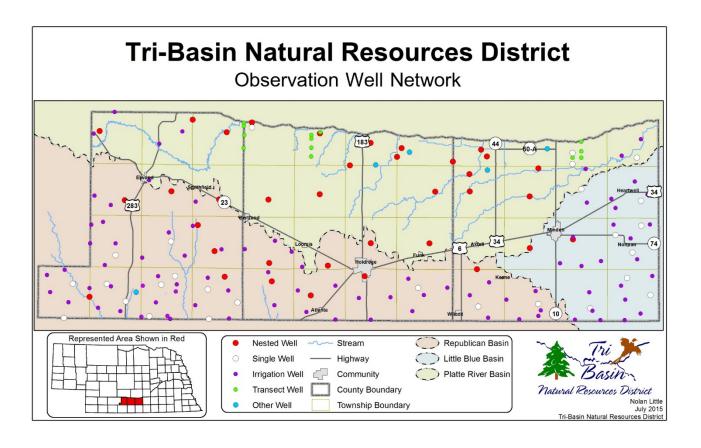
- Groundwater and surface water are owned by The People (the state)
- Landowners have the right to use groundwater for beneficial purposes on their own property
- Groundwater use is governed by correlative rights (all users share in a shortage) and regulated by NRDs
- Surface water use is governed by prior appropriation (first in time, first in right) and regulated by state Department of Natural Resources

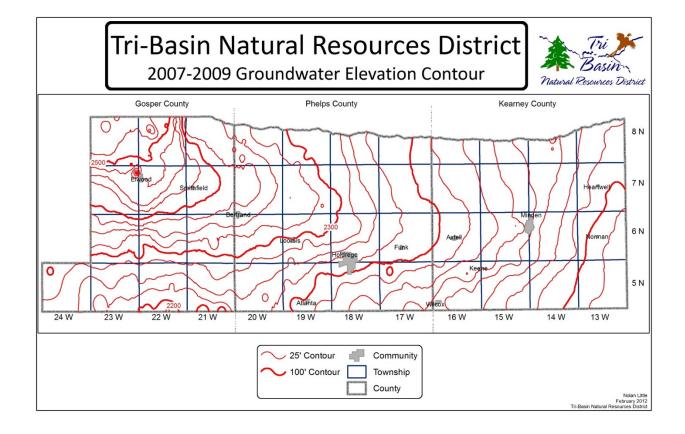
# Groundwater Quantity Management

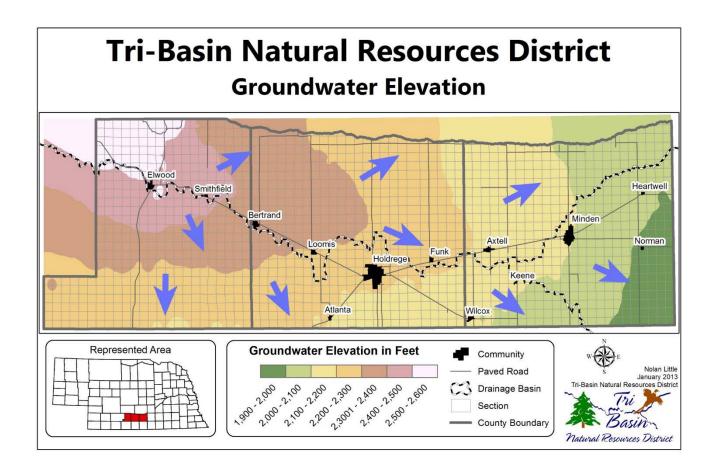




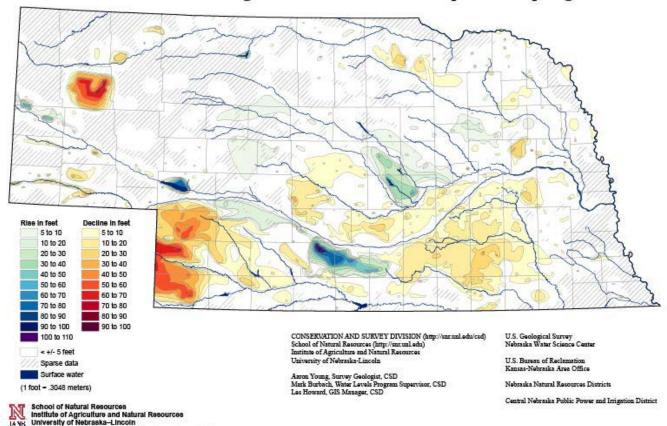








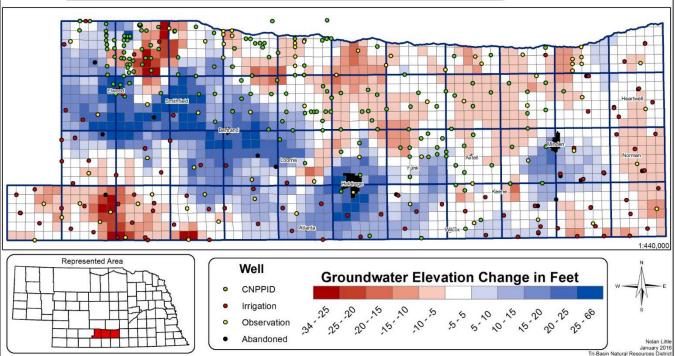
#### Groundwater-level Changes in Nebraska - Predevelopment to Spring 2014

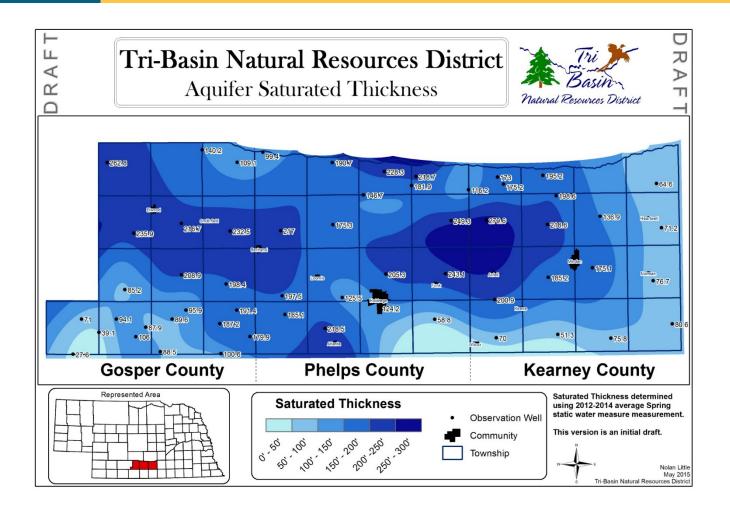


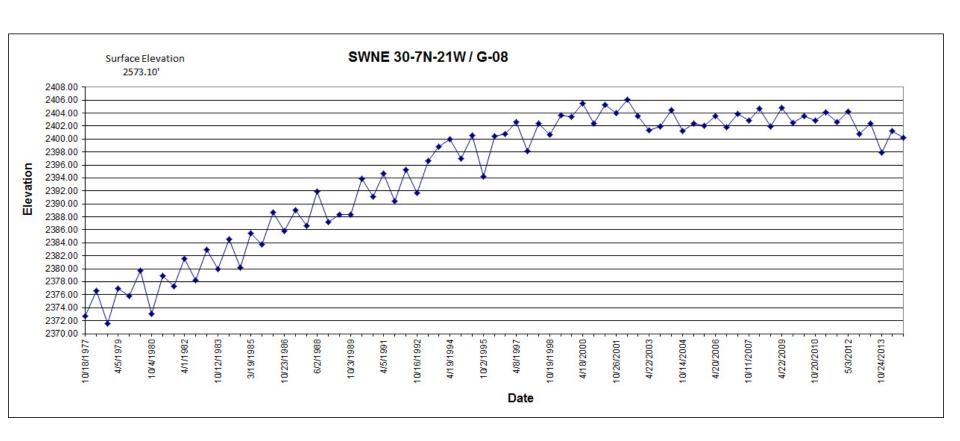
#### Tri-Basin Natural Resources District

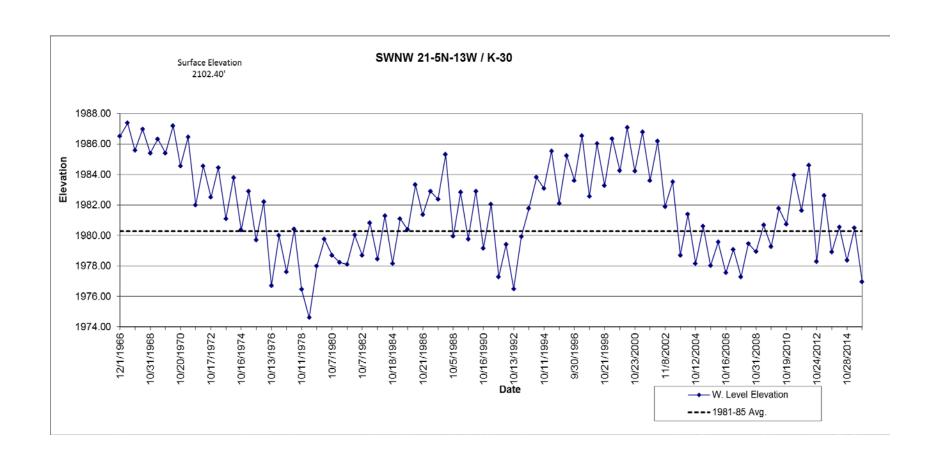
Change in Groundwater Elevation 2013-2015 Average vs 1981-1985 Average





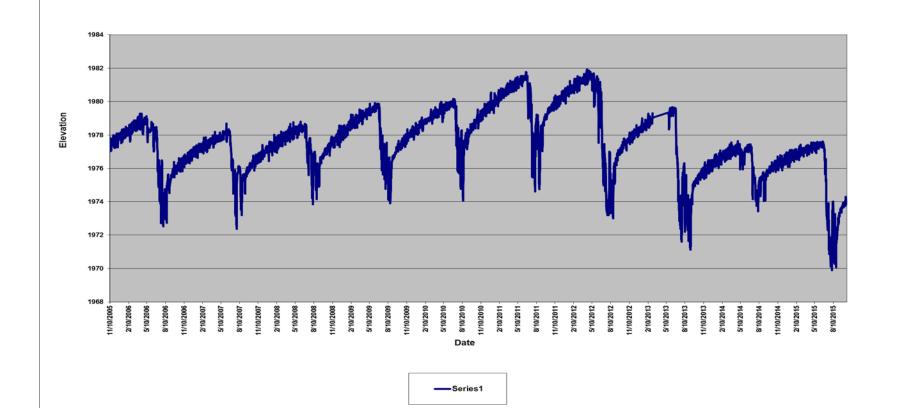


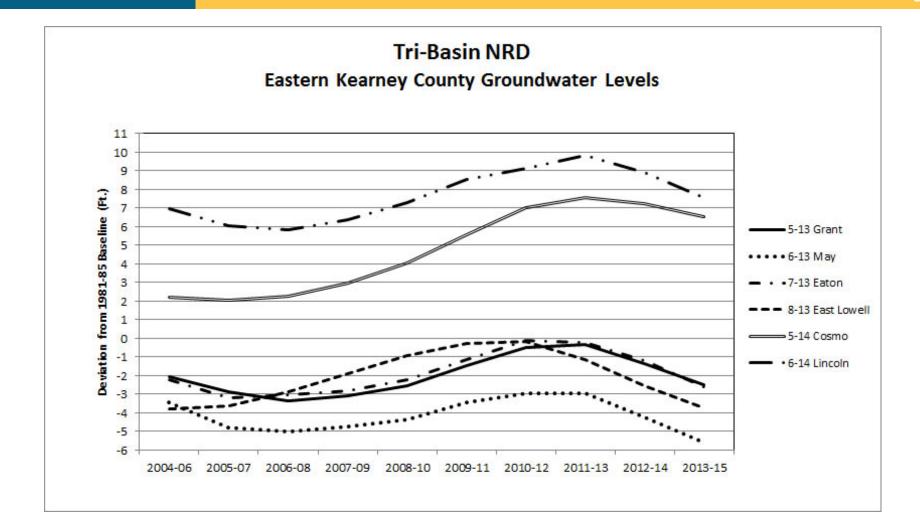




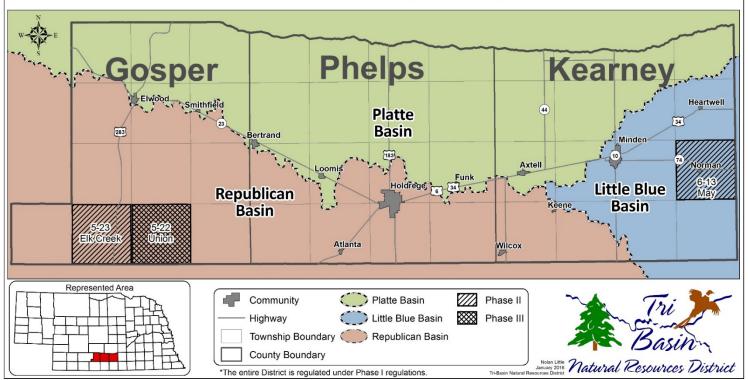
Surface Elevation 2077.60'

#### NENE 28-6N-13W K-113





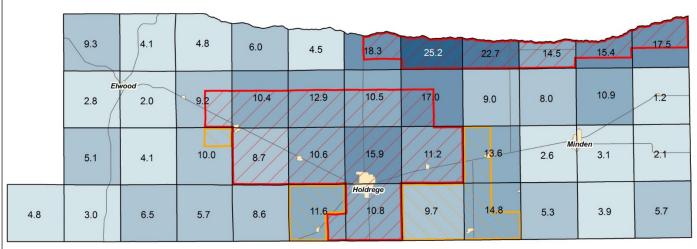
### Tri-Basin Natural Resources District Groundwater Quantity Management




## Groundwater Quality Management

#### Tri-Basin Natural Resources District

2015 Average Sampled Nitrate Level by Township





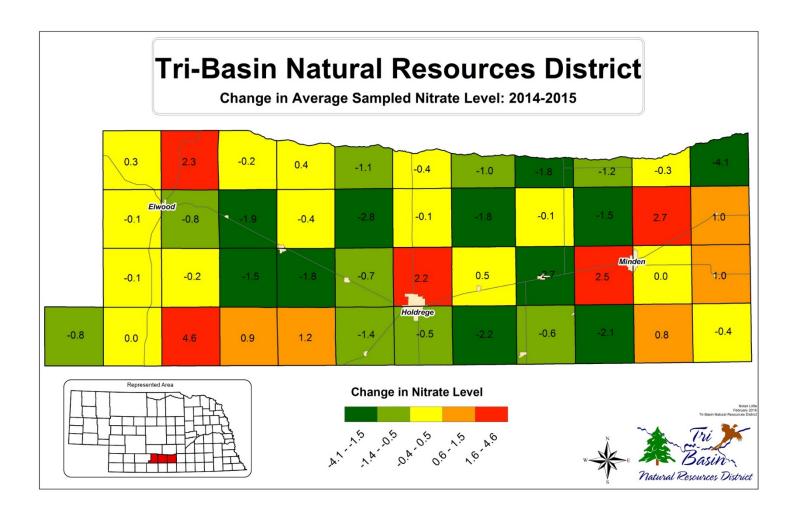


**Nitrate Level** 





Natural Resources District



# Integrated Water Resources Management

#### Integrated water resources management

- Managing groundwater to protect streamflows.
- Required by state law (LB 962-2004)
- Also required to help Nebraska meet requirements of interstate agreements (e.g., Republican River Compact)


## Integrated water resources management (continued)


- Regulation is based on meeting requirements of joint integrated management plans (IMPs) in Platte and Republican basins.
- ➤ Current Platte IMP runs through 2019.
- ➤ Current Rep. Basin IMP runs through 2021.
- > IMP for the Little Blue portion of the District is under development

#### NEBRASKA

Good Life. Great Water.


**DEPT. OF NATURAL RESOURCES** 













#### **Agency Mission**

#### **VISION**

 The DNR is dedicated to working with Nebraska's citizens and leaders for the effective management and conservation of the State's water and land resources.

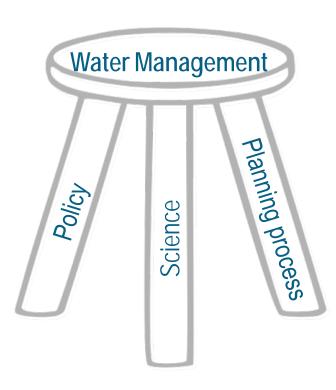
#### **MISSION**

 Committed to perform our statutory responsibility to manage and conserve the State's water and land resources.

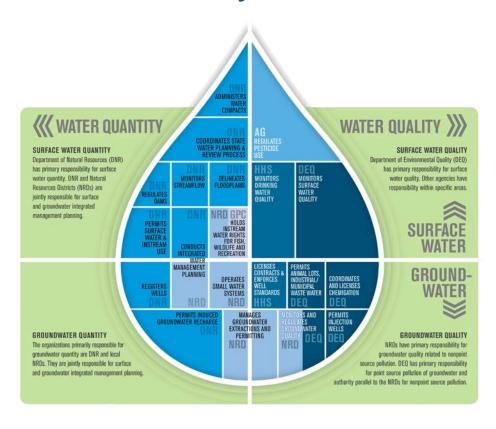
#### **Available Information**

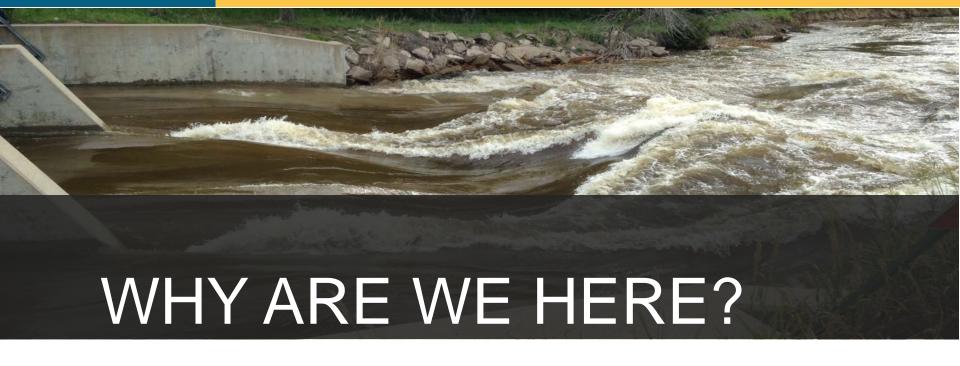
- New Website Design <a href="http://dnr.ne.gov/">http://dnr.ne.gov/</a>
- Statewide Water Planning <a href="https://dnr.nebraska.gov/water-planning/statewide-water-planning/statewide-water-planning">https://dnr.nebraska.gov/water-planning/statewide-water-planning</a>
   planning
- Streamgaging <a href="https://dnr.nebraska.gov/surface-water/streamgaging">https://dnr.nebraska.gov/surface-water/streamgaging</a>
- NERain <a href="https://nednr.nebraska.gov/nerain">https://nednr.nebraska.gov/nerain</a>
- Ice Jam Monitoring <a href="https://dnr.nebraska.gov/floodplain/ice-jam-reporting">https://dnr.nebraska.gov/floodplain/ice-jam-reporting</a>
- INSIGHT <a href="https://nednr.nebraska.gov/INSIGHT/">https://nednr.nebraska.gov/INSIGHT/</a>

#### Three Pillars of Water Management



#### Nebraska's Water Policy





**Process Summary** 

#### PROCESS SUMMARY

Upper Platte Basin-Wide Planning

**Statutory Authority** 

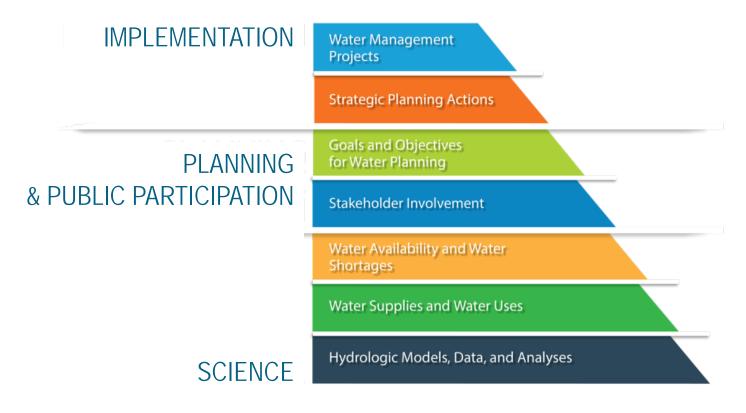
(How did we get here?)

**Current Basin-Wide Plan** 

(What has been done?)

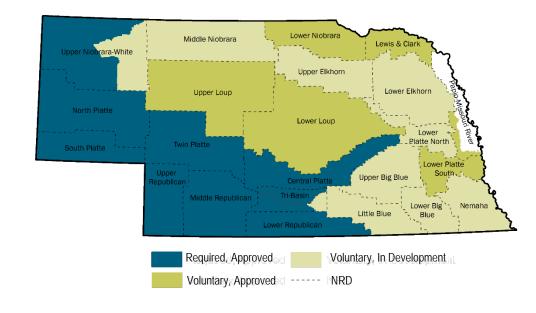
Basin-Wide Plan & IMPs

#### INTEGRATED WATER MANAGEMENT



## INTEGRATED MANAGEMENT PLANNING IS A COLLABORATIVE PROCESS

- NeDNR + a Natural Resources District (NRD)
  - IMP development
  - Plan implementation
- Stakeholder collaboration (seeking agreement)



#### STAKEHOLDER ROLES

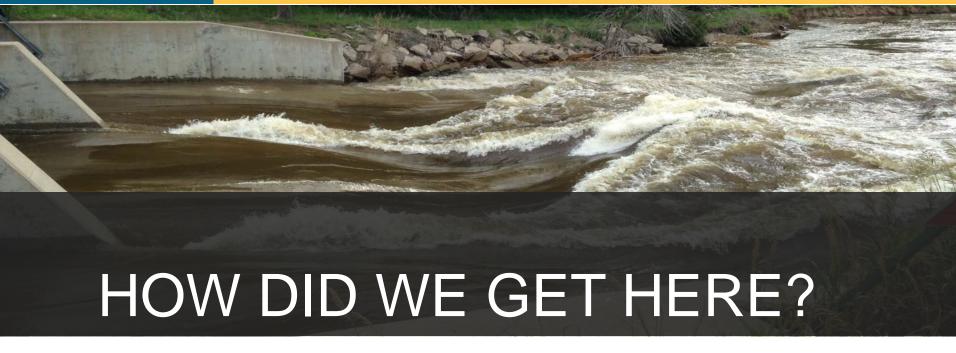
- ➤ Convey local water issues/concerns
- ➤ Guide development of goals and objectives
- ➤ Disseminate information to local groups about IMP
- > Attend meetings



#### NRD & NeDNR ROLES

- Acquire/disseminate information/data needed for stakeholder process
- Help formulate goals and objectives with stakeholders
- ➤ Coordinate with each other, stakeholders, facilitators throughout IMP process
- Help determine/convey feasible actions for plan implementation
- Write the Integrated Water Management Plan






**Statutory Authority** 

#### LB 962

Platte Overappropriated Area Basin-Wide Plan

- New Nebraska State Law
  - Legislative Bill 962 passed in 2004
- Groundwater Management and Protection Act



#### STATUTORY DEFINITION § 46-713(4)(a)

Platte Overappropriated Area Basin-Wide Plan

#### Why?

- ➤ Criteria for an overappropriated basin designation
  - Interstate agreement
  - Moratorium on surface water appropriations
  - Stays on well construction

#### When?

Designated in September 2004

#### Where?

Above Kearney Canal diversion

#### STATUTORY REQUIREMENTS § 46-715(2)(a)

The plan shall include **clear goals and objectives** with a purpose of sustaining a **balance** between water uses and water supplies so that the **economic** viability, **social** and **environmental** health, safety, and welfare of the basin can be achieved and maintained for both the **near term** and the **long term.** 

#### STATUTORY REQUIREMENTS § 46-715(2)(b) – (e)

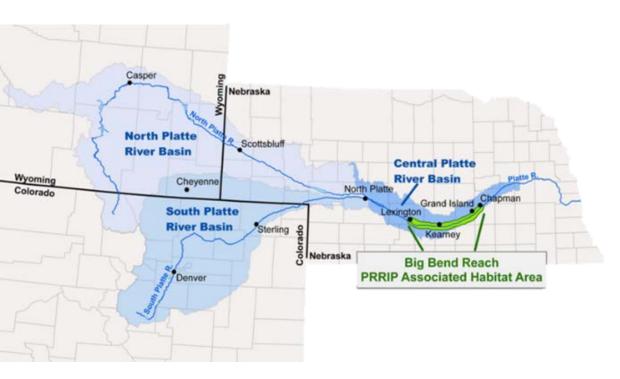
- > A map of the area subject to the integrated management plan;
- > At least one ground water control and at least one surface water control
- > A monitoring plan
  - Plan to gather and evaluate data, information, and methodologies to increase understanding of the surface water and hydrologically connected ground water system, and test the validity of the conclusions and information upon which the integrated management plan is based.

#### STATUTORY REQUIREMENTS § 46-715(4)

- Ground water and surface water controls shall
  - a. Be consistent with the goals and objectives of the plan
  - b. Ensure Nebraska compliance with interstate agreement
  - c. Protect existing users (groundwater and surface water) from new uses

#### INTERSTATE AGREEMENT – PRRIP

Platte River Recovery Implementation Program; § 46-715(4)(b)




- ➤ Began January 1, 2007
- Basin-wide effort by Department of Interior, Colorado, Wyoming, and Nebraska
- Implementation of PRRIP is incremental.
  - The first increment is 13 years (2007-2019), extension through 2032 is expected.

#### INTERSTATE AGREEMENT – PRRIP

Platte River Recovery Implementation Program; § 46-715(4)(b)

- > Endangered species
  - Improve habitat for four threatened and endangered species
    - Whooping Crane
    - Piping Plover
    - Least Tern
    - Pallid Sturgeon
  - Provide ESA Section 7 and Section 9 coverage for all water users in the basin
    - Avoid use of alternative ESA enforcement measures



#### INTERSTATE AGREEMENT – PRRIP

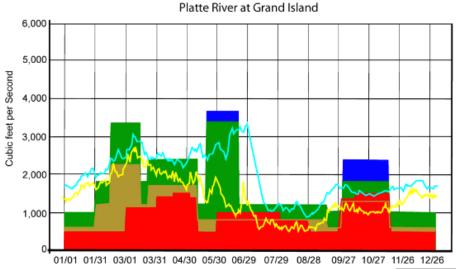
Wet Year USFWS "Targets"
Average Year USFWS "Targets"
Dry Year USFWS "Targets"
Nebraska Instream Flows

Average Flow 1975-2002 Median Flow 1975-2002

Platte River Recovery Implementation Program; § 46-715(4)(b)

#### Comparison

USF&WS "Target Flows", Nebraska "Instream Flows",
Average and Median Flows/
Platte River at Grand Island



Dates

- Target & state-protected flows
  - Reducing deficits to FWS Target Flows by average annual of 130,000 to 150,000 AFY
  - "Pulse" flows for adaptive management

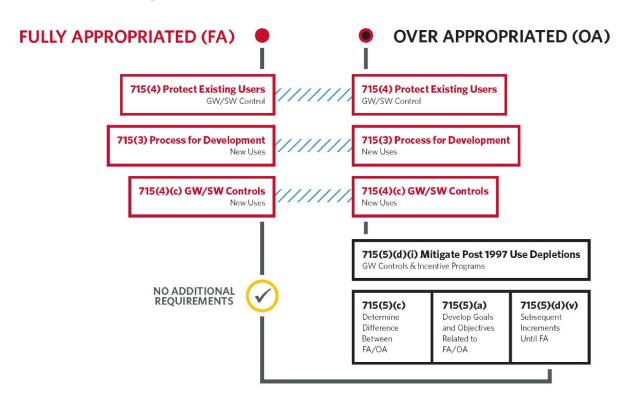
Nebraska Department of Natural Resources January 31, 2005

#### STATUTORY REQUIREMENTS § 46-715(5)(a)

#### ➤ Basin-Wide Plan

- When the designated overappropriated area lies within two or more natural resources districts, the department and the affected natural resources districts shall jointly develop a basin-wide plan for the area designated as overappropriated
- Such plan shall be developed using the consultation and collaboration process
- Shall be developed concurrently with the development of the integrated management plan
- Shall be designed to achieve, in an incremental manner described the goals and objectives described in 46-715(2)
- The basin-wide plan shall be adopted after hearings by the department and the affected natural resources districts.

#### STATUTE § 46-715 INTERPRETATION



# BASIN-WIDE PLAN VS. INTEGRATED MANAGEMENT PLAN

- ➤ Statute calls for a Basin-wide Plan (BWP) and individual Integrated Management Plans (IMP) in NRDs that have overappropriated area
- BWP is for the area designated as overappropriated
- > IMP encompasses both overappropriated and fully appropriated areas
- > Both BWP and IMPs must be adopted and take effect by September 2019
- > 2nd increment Basin-wide Plan process began in 2016 with stakeholders

### THEY ARE SIMILAR BUT DIFFERENT

#### Basin-Wide Plan

- > All basin NRDs & NeDNR
- Overappropriated Area
- Goals & objectives
  - Focused on regional, cross-boundary issues and opportunities
  - Consistency and collaboration among basin NRDs
  - A broad framework

#### Integrated Management Plan

- 1 NRD & NeDNR
- Overappropriated and fully appropriated areas
- > Goals, objectives, & controls
  - Specific to one NRD
  - Tailored to local issues and opportunities
  - Specific targets and actions that each NRD will use to meet the goals of the Basin-Wide Plan as well as individual Integrated Management Plan goals

### INTEGRATED MANAGEMENT PLANNING - SUMMARY



- Surface water and groundwater management
- Proactive
- > Protects existing users

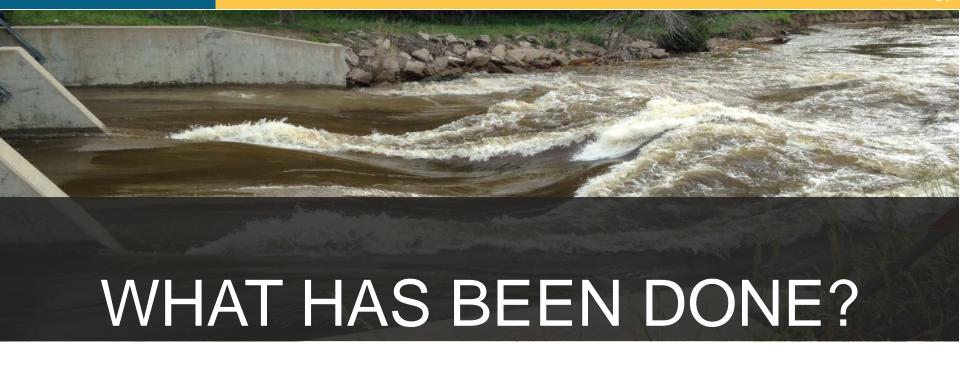


- > Adaptive management
- Jointly developed between NRD and NeDNR
- > Suited to local conditions

### STAKEHOLDER CHARGE | What are you willing to do?



Cost to maintain the projects that are currently in place § 46-715(2)(a) - The plan shall include clear goals and objectives with a purpose of sustaining a balance between water uses and water supplies so that the economic viability, social and environmental health, safety, and welfare of the basin can be achieved and maintained for both the near term and the long term.



**Current Plan** 

### UPPER PLATTE BASIN-WIDE PLAN

- ≥1st increment basin-wide plan
  - Current plan went into effect in September 2009
- ≥2<sup>nd</sup> increment basin-wide plan
  - Current process to incorporate stakeholder input into 2<sup>nd</sup> increment basinwide plan
  - Will present draft 2<sup>nd</sup> increment plan to stakeholders in September 2018
  - 2<sup>nd</sup> increment plan will go effect in September 2019

Goals	1: Incrementally achieve and sustain a fully appropriated condition	2: Work to maintain economic viability of the basin while implementing this plan	3: Prevent or mitigate human-induced reductions in the flow of a river or stream that would cause noncompliance with an interstate compact or decree or other formal state contract or agreement.
Objectives	Offset impacts of streamflow depletions to the extent those depletions are due to water use initiated after July 1, 1997	Understand the economic impacts of supply variability on water users	Prevent human-induced streamflow depletions that would cause noncompliance by Nebraska with the Nebraska New Depletions Plan (NDP) included within the Platte River Recovery Implementation Program (Program), for as long as the Program exists.
	Maintain first increment mitigation efforts	Assess short and long-term basin water supply and demand	
	Conduct a technical analysisto determine whether the controls are sufficient	Explore potential measures to mitigate impacts of basin supply variability on surface water and groundwater users	
	Use available funds and actively pursue new funding opportunities toimplement this Plan	Develop a basin drought contingency plan for management of supplies during times of shortage	
	Update and continue implementing IMPs in each Platte River Basin NRD		

	Goals	4: Partner with municipalities and industries to maximize conservation and water use efficiency	5: Work cooperatively to identify and investigate disputes between groundwater users and surface water appropriators and, if determined appropriate, implement management solutions to address such issues.	6: Keep the Upper Platte River Basin- Wide Plan current and keep stakeholders informed.
	Objectives	Continue to collect data on water use and existing conservation plans of municipalities and industries within the Basin	Identify disputes between groundwater users and surface water appropriators.	Meet at least annually to review progress toward achieving the goals and objectives of this Upper Platte River Basin-Wide Plan and those portions of individual NRD IMPs that implement this plan.
		Invite municipalities and industries to the annual meetings	Investigate and address issues between groundwater users and surface water appropriators, based on investigation results.	Gather and evaluate data and information to measure the effectiveness of controls, incentives, and other programs in the individual NRD IMPs used to implement this Upper Platte River Basin-Wide Plan.
		Establish baseline water use levels and reasonable water use levels for each municipal and industrial user by January 1, 2026.		Improve information sharing with interested stakeholders

E. Work appropriatively to identify and

4. Koon the Unner Diette Diver Desin

1. Dortner with municipalities and



TBNRD IMP

**TBNRD Projects** 

**Stream Depletions 101** 

**COHYST Data & Modeling** 

Lessons learned

### INTEGRATED MANAGEMENT PLAN

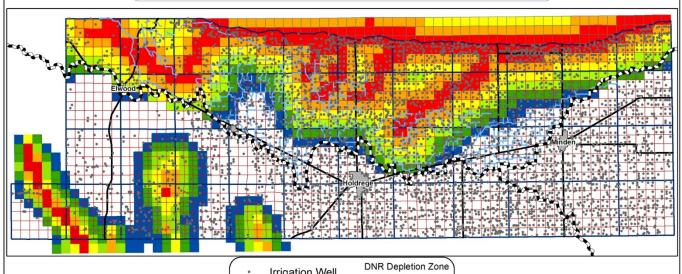
- ➤ Map of the Areas
  - Overappropriated
  - Fully appropriated
- >Incentives
- ➤ Water banking
- ➤ Monitoring
- >Studies

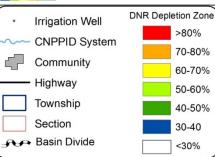
- > Controls
  - Moratorium/certified acres
  - Transfers
  - Municipal and industrial





### Tri-Basin Natural Resources District Stream Depletions







Nolan Little

## TBNRD regulatory actions to protect streamflows

- All groundwater-irrigated acres must be certified.
- Transfers of certified irrigated acres are regulated.
- Transfers of certified irrigated acres are pro-rated if the destination field has higher rate of stream depletion than originating field.
- Increases in water use for large commercial and industrial uses are also regulated and must be offset.
- TBNRD agrees to offset depletions to streamflows resulting from groundwater pumping as part of our IMPs.

### TBNRD Platte Basin IMP requirements

- TBNRD includes both overappropriated and fully appropriated portions of Platte basin.
- TBNRD IMP streamflow depletion reduction requirements to return to 1997 levels of depletions:
  - OA Basin (W of US Hwy. 183) 1775 a-f/Yr. by 2020
  - FA Basin (E of US Hwy. 183) <u>1760 a-f/Yr.</u> by 2020
  - Total offset requirement= <u>3535 a-f/Yr.</u> by 2020

# Tri-Basin depletion offset projects

### **CNPPID High Flow Diversions**

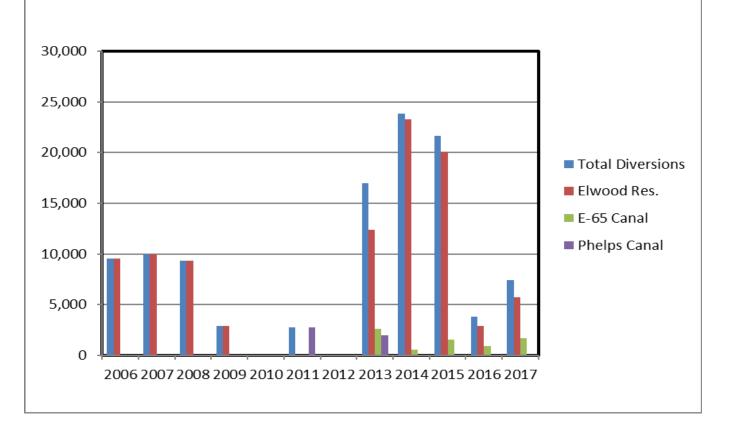
- TBNRD works with CNPPID to divert high Platte flows into canals, Elwood reservoir.
- Over 107,800 acre-feet diverted since first diversions in 2006.
- Over 80,800 creditable a-f at NRD cost of \$8-\$25 per a-f (DNR pays half cost).
- Diversions into Elwood Reservoir and E-65 Canal benefit both Platte and Republican Basins.

### **Elwood Reservoir**









### Cost of High Flow Diversions

- Tri-Basin needs to divert an average of 12,000 acre-feet of water per year to meet all IMP offset requirements
- CNPPID charges approximately \$42 per acre-foot to divert water
- 12,000\*42=\$504,000 per year
- So far, State of Nebraska has paid half the cost of diversions

### Streamflow augmentation vs. Regulation

- Augmentation can be accomplished directly or indirectly.
- Direct augmentation=pumping water into a stream or releasing water from a reservoir.
- Indirect augmentation=diverting water into canals and reservoirs and allowing it to seep into the ground.

### What are alternatives to augmentation?

- Pay farmers not to irrigate
  - Needed reductions can be achieved by acquiring easements
  - Easements can be acquired from willing sellers or by eminent domain (using condemnation enables targeting areas of greatest benefit)
  - NRD would need to retire irrigation on at least 50,000 acres in Platte basin and 10,000 acres in Rep. Basin
  - Cost=at least \$4000/ acre, \$24 million total

# North Dry Creek Streamflow Augmentation Project



#### Tri-Basin Natural Resources District North Dry Creek Streamflow Augmentation Project



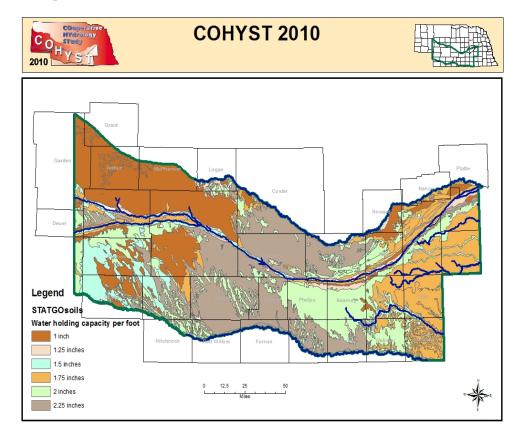
# North Dry Creek Streamflow Augmentation Project

- TBNRD developed first streamflow augmentation well project in Nebraska.
- Located on North Dry Creek (Platte Trib. Near Kearney).
- First well completed in 2011, second well in 2014.
- DNR paid 50% of cost.
- Anticipate \$11-12 per creditable a-f cost.

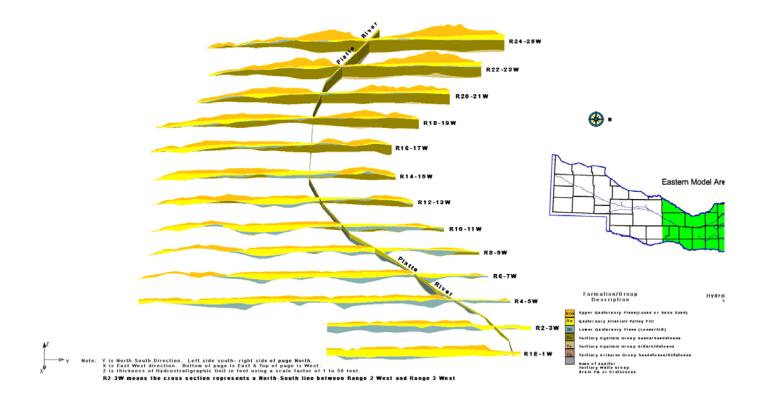


Overview

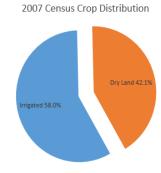
### Hydrogeologic Inputs - Soils

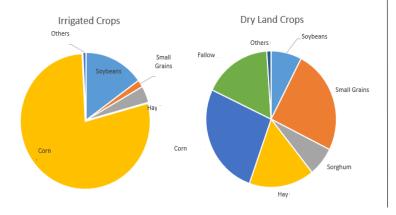


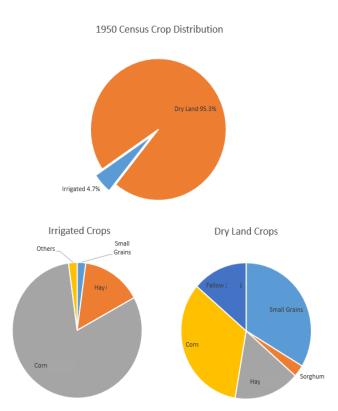
### Aquifer Variability - Lateral and Vertical



### Transient -

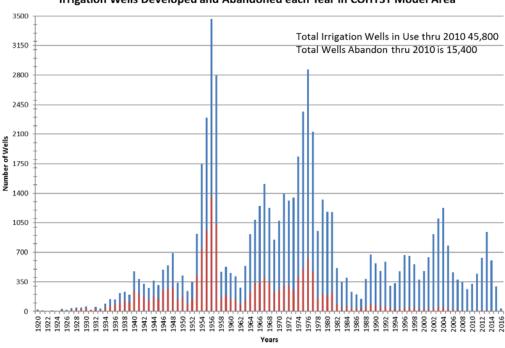






### Groundwater Irrigation Development

#### Irrigation Wells Developed and Abandoned each Year in COHYST Model Area



#### Active Irrigation Wells in COHYST Area thru June 2001

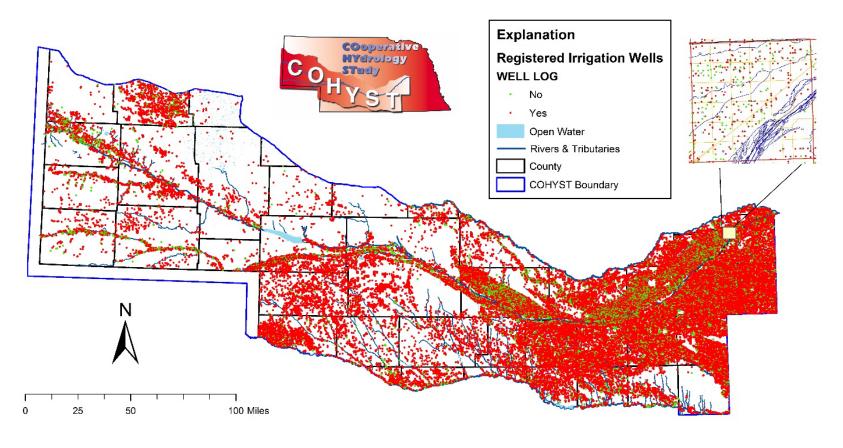


Figure 16. Registered Irrigation Wells with Lithologic Logs some of which were selected to develop Hydrostratigraphic Units

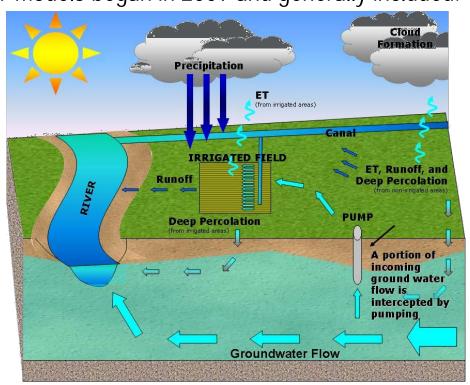
### Cohyst (1998-2009)

- To predict, evaluate, and ultimately manage water resources in the Platte Basin requires essentially two elements:
  - Water supplies and uses (water budget terms)
  - Aquifer response and aquifer/stream interaction (timing)
- This is where modeling comes in....
  - Approximation of real world conditions (with reasonable assumptions <u>and</u> limitations)
  - Tool that enhances understanding and can be used in evaluations

### Current modeling efforts

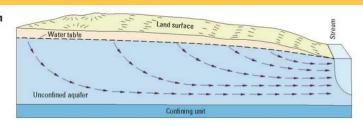
Enhancements to the original COHYST models began in 2009 and generally included:

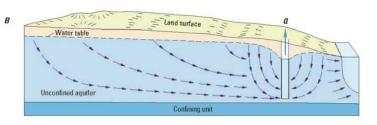
- Represent Water Budget
- Surface water component
- Transient conditions
- Ability to evaluate management alternatives
- Incorporate new data (meters, land use, etc.)

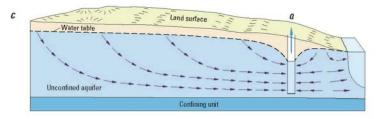


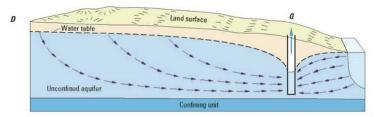
### STREAM DEPLETIONS 101

- A. Pre-development conditions
- B. Pumping from aquifer storage
- C. Interception of groundwater baseflow
- D. Interception of groundwater baseflow and induced infiltration







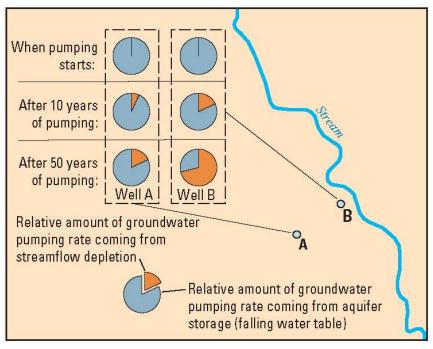


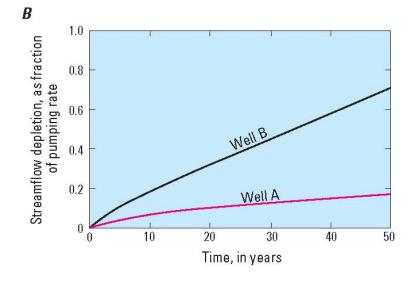
### STREAM DEPLETIONS 101

- ➤ Factors that affect timing, rates, and locations of streamflow depletion:
  - Geology and hydraulic properties of aquifer
  - Aquifer size/volume
  - Geometry of the surface water streams
  - Well location (vertical and horizontal distance from streams)
  - Pumping rates and operational characteristics

### STREAM DEPLETIONS 101

A





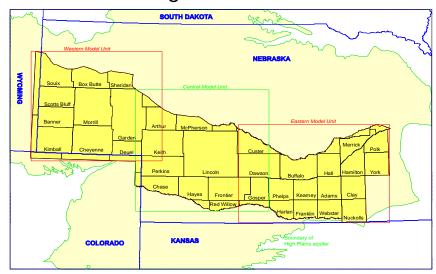
### STREAM DEPLETIONS SUMMARY

- > Variability in aquifer properties across basin
  - Degree of ground/surface water connection
  - Number/distribution/capacity of wells
  - Timing of well impacts on surface water/aquifer
- Physical characteristics are included and considered in water resources planning and management

# Current modeling efforts

Enhancements being completed and incorporated through two modeling efforts:

- WWUM ≈ Western Unit of original COHYST
- COHYST 2010 Central and Eastern Units of original COHYST



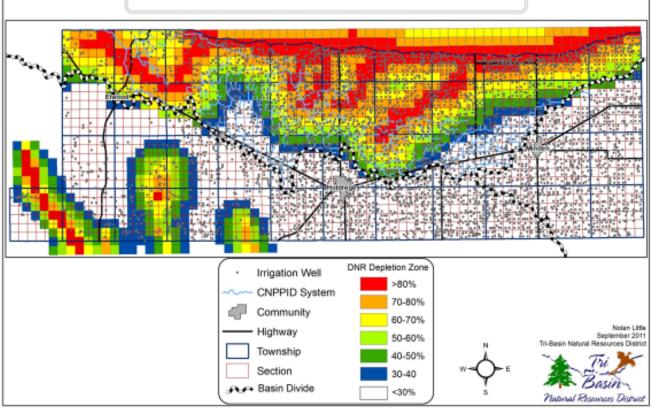
# Current modeling efforts

#### How are these models assisting in plan development? Examples include:

- 1. Evaluate changes in aquifer levels and streamflow over time, and the causes thereof.
- 2. Quantify impacts to streamflow from uses of ground water, including post-1997 uses.
- 3. Assess options for bringing system into full appropriation balance:
  - a) Evaluate effects of limiting pumping per acre.
  - b) Evaluate effects of changing crops.
  - c) Evaluate effects of improved application efficiencies.
  - d) Evaluate effects of reduced surface water diversions/deliveries.
  - e) Evaluate effects of replacing surface water uses with ground water and vice versa.
  - f) Evaluate operation of canals to recharge excess flows.

#### Tri-Basin Natural Resources District

Stream Depletions





From the First IMP

#### Lessons Learned-Basinwide

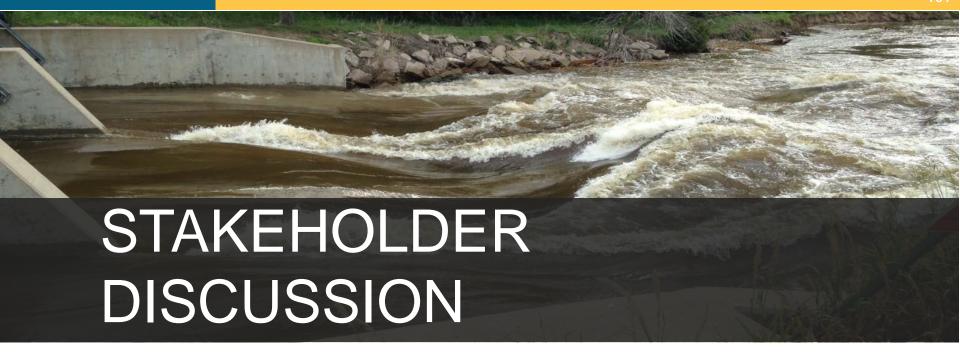
- ➤ Water is expensive and not always readily available
  - ➤ Sustainability of state and federal funding is questionable
- ► POAC PBC technical and financial management
- ➤ Modeling process and technology updates
  - ➤ Need for better communication
  - ➤ Need to improve timeliness of analyses
- > Education and outreach efforts need to improve

### Lessons Learned-Basinwide

- ➤ Challenge in identifying fully appropriated (FA) and overappropriated (OA) distinction and defining fully appropriated
- ➤ Challenge in finding a water use and supply balance defining possibility and sustainability
- ➤ Shortage of water is mostly a management problem

# Lessons Learned-Tri-Basin specific

- ▶Irrigated land retirement (temporary/permanent) not very cost effective in terms of \$/acre-foot of benefit
- ➤ North Dry Creek Augmentation Project most cost effective, but not very reliable, due to lower than anticipated stream flows
- Excess flow diversion/recharge projects cost effective, multiple benefits, not reliably available



# Question 1

• What motivated you to participate in this planning process?

# Question 2

As a water user, what are your worries about the future?

### Question 3

As a stakeholder, what other information do we need to provide in order for you to be successful?



# TBNRD – 2<sup>nd</sup> Increment IMP Timeline

Phase		2018												2019											
		J	F	М	Α	М	J	J	Α	S	0	N	D	J	F	М	Α	М	J	J	Α	S	0	N	D
1	Internal I Process Planning																								
2	Stakeholder Meetings																								
3	Draft IMP																								
4	Party Agreement																								
5	Initial Agreements Letters																								
6	Public Hearing																								
7	Final Agreement Letters																								
8	Orders																								
9	Effective Date																								


### MEETING DATES

➤ December 12, 2018

> February 13, 2019

Time: 1:00 p.m.

Location: TBNRD Office



Thank you