# Technical Programs Update

NARD Legislative Conference January 30, 2019 Jesse Bradley and Carrie Wiese

Good Life. Great Water.

DEPT. OF NATURAL RESOURCES

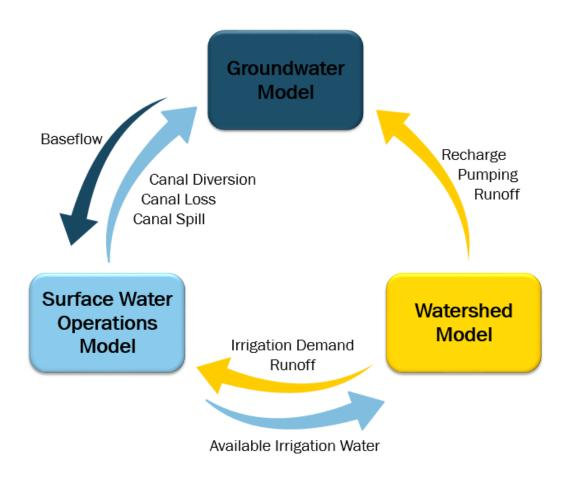
#### Overview

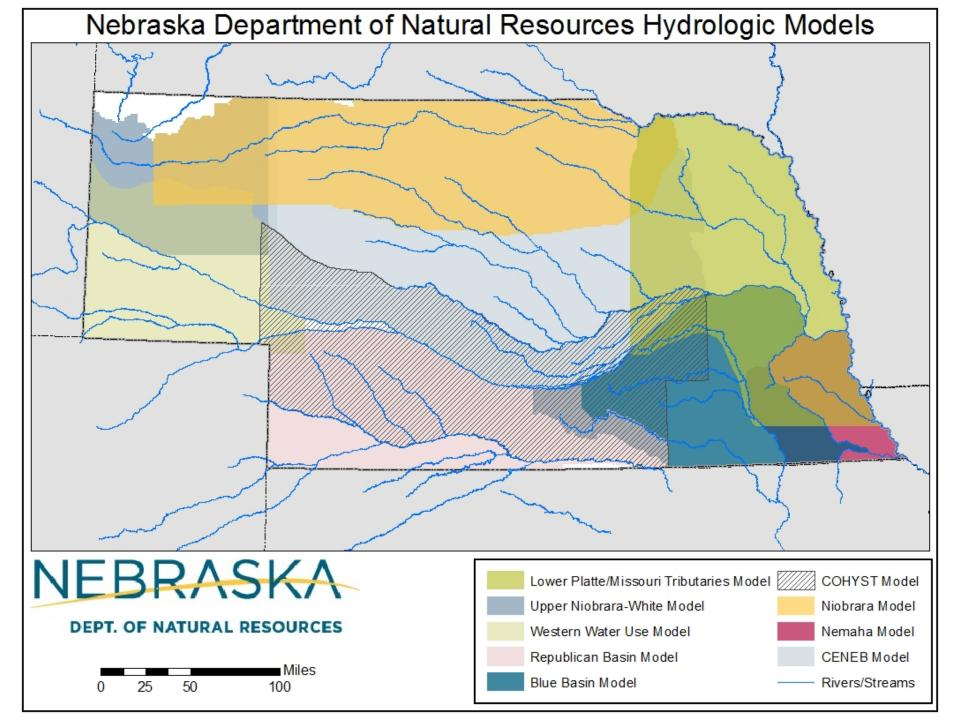
- Why does NeDNR use hydrologic models?
  - Existing models
- Models in development
- Other technical projects (SUSTAIN, CIR calculator, DSS)
- Questions

# Why does NeDNR develop hydrologic models?

- Models play important role in planning and management of Nebraska's water resources, to meet objectives of local integrated management plans, basin-wide plans, state legislation, and interstate water agreements/compacts
- To assist with water management across Nebraska by providing a better understanding of regional hydrogeology and water availability
  - Management areas (10/50, 28/40, etc.)
  - Transfers
  - New uses
- Evaluate water budgets pumping and recharge
- Each model developed in collaboration with NRDs and works to incorporate best available data

# Integrated Hydrologic Models





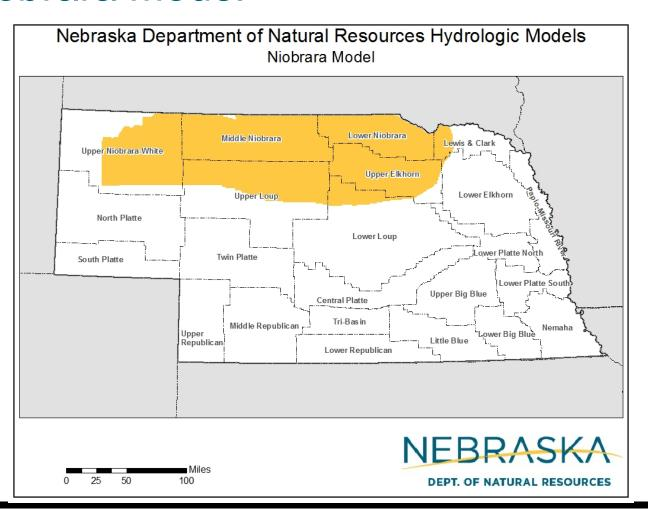


Good Life. Great Water.

**DEPT. OF NATURAL RESOURCES** 

# Models in Development Carrie Wiese

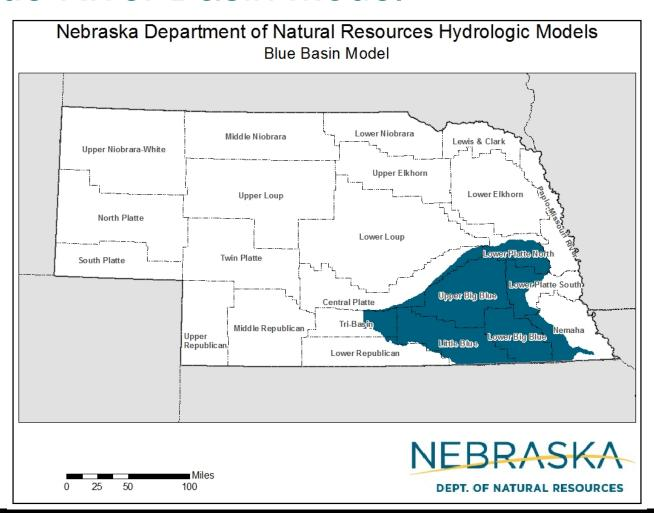
#### Niobrara Model



#### Niobrara Model

- NeDNR initiated development with Olsson Associates (now Olsson) in 2018
- Disagreement between UNW and CENEB models in areas of overlap (models were built to do different things)
- New model will provide unified modeling approach to Niobrara basin downstream of Box Butte Reservoir
- Olsson is testing model output dependent on inclusion of stream reaches, NeDNR has developed land use dataset

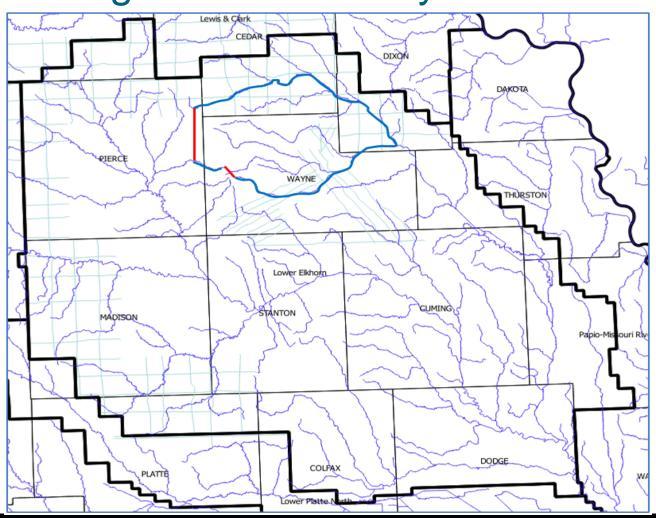
#### Blue River Basin Model



#### Blue River Basin Model

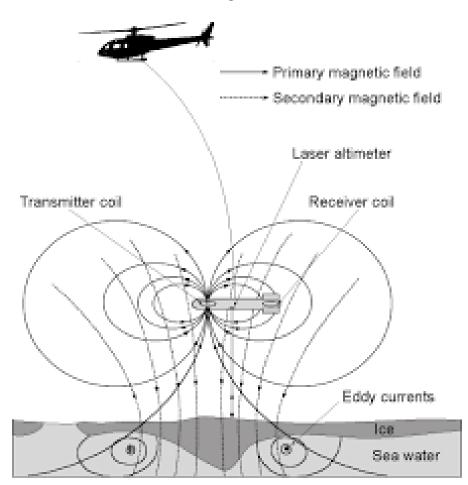
- NeDNR worked with HDR to develop a model finalized and calibrated in 2013 – to evaluate appropriation status of the basin and impacts of groundwater well pumping on stream baseflow
- NRDs also developed groundwater models to answer more localized questions, like well-to-well interference and water quality concerns
- UBBNRD, LBBNRD, LBNRD, TBNRD and NeDNR partnered beginning in 2018 to develop subregional model to better satisfy both regional and more localized needs
- Development of the sub-regional model expected to be ongoing for the next few years

# Lower Elkhorn NRD (LENRD) Sub-regional Pilot Study

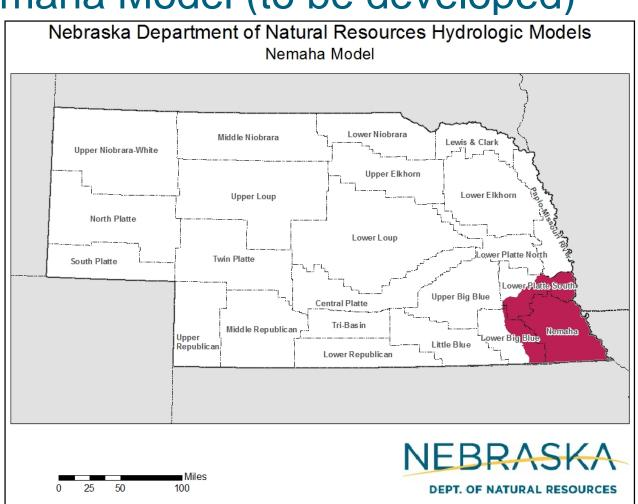


# LENRD Sub-regional Pilot Study

- NeDNR is partnering with LENRD and JEO on development of a sub-regional pilot study/model
- Incorporating AEM data



### Nemaha Model (to be developed)

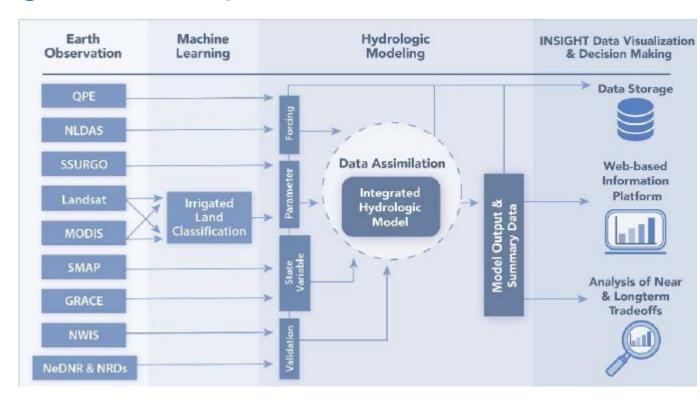




# Other Technical Projects Jesse Bradley

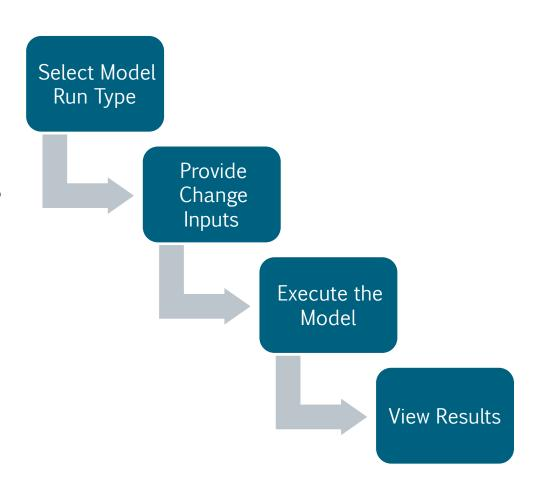
### **Data Integration Projects**

- Leverage available earth observation data
- NRD/NeDNR data
- Improve efficient in data formatting and data processing
- Output to visualization platforms



#### SUSTAIN

- Improve access to watershed model results (land use, pumping, recharge)
- GUI for model analysis (recharge and pumping changes)
- View results at the county, NRD, or user defined level



#### SUSTAIN

#### SUSTAIN is:

- a software program developed by NeDNR to allow access to watershed model data and groundwater models
- intended to increase transparency and water manager's evaluation of options

# SUSTAIN allows NRDs and water managers to:

- access regional data used in watershed and groundwater models
- make maps and graphs displaying model input and output data
- evaluate management scenarios
- run regional groundwater model
- process scenario results

#### SUSTAIN

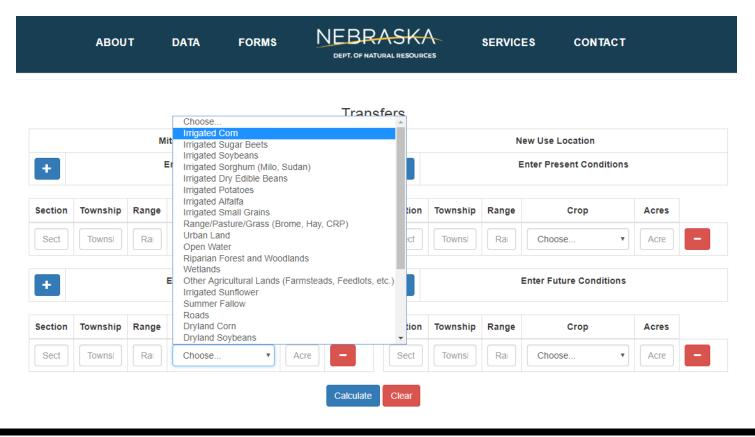
- Models planned to be included in SUSTAIN in the near future:
  - UNW
  - LPMT
  - CENEB
- Continuing work:
  - New release February/March (when LPMT is fully implemented)
  - Incorporating CENEB this spring
  - Offer training spring/summer (local, at request)

- NRD accounts will be able to access online
- Uses available model data (COHYST/LPMT soon!)
  - Pumping
  - Recharge
  - SDF (stream depletion factor)
- Assess new uses and transferred uses with simple inputs of location and crop type
- Store information and generate reports for IMPs and Basin Planning (future release)
- Goal to develop additional connections to groundwater model updates and INSIGHT updates.

Structured for individual NRD accounts with log-in



Determine current use and transferred use location/crop type



- Present conditions and future conditions
- Results (CIR, Recharge, GW withdrawal, Stream Depletion %, and Estimated depletions)

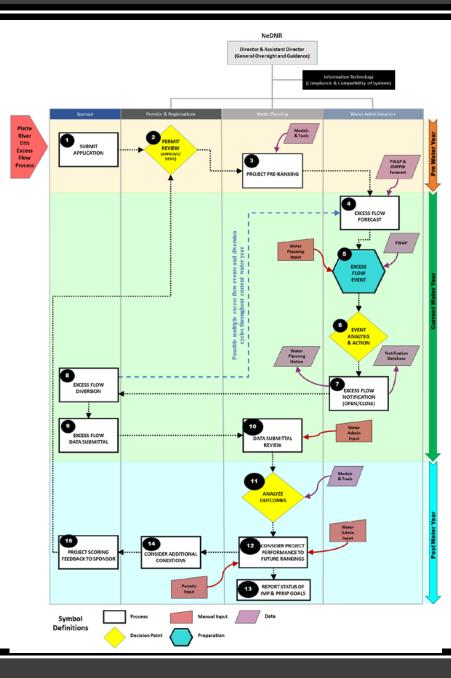
	ABOUT		DATA	FORMS	NEBRA dept. of natural		O	RVICES CONT	ACT
Results									
Section	Township	Range	Crop	Acres	CIR (in)	Recharge (in)	GW withdrawal (af)	Stream depletion (%)	Estimated net depletion (af)
						Present Con	ditions		
10	10	10	Irrigated Corn	100	14.66	5.52	76.17	8	6.09
Total 100							76.17		6.09
						Future Con	ditions		
10	10	9	Irrigated Corn	100	16.12	4.67	95.42	7	6.68
Total 100							95.42		6.68
	Net Im	pact to S	tream (Acre-F	eet)					0.59

Print Results

#### Platte River DSS

#### **Initial Phases**

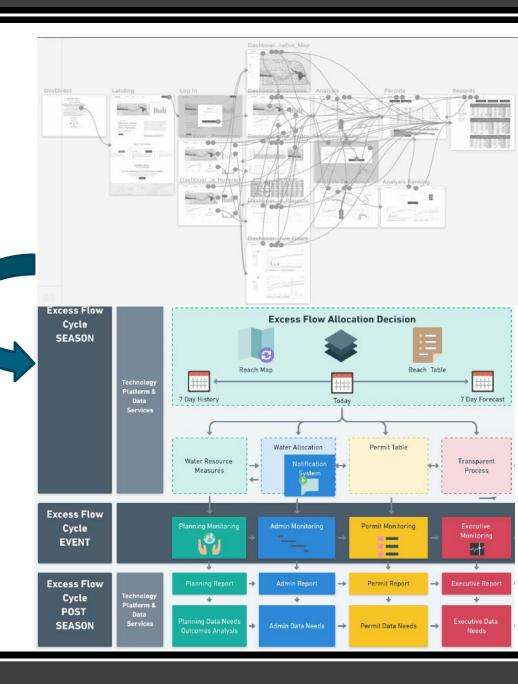
- Ensure "excess flows" are being most effectively used for IMP/PRRIP purposes
- Support timely administration of excess flow permits
- Connect water administration activities in the Upper Platte and Lower Platte
- Create transparent guidelines for excess flow rankings
- Improving tracking and reporting of benefits achieved through excess flow diversions



# Platte River DSS

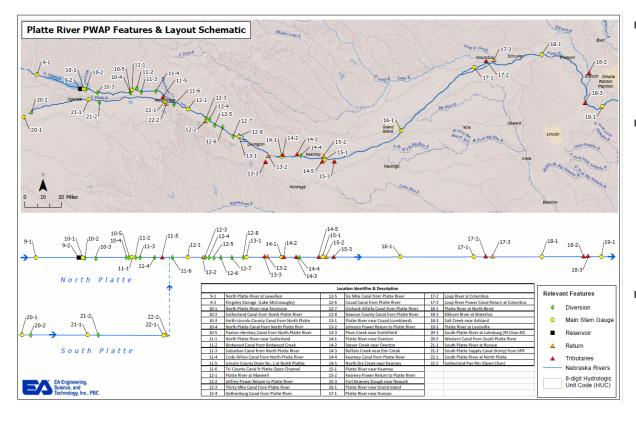
**Initial Phases** 

- Efficiently connect multiple data sources and platforms through one platform
- Leverage existing data and models (no new models are being developed)
- Put tools and data into the center of decision making



#### Platte River DSS

#### **Initial Phases**



- Goal is for initial phases to role out in late 2019
- Future phases will add additional features (reports, post-audit evaluations, model updates, etc.)
- Establish information and data management platform that can be expanded to other basins in the future

# Summary

- NeDNR continues to invest significant resources in foundational tools to support IMP development and implementation
- NRDs and other stakeholders are important partners to these efforts
- Feedback from use of these tools is encouraged and helps guide future efforts
- NeDNR is happy to support workshops, presentations, one-on-ones to make these tools more accessible

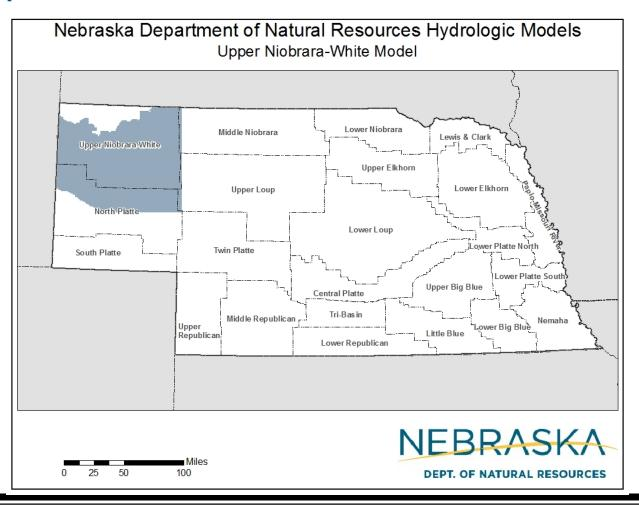
# NEBRASKA

Good Life. Great Water.

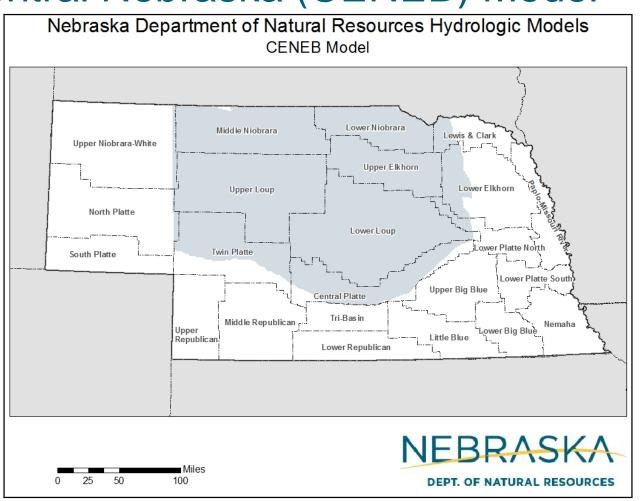
#### DEPT. OF NATURAL RESOURCES

301 Centennial Mall South, 4<sup>th</sup> Floor PO Box 94676 Lincoln, NE 68509-4676 402-471-2363

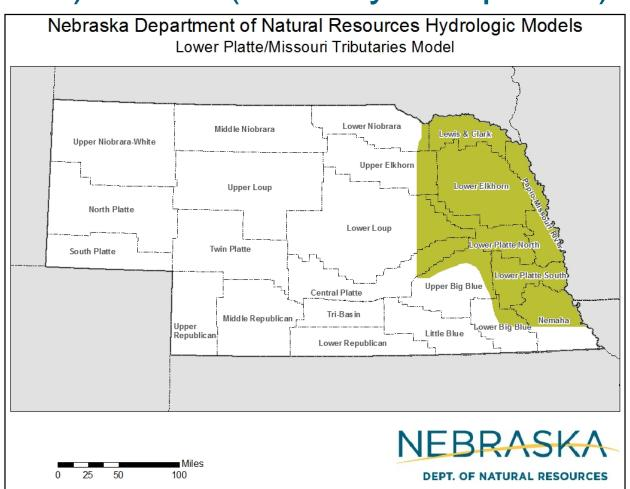
## **Upper Niobrara-White Model**



# Central Nebraska (CENEB) Model

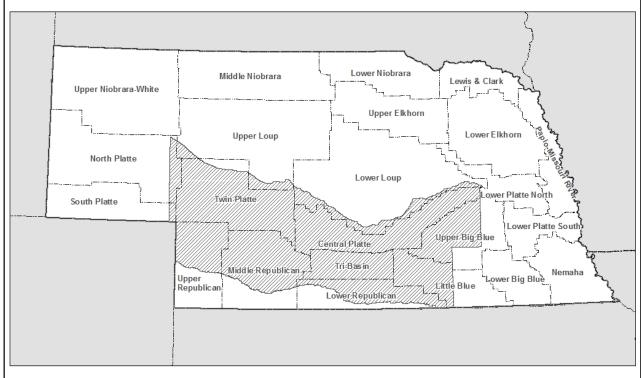



# Lower Platte-Missouri Tributaries (LPMT) Model (recently completed)



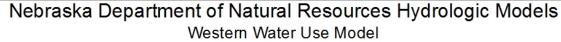
Cooperative Hydrology Study (COHYST) Model

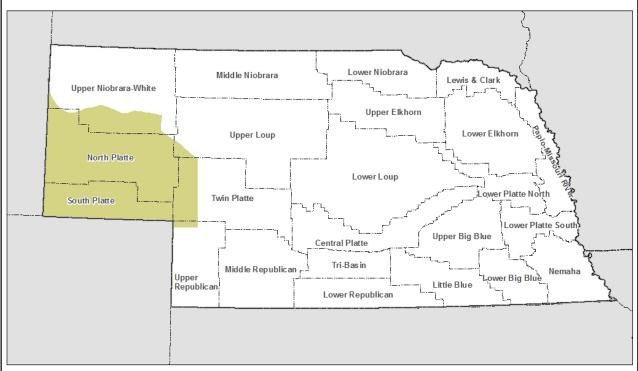






### Western Water Use Model (WWUM)







# Republican River Compact Administration (RRCA) Model

