Update on NeDNR Modeling and Technical Activities

NEBRASKA

Good Life. Great Water.

DEPT. OF NATURAL RESOURCES

Jesse Bradley, Assistant Director

Mahesh Pun, Integrated Management Analyst

Outline

Review current available tools, data, information

Groundwater models

INSIGHT and interactive maps

Website, NeRain, Streamgaging

Overview of planned activities

Data exchange platforms

Groundwater models and model update efficiency

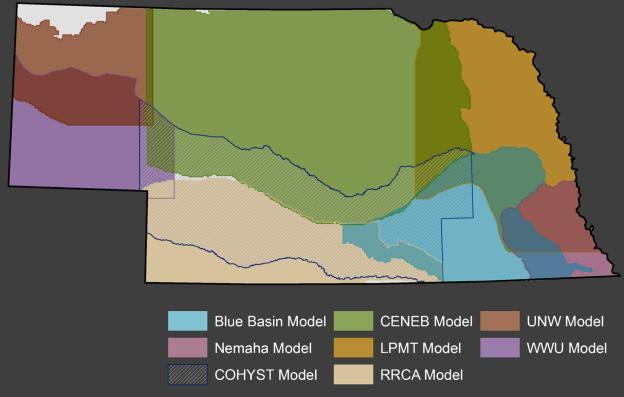
IMP related analyses

Decision support tools

Education and outreach tools

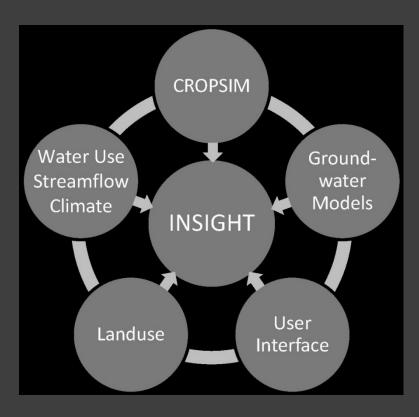
Future tools – Model Application Tool

Groundwater Models



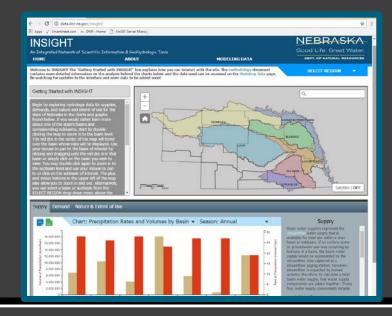
Goal is to have statewide groundwater modeling tools

INSIGHT

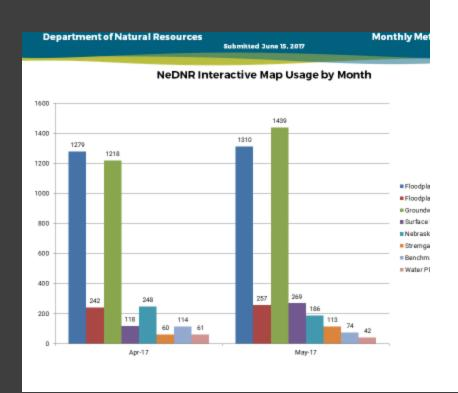


Continued enhancements


- Data exports
- Expansion of area covered
- Improved documentation and explanation of variables
- Interface updates



Interactive Maps



Maps

















NOTE: If you need access to any of the older interactive maps, send an email using the feedback link.

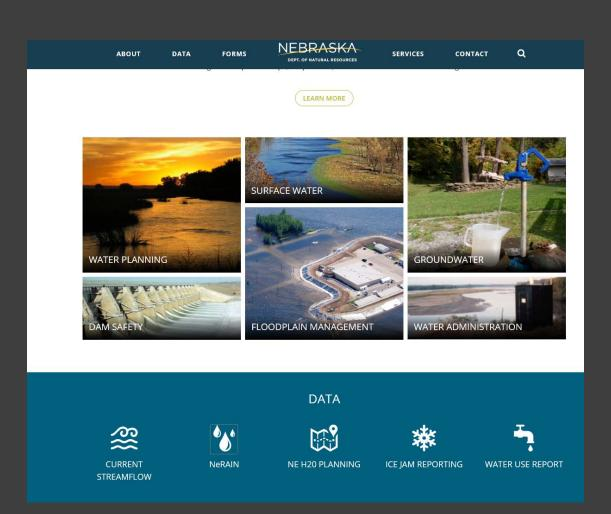
Website

New form and organization

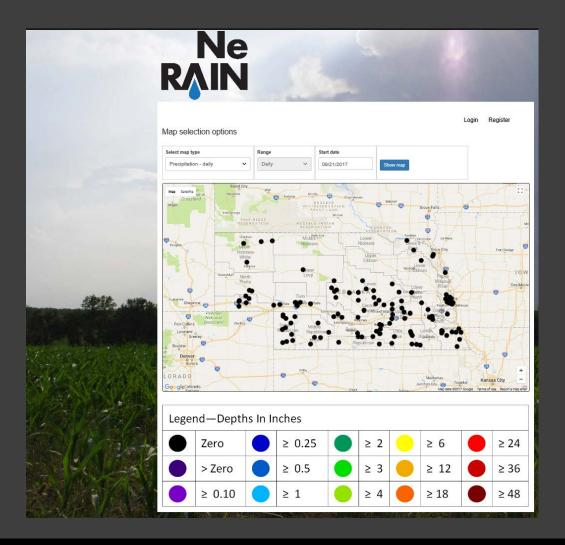
Approved IMPs

Publications and Data

Basin-wide planning efforts



NeRain



Needed to update programming language, for current servers and operating system

Updated look

New logo, working to be tablet and mobile-friendly

Zooming maps—using a Google map base

Database changes: "Many to many" relationship between accounts and gauges

Yet to come during next month: tying volunteer gauges to *normal* rainfall, new graphs

Stream Gage Data

NEBRASKA **DEPT. OF NATURAL RESOURCES** Nebraska Interactive Streamgage Map Streamgaging The Department of Natural Resources is authorized to measure and monitor the water flowing in Nebraska's streams, rivers, and canals. For this purpose, the Department has established a Streamgaging Program. Through this program, the Department operates and maintains a streamgaging network comprised of more than 250 gaging sites. The network includes continuous stream and reservoir gages, partial year gages, canal gages, canal return flow gages, and miscellaneous spot measurements. The core network consists of approximately 110 continuous streamgages and 120 canal *Unless otherwise marked, all data is provisional and subject to revision A – NeDNR Stream
 — USGS/Other Stream
 ▲ – NeDNR Canal ▲ – USGS/Other Canals NeDNR Reservoir Other Reservoir These webpages work best with Google Chrome. To install, please click on the browser name to download the most recent version. If headers, graphs, and other page elements do not

Interactive map

NeDNR and other gages available

Real-time data

Daily data

Hydrographic reports

Rating curves

These webpages work best with Google Chrome. To install, please click on the browser name to download the most recent version. If headers, graphs, and other page elements do not appear to display properly, we suggest deleting the browser history. If you have questions please contact the Department at (402) 471-2363.

© 2017 - Nebraska Department of Natural Resources

Version: 1.3 8/18/2017

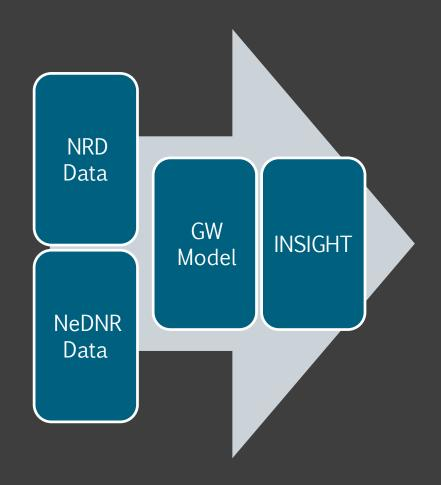
Future Efforts: Data Exchange Platforms

Focus is on ensure best available data supports models and INSIGHT

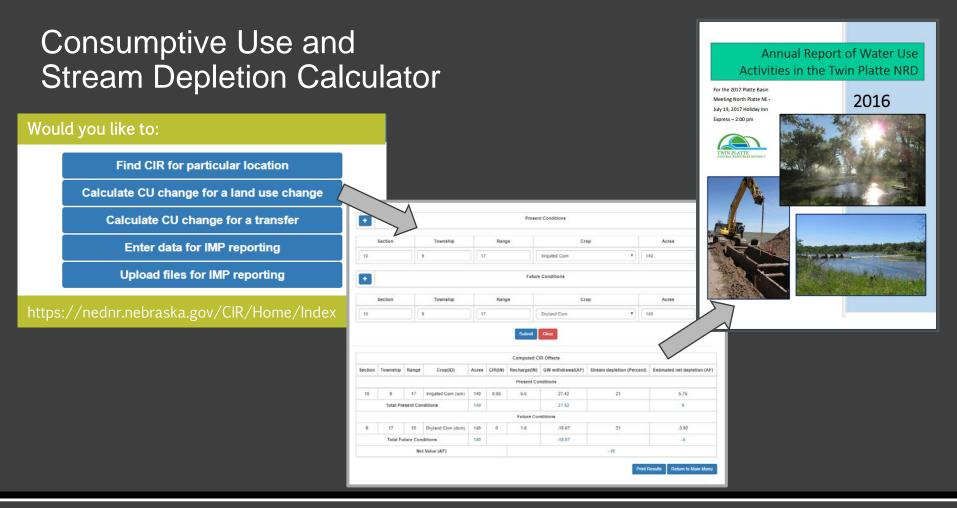
Ease IMP reporting efforts

Reduce data translation errors

USGS Water Smart Grant



Future Efforts: Data Exchange Platforms



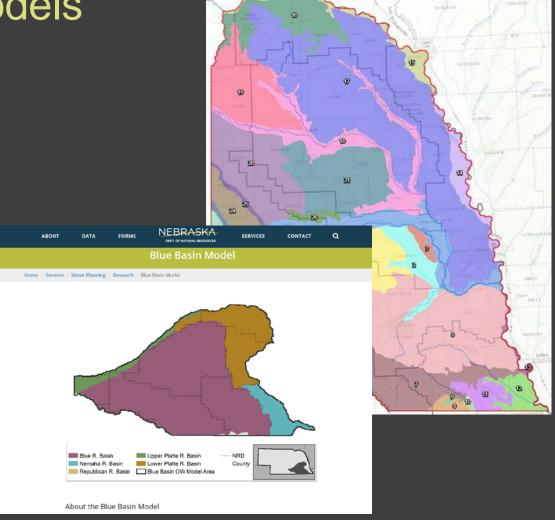
Future Efforts: Completion of

Groundwater Models

Finalize Lower Platte Missouri Tribs Model

Complete Nemaha Model

Collaborate with Blue basin NRDs in developing a new Blue Basin Model



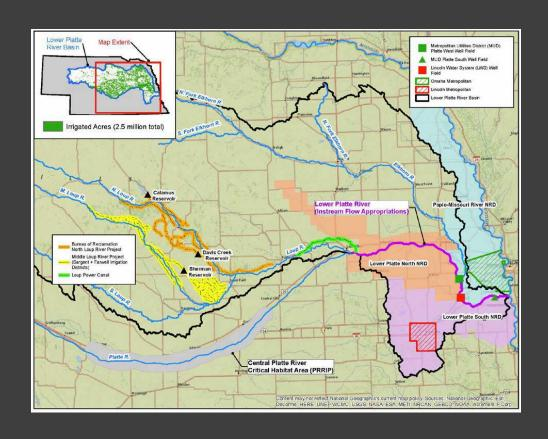
Future Efforts: IMP Related Analyses

Upper Platte "robust review" efforts toward addressing post-1997 depletions

Conjunctive management analyses

Lower Platte Drought Contingency Plan analyses

Republican River conjunctive management study (NBID system)



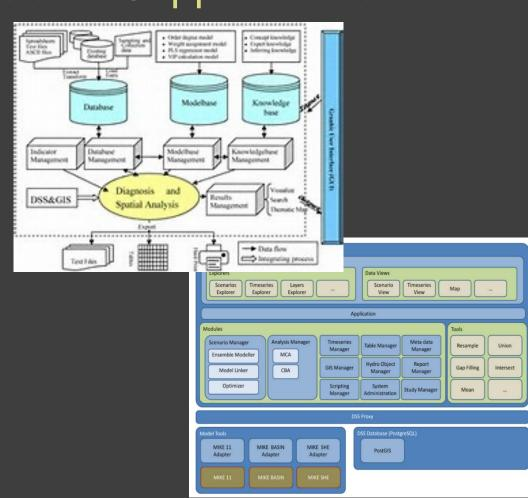
Future Efforts: Decision Support Tools

Evaluate effects associated with NeDNR permitting (excess flows, transfers, etc.)

Connect existing models and data in the Platte Basin

Goal to identify most optimal outcomes

Currently finalizing work plan and scope



Future Efforts: Education and Outreach

Tools to describe groundwater depletions

Tools to create greater transparency on surface water data

INSIGHT overview

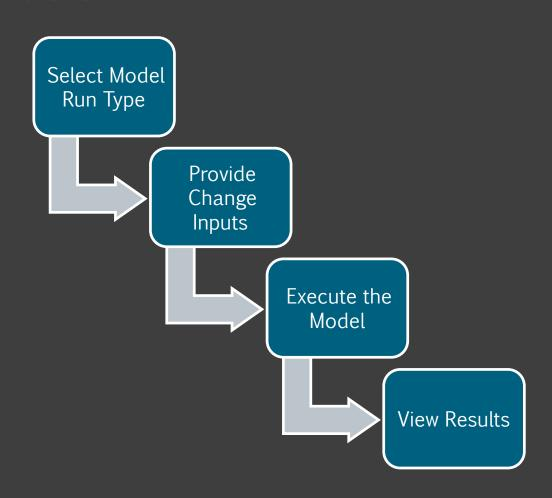


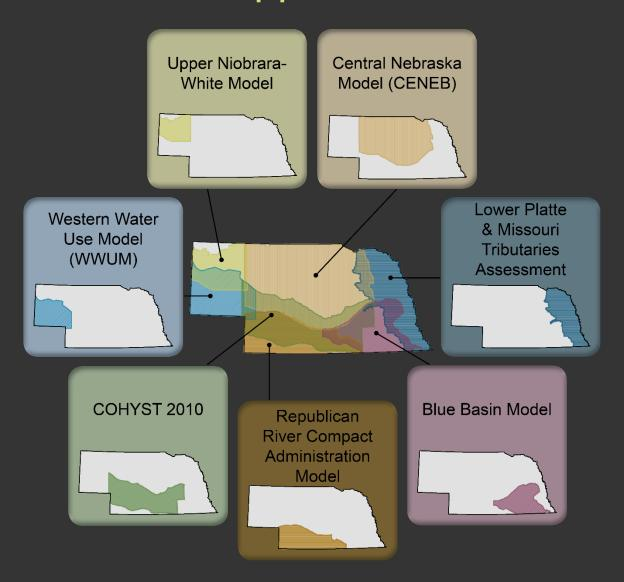
Future Efforts: Tools to Utilize Existing Groundwater Models

GUI for model analysis (land use change, recharge, pumping)

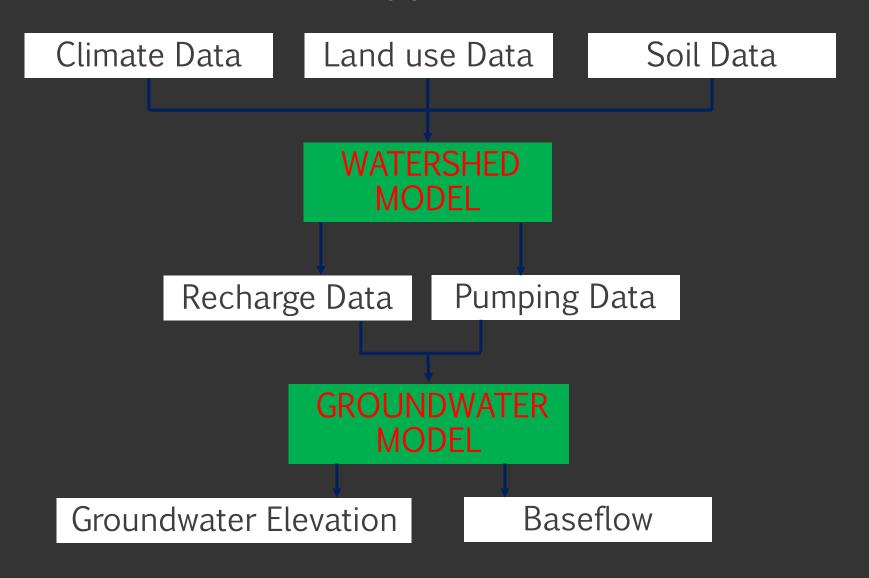
Improve access to watershed model results

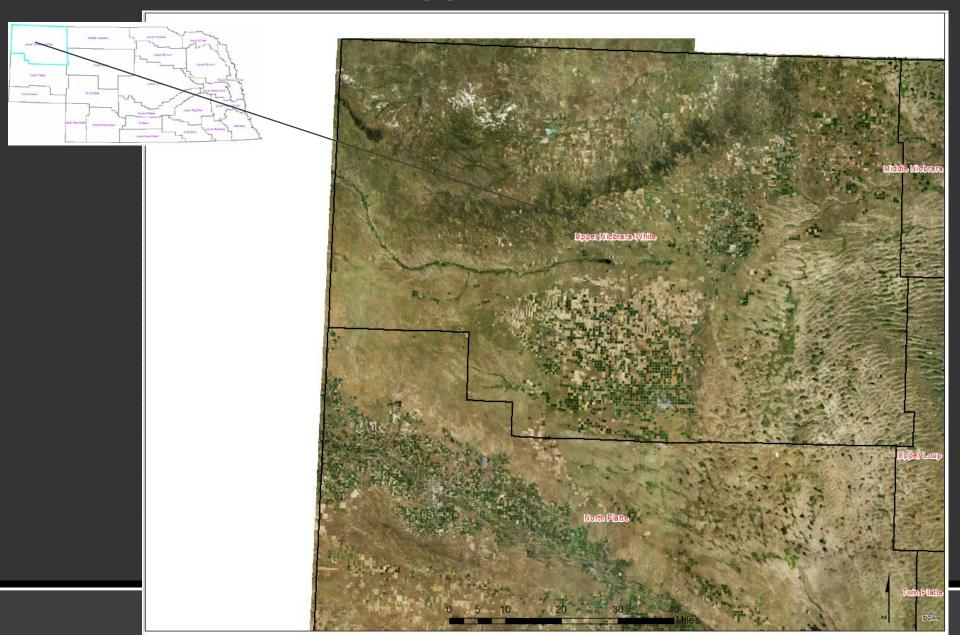
View results at the county, NRD, or watershed level

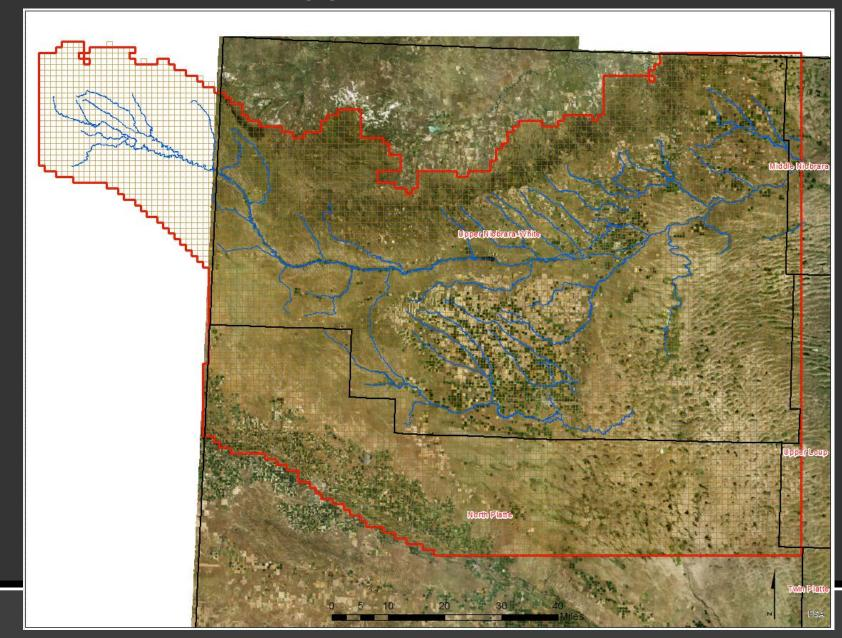


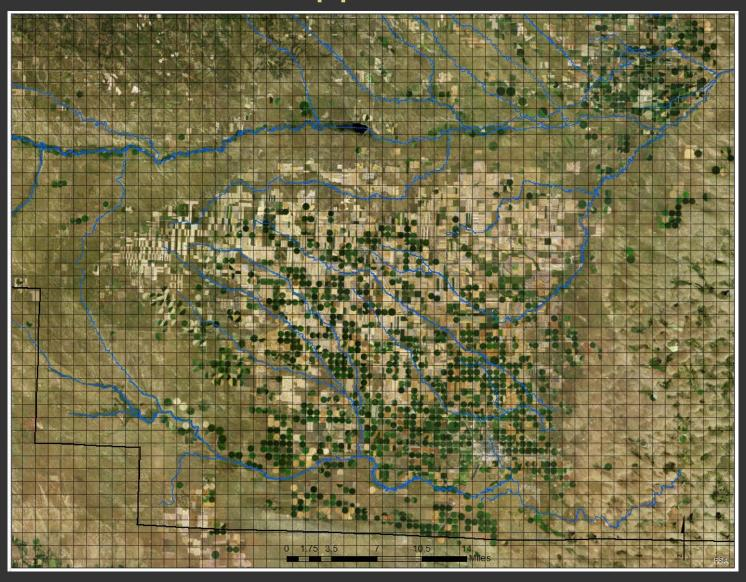


- Hydrologic models have been constructed and calibrated
- Examples of current model uses:
 - Hydrologically Connected Area Analysis
 - Fully Appropriated Basin Analysis
 - Water Supply and Demand Calculation
- Existing models can be a helpful tool to NRDs
 - Land use, and Irrigation type change analysis
 - Canal recharge analysis
 - Drought scenario analysis
- Need for tools supporting model analysis in a robust manner
- The Department's effort Model Application Tool

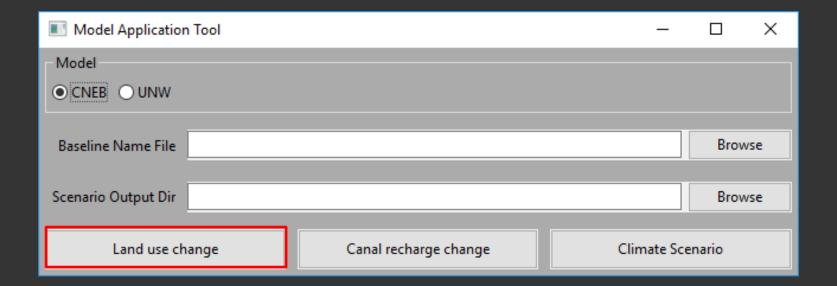








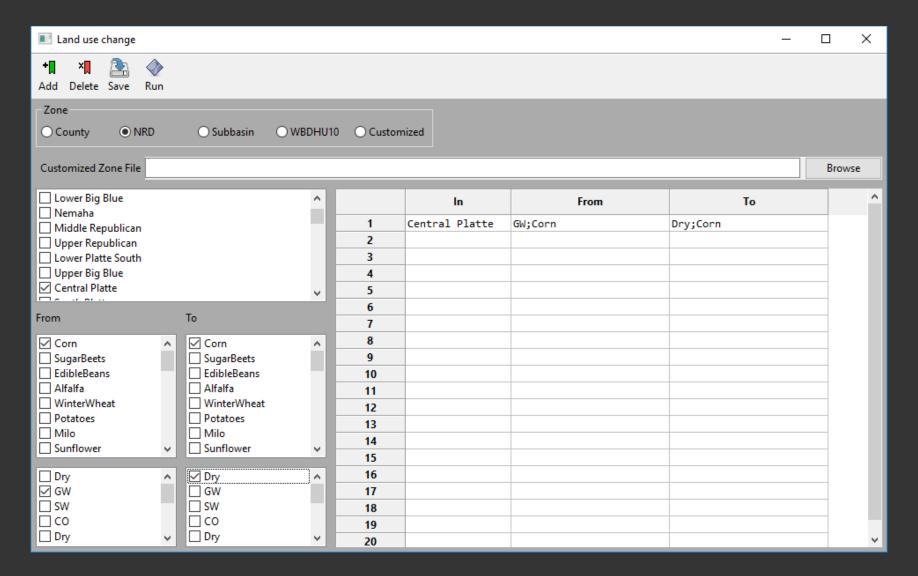


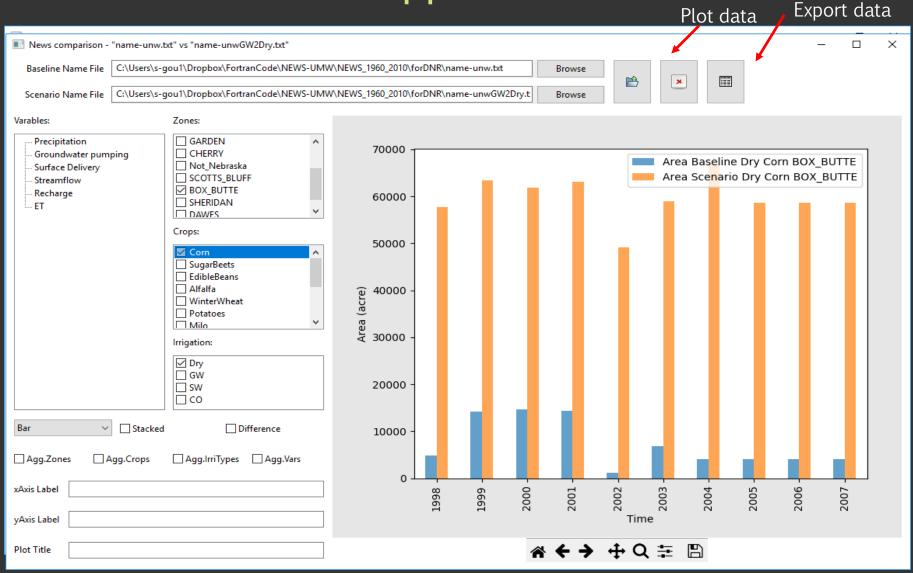


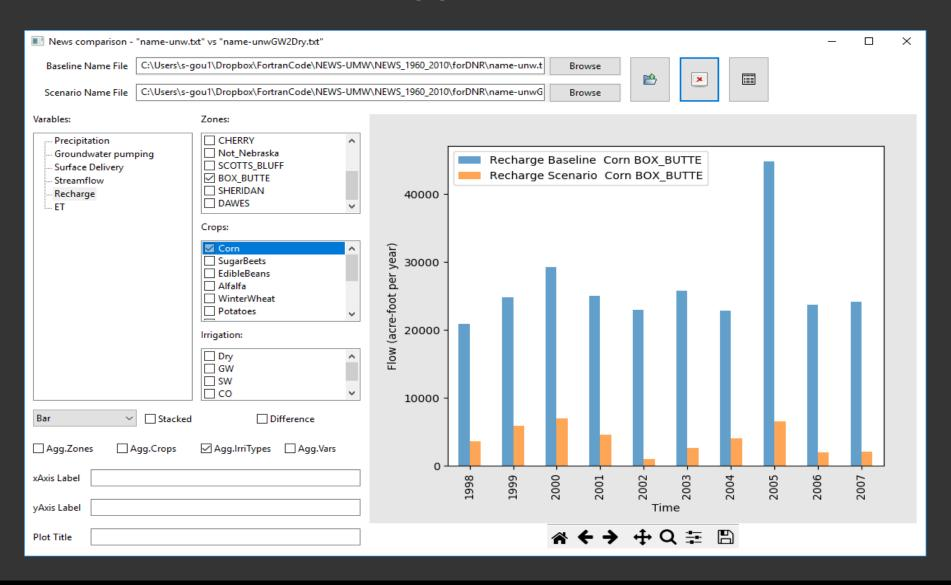


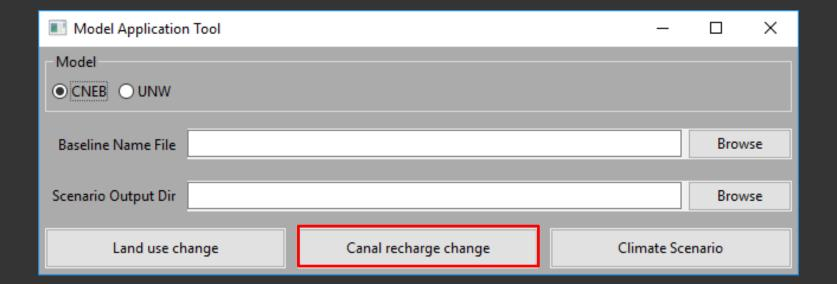




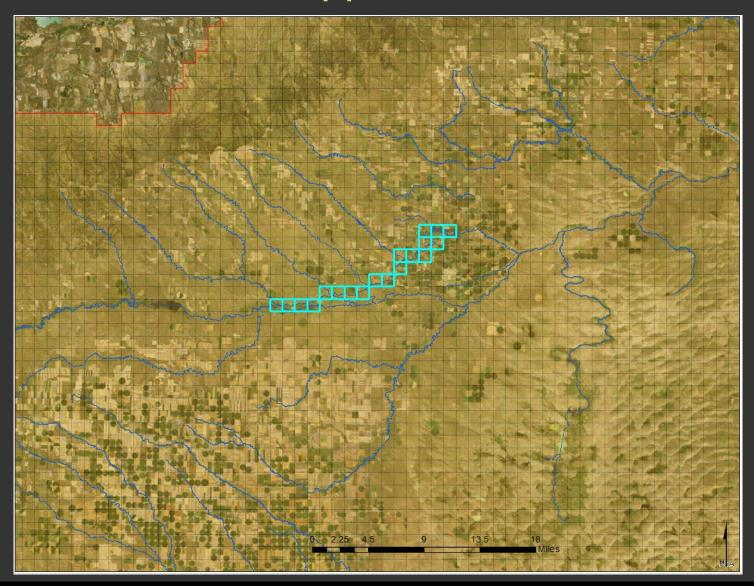


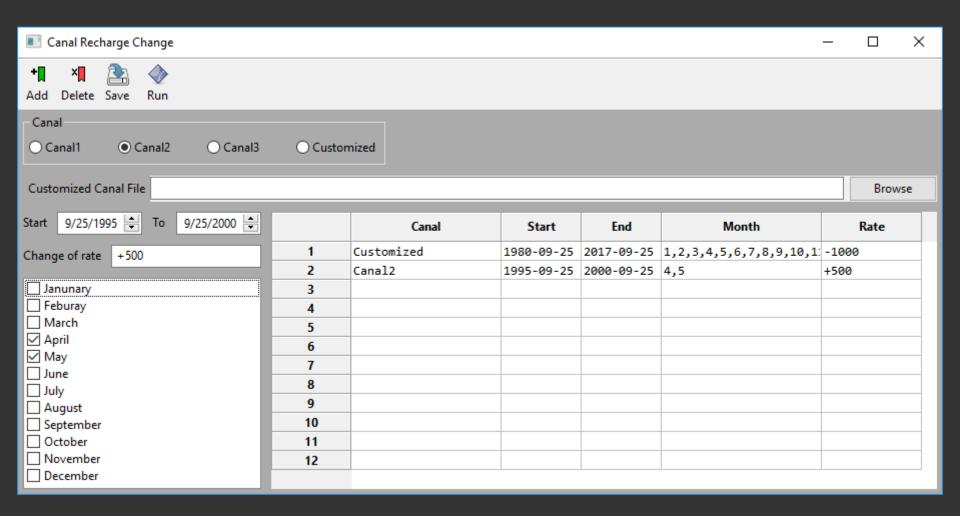


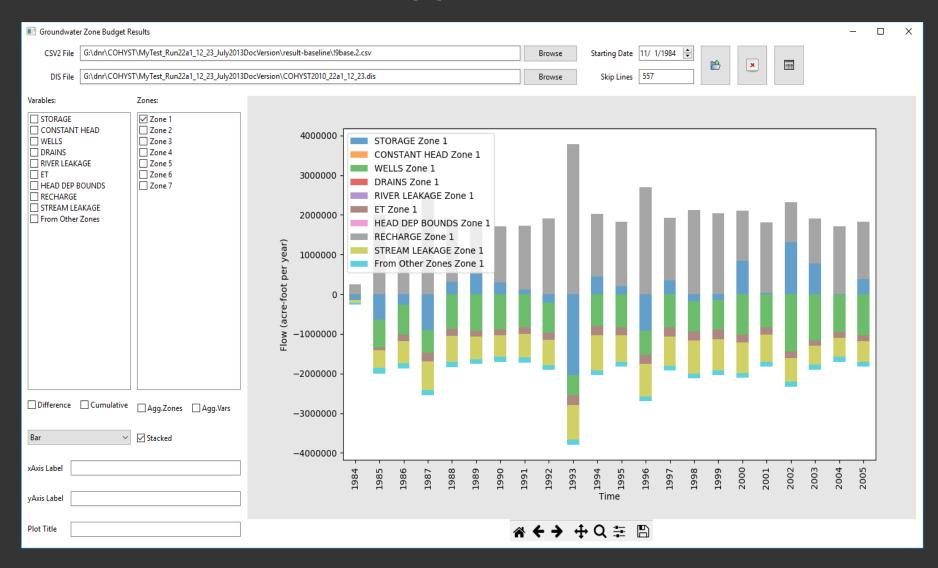


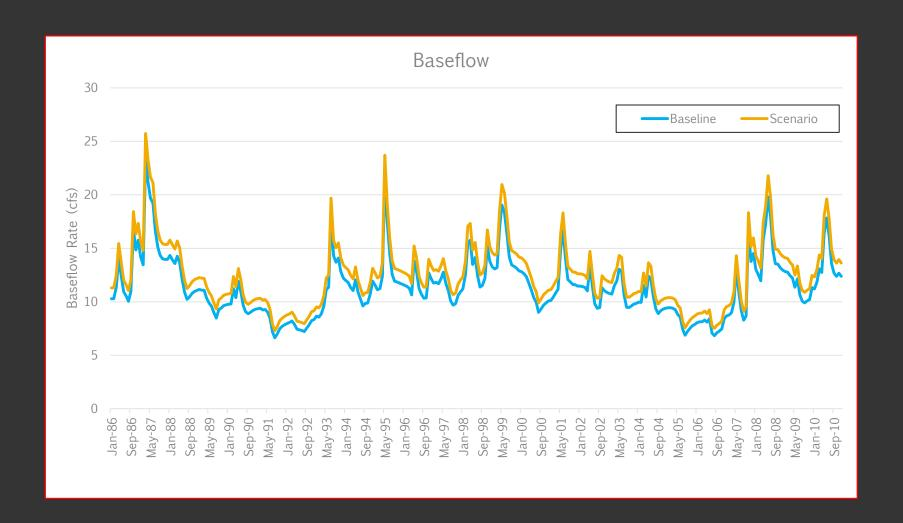


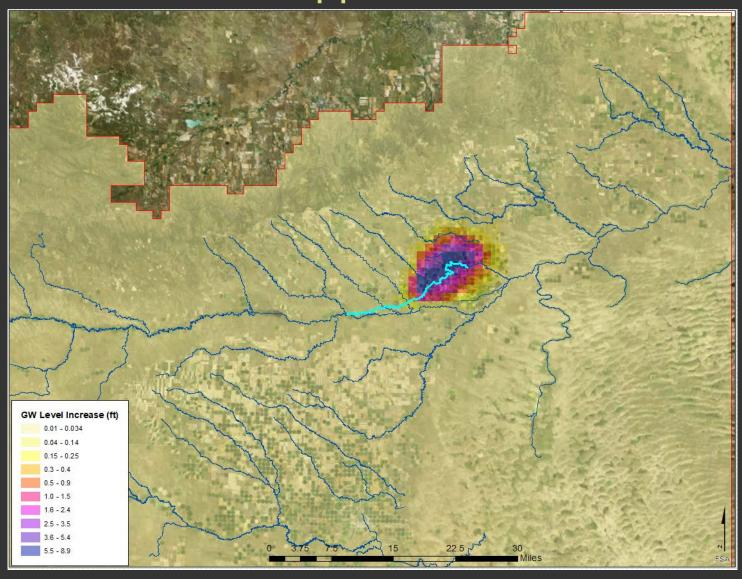


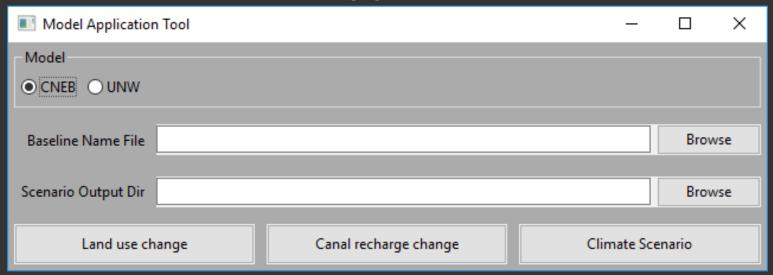












- Model Application Tool developed as per need of the Department and NRDs
- Model Application Tool will be shared to NRDs for their use
- Tool can be customized based on NRD's needs
- Please let us know any suggestions we could incorporate in Model Application Tool

NEBRASKA

Good Life. Great Water.

DEPT. OF NATURAL RESOURCES

301 Centennial Mall South, 4th Floor PO Box 94676 Lincoln, NE 68509-4676 402-471-2363