

Meeting 4

February 27, 2019



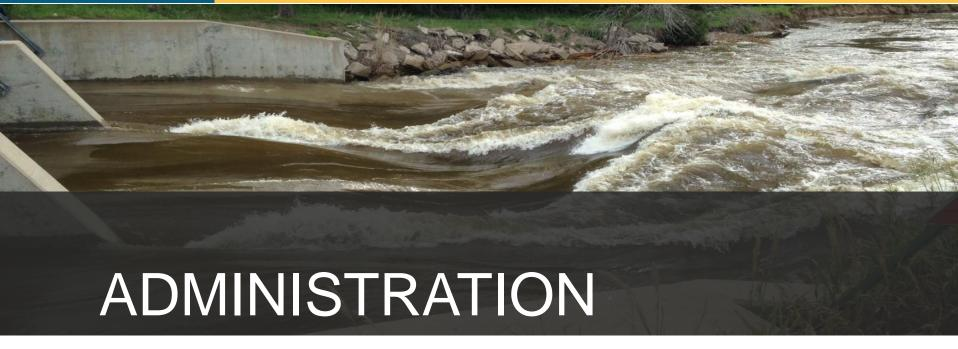


TODAY'S AGENDA

- 1. Welcome
- 2. Administration
 - a. November Meeting Recap
- 3. Review of Draft Integrated Management Plan (IMP)
- Public Comment

WELCOME

- Open Meeting Notice
- Safety & Logistics



November Meeting Recap





November Meeting Recap

- Adjacent States Issue
- Overview of Basin-Wide Plan
 - Total Depletions
- 2nd Increment Discussion
 - Municipal and Industrial
 - Drought Mitigation Plan



- EFFECTIVE DATE
- AUTHORITY
- 3. BACKGROUND
- 4. MAPS AND MANAGEMENT AREA BOUNDARIES

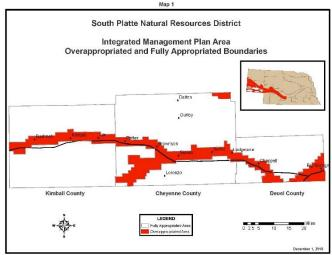


Figure 1

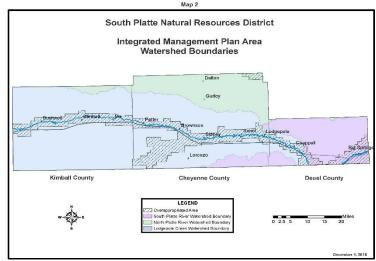


Figure 2

VISION STATEMENT

The overarching vision of this IMP, is to work together for the greater good of all citizens of the District to cooperatively develop and implement a local Integrated Surface Water/Ground Water Plan that has an acceptable degree of certainty of 1) maintaining a sufficient water supply for use by present and future generations, 2) maintaining, enhancing and protecting the region's agricultural economy and the viability of its cities and villages and 3) promoting the growth of economic activities while seeking to avoid adverse impacts on the environment.

- 6. FUNDING
- SCIENCE AND METHODS.
 - 7.1 Best Available Science, Methods, Data, and Tools to be Used in the First Increment
 - 7.2 Best Available Science, Methods, Data, and Tools to be Used in the Ongoing Increments
 - 7.3 Information Considered in Developing this IMP

8. FIRST INCREMENT ACCOMPLISHMENTS

- 8.1 Studies Conducted and Information Obtained in First Increment
- 8.2 Summary of Management Actions Taken in the First Increment
- 8.3 Assessment of First Increment (Robust Review)

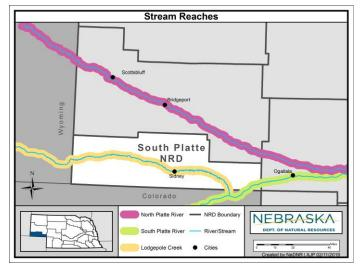
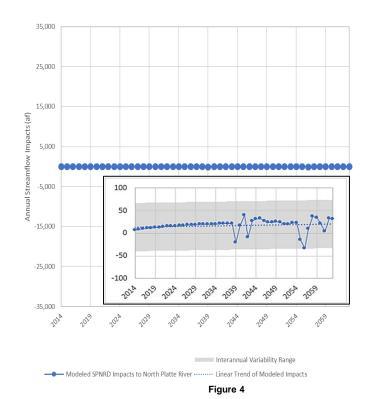


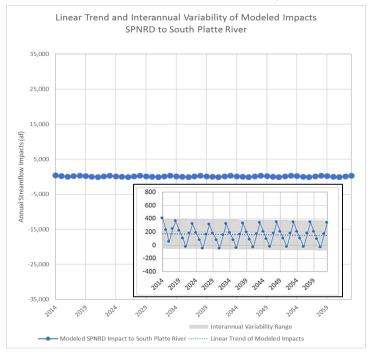
Figure 3

Linear Trend and Interannual Variability of Modeled Impacts
SPNRD to North Platte River



8. FIRST INCREMENT ACCOMPLISHMENTS

8.3 Assessment of First Increment (Robust Review)



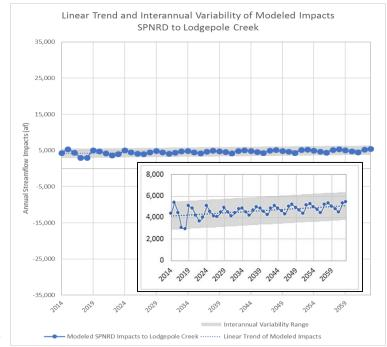
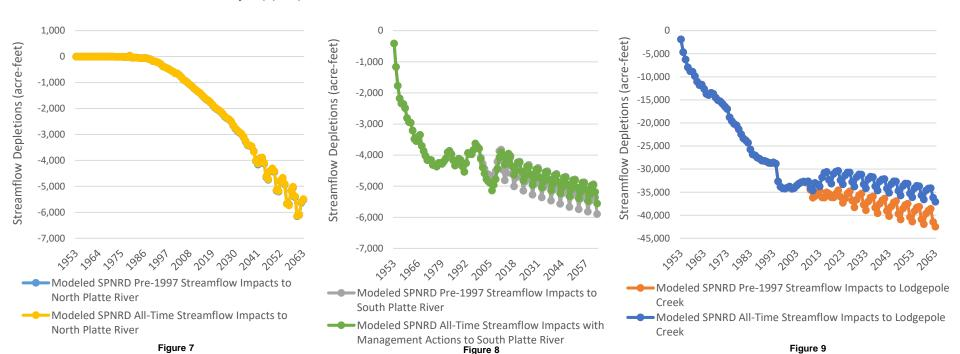


Figure 5

Figure 6

8. FIRST INCREMENT ACCOMPLISHMENTS

8.4 Assessment of Fully Appropriated Condition



- 8. FIRST INCREMENT ACCOMPLISHMENTS.
 - 8.4 Assessment of Fully Appropriated Condition

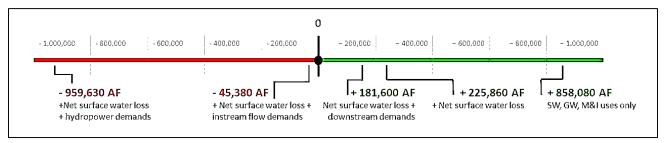


Figure 10

8.5 Basin-Wide Coordination in the First Increment

Goal 1: Reach and Maintain a Fully Appropriated Condition

To incrementally achieve and sustain a fully appropriated condition while maintaining economic viability, social and environmental health, safety, and welfare of the basin.

Objective 1.1 Within this increment of this IMP, implement measures to address impacts of streamflow depletions to surface water appropriations and water wells constructed in aquifers dependent upon recharge from streamflow to the extent those depletions are due to water use initiated after July 1, 1997.

Objective 1.2 Maintain previous increment mitigation progress

SPNRD Short Term Trend Accretions to Maintain				
Year	South Platte River	Lodgepole Creek	North Platte River	
2019	200	4,300	0	
2020	200	4,300	0	
2021	200	4,300	0	
2022	200	4,300	0	
2023	200	4,300	0	
2024	200	4,400	0	
2025	200	4,400	0	
2026	200	4,400	0	
2027	200	4,400	0	
2028	200	4,400	0	
2029	200	4,500	0	

SPNRD Long Term Trend Accretions					
Year	South Platte River	Lodgepole Creek	North Platte River		
2059 - 2063 Average	100	5,000	0		

Goal 1: Reach and Maintain a Fully Appropriated ConditionT

To incrementally achieve and sustain a fully appropriated condition while maintaining economic viability, social and environmental health, safety, and welfare of the basin.

Objectives:

- Objective 1.3 Make progress toward a fully appropriated condition.
- Objective 1.4 Review the implementation of this IMP to ensure that the IMP provisions are adequate to sustain progress toward and/or maintain a fully appropriated condition.
- Objective 1.5 Once a fully appropriated condition is achieved, maintain such condition through the implementation of the IMP.

Goal 2: Interstate Compliance

Prevent or mitigate human-induced reductions in the flow of a river or stream and ensure that no act or omission of the SPNRD would cause noncompliance by Nebraska with any interstate decree, compact, or other formal state contract or agreement pertaining to any ground water or surface water use or supplies.

- Objective 2.1 To ensure that no act or omission of the SPNRD would cause noncompliance by Nebraska with the NNDP included within PRRIP, for as long as PRRIP exists.
- Objective 2.2 Ensure that the groundwater and surface water controls adopted in the individual NRD IMPs are sufficient to ensure that the state will remain in compliance with the Nebraska New Depletion Plan.
- Objective 2.3 Collectively, as defined in the Nebraska New Depletion Plan, offset the new depletions caused by new uses within the Platte River Basin NRDs.
- Objective 2.4 Ensure that for post-1997 new or expanded uses, including irrigation, municipal, industrial, rural domestic and other new water related activities are assessed and offset for compliance with the NNDP. This assessment will be part of the Robust Review, explained in chapter 10.7.3 of this plan.

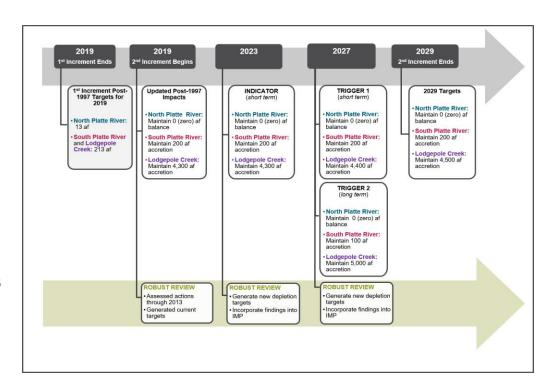
Goal 3: Consistency and Updates

Keep the IMP current, maintain consistency with the Basin-Wide Plan, and keep water users informed.

- Objective 3.1 Amend this IMP as needed to remain consistent with the Basin-Wide Plan.
- Objective 3.2 Participate in basin-wide planning activities.
- Objective 3.3 Improve information sharing with interested parties.
- Objective 3.4 Conduct planning for subsequent increments of the plan, as necessary.
- Objective 3.5 If appropriate and necessary, follow the dispute resolution process in the Basin-Wide Plan.

10. ACTION ITEMS

- 10.1 Information and Education Programs
- 10.2 Incentive Programs
- 10.3 Water Banking
- 10.4 Conjunctive Management
- 10.5 Drought Plan
- 10.6 Regulatory Action Items (Controls)
 - 10.6.1 Ground Water Regulatory Action Items
 - 10.6.2 Triggers
 - 10.6.3 Surface Water Regulatory Action Items




- 10. ACTION ITEMS (continued)
 - 10.7 Monitoring
 - 10.7.1 Data and Tracking of Water Use Activities
 - 10.7.3 Evaluation: Measuring the Success of Meeting the Goals and Objectives of this IMP
 - 10.8 Studies for Current Increment
 - 10.9 Review of and Modifications to the IMP









Thank you



