### NPNRD 2023 Robust Review

March 14, 2024





DEPT. OF NATURAL RESOURCES



### **Presentation Overview**

Integrated Water Management Overview

Robust Review Analysis

- Introduction
- Updates to Model
- SPNRD Model Inputs
- SPNRD Results

o Path Forward

# Integrated Water Management Overview

: 00

### IWM – Overview Statutes

- Nebraska Revised Statute § 46-713(3): A river basin, subbasin, or reach shall be deemed <u>fully appropriated</u> if
  - Current uses of hydrologically connected surface water and ground water... will cause insufficient streamflow / surface water supply for:
  - (a) existing surface water appropriations,
  - (b) dependent wells, or
  - (c) noncompliance with an interstate compact, decree, agreement, or applicable state or federal laws



### IWM – Overview Statutes

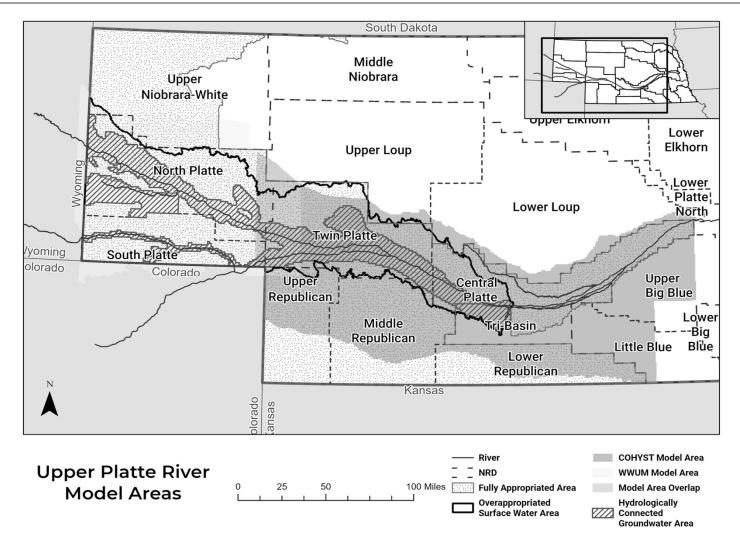
 Nebraska Revised Statute § 46-713(4)(a): A river basin, subbasin, or reach shall be deemed <u>overappropriated</u> if on July 16, 2004:

- subject to an interstate cooperative agreement
- and, the NeDNR has declared a moratorium on new surface water appropriations
- and has requested each NRD
  - To close the issuance of additional water well permits
     Or to temporarily suspend the drilling of new water wells



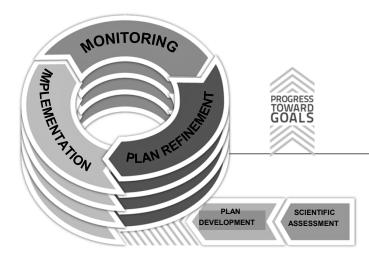
## IWM - Overview

Fully and Overappropriated Areas within Model Area

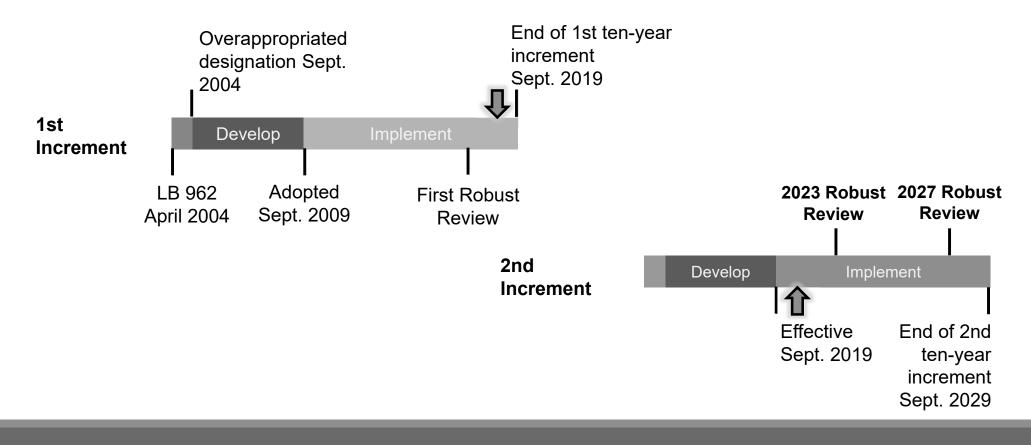


## IWM – Overview Statutes

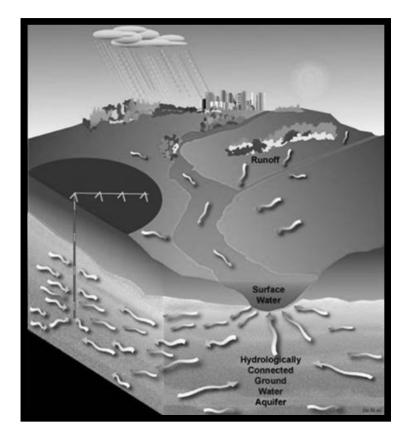
- Nebraska Revised Statute § 46-715(5):
  - ✓IMPs
  - ✓ Basin-wide Plan
  - ✓Use Consultation & Collaboration Process
  - ✓ Identify overall difference between Over and Fully appropriated
  - ✓ Incremental (10 year) Approach to Fully Appropriated Impacts (stream depletion) of water use initiated after 7/1/1997 to existing users
  - Technical Analysis to evaluate progress (Robust Review)
  - ✓ Repeat Increments until Fully Appropriated
  - ✓Afterwards, maintain Fully Appropriated condition

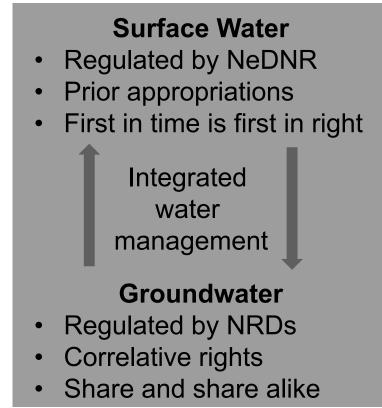


### IWM – Overview Timeline & Process



### IWM – Overview Surface & Ground Water Authorities



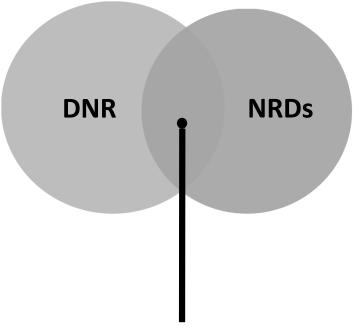


- o 46-715(1)(a): ...jointly develop an IMP....
- $\circ~$  46-719: IWRB, resolving disputes between NRDs and NeDNR

### IWM – Overview Roles and Responsibilities

#### DNR'S INDIVIDUAL ROLES:

- Implement and enforce surface water controls
- Provide Reports on new water use and permitting activities to the NRD
- Implement surface water monitoring and data collection activities



#### NRD'S INDIVIDUAL ROLES:

- Implement and enforce groundwater controls
- Provide reports on new water use and permitting activities to DNR
- Implement groundwater monitoring or data collection activities

#### JOINT DNR/NRD ROLES:

- Coordinate on joint implementation aspects of the plan
- Review annual reports and data that is collected
- Conduct Robust Review and other IMP required analyses
- Keep stakeholders informed on progress towards fulfilling plan goals

## IWM – Overview Goals and Objectives


Clear Goals & Objectives of BWPs & IMPs § 46-715(2)(a)

- Protect existing uses from negative impacts of new uses
- Ensure both the short-term and long-term balance of water supplies and uses to maintain
  - Economic viability
  - Social and environmental health
  - Safety
  - Overall welfare of the basin

Meet interstate agreement compliance obligation



## IWM – Overview Interstate Compliance

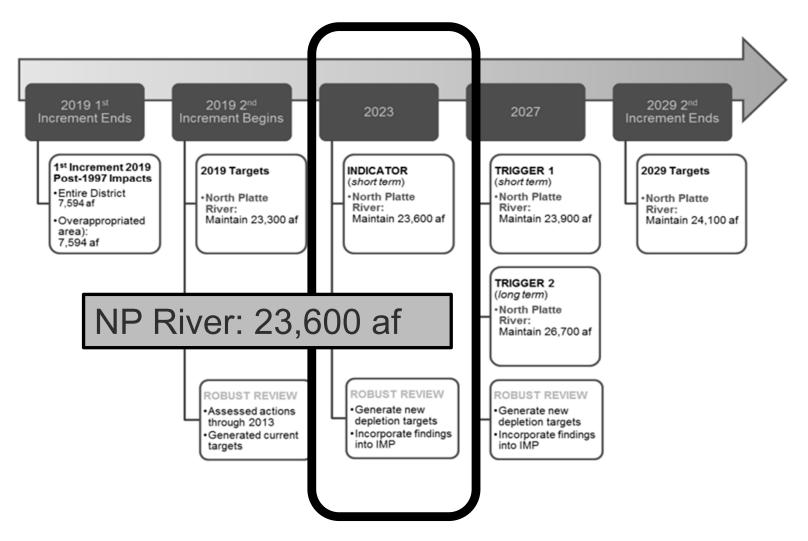


- Platte River Recovery Implementation Program (PRRIP) & Nebraska New Depletion Plan (NNDP)
- The Extended First Increment ends December 2032
- Associated Habitat Reach: Platte River from Lexington to Chapman, NE
- PRRIP Water Action Plan projects can be used to meet post-1997 offset requirements towards fully appropriated
- Prevent streamflow depletions that would cause non-compliance
- Requires annual reporting of new or expanded uses
- ✓ The Basin-wide Plan and IMPs have goals, objectives and action items to ensure compliance with the Program

### IWM – Overview Relationship between Basin and NRD Plans

BWP	IMP
All basin NRDs and NeDNR Overappropriated Area	1 NRD and NeDNR Overappropriated and Fully Appropriated Areas
<ul> <li>Goals &amp; objectives:</li> <li>Focus on regional, cross-boundary issues and opportunities</li> <li>Consistency and collaboration among basin NRDs</li> <li>A broad framework used for basing IMPs</li> </ul>	Goals, objectives, & controls: <ul> <li>Specific to the one NRD</li> <li>Tailored to local issues</li> <li>Specific targets and actions</li> </ul>

### IWM – Overview NPNRD IMP Requirements - Triggers



# 2023 Robust Review Analysis: Introduction

### Robust Review Introduction

**Goals of Robust Review** 

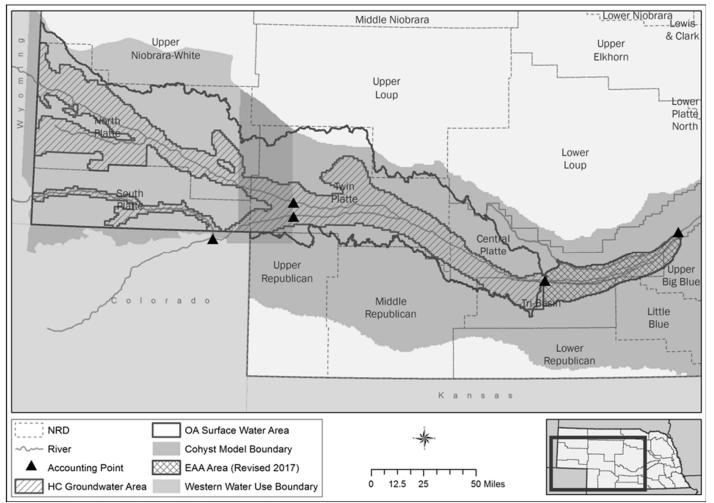
 Assess progress on second increment goals and objectives (2023 Indicators)

Assess compliance with PRRIP and NNDP

Provide information for decision makers

### Robust Review Introduction

### Analysis Set-Up: Map (Model Area)



### Robust Review Introduction

Simulation Set-Up

Model simulation period:1953-2020, extended to 2070
 NPNRD Scenario repeat:

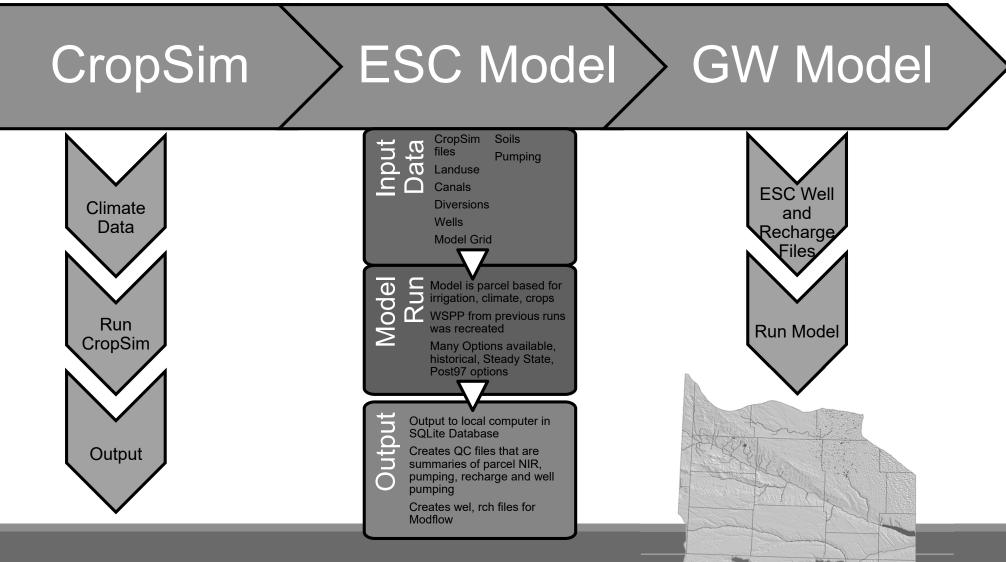
- 2015-2019
- Includes full allocation cycle
- Captures a wetter than average climate period
- Results are summarized for:
  - North Platte River

# 2023 Robust Review Analysis: Updates to Model

# Robust Review Analysis

### Updates to Model

Western Water Use Management Modeling (WWUMM) Overview



### Robust Review Analysis Updates to Model

### Major Differences from 2019 Robust Review

O Update input data 2014 through 2020

- Climate data
- Land use
- Crops
- Meter data
- $_{\odot}$  Update Cropsim/Watershed Model to ESC
  - Parcel based calculations
  - Modified crop growth specifications
- Update Groundwater Model to Modflow 6
  - $_{\odot}\,$  New solver & pumping function / fixed dry cells
  - Brule Fractures
  - Base of Aquifer

### Robust Review Analysis Updates to Model

Impacts to Overall Water Budget (WWUMM)

ESC Appears to have a net effect of reduced recharge

- Replaced a weather station
- Impacted by change from grass pasture to native vegetation

More modeled groundwater pumping is occurring

- Impacted by aquifer adjustments (base/fractures)
- Dry cells resolved

### Robust Review Analysis Performance of Updates to Model

Significant changes to aquifer properties & model update

Model performs comparatively well to the prior model

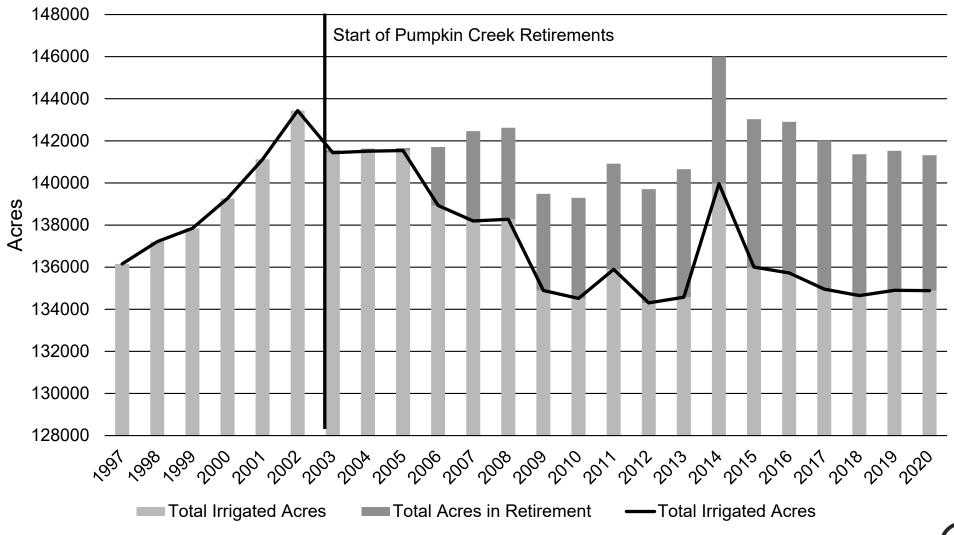
- Underestimates groundwater levels in the vicinity of the South Platte River
- Overestimated heads and underestimated baseflows in the last 10-15 years of the calibration period along the North Platte River in the western half of the model domain

Recalibration is suggested before next robust review

# 2023 Robust Review: Management Actions & Other Inputs

### Management Action & Model Input:

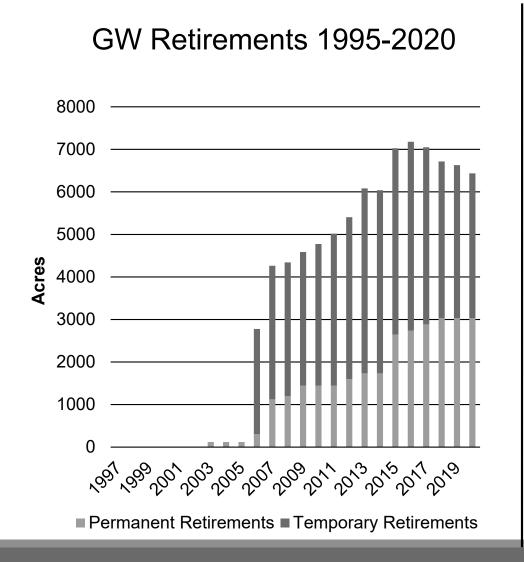
Net Change in Groundwater-Only Irrigated Acres 1997 to 2020





CM0	Alternate slide - is this what you were thinking Thad?
	Carter, Margeaux, 2024-03-11T18:13:28.727

### Management Action & Model Input: Decertified groundwater only irrigated acres

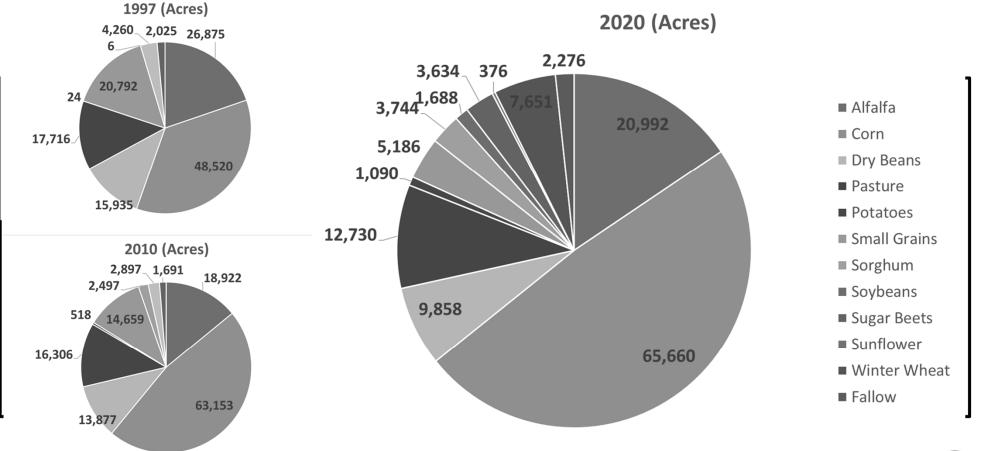


- Retirements began in 2003
- Modeled as net pumping
   Allocation\*efficiency\*acres
- Average NRD-wide
   change in CU
   ~10 Inches/Acre/Year



### Management Action & Model Input:

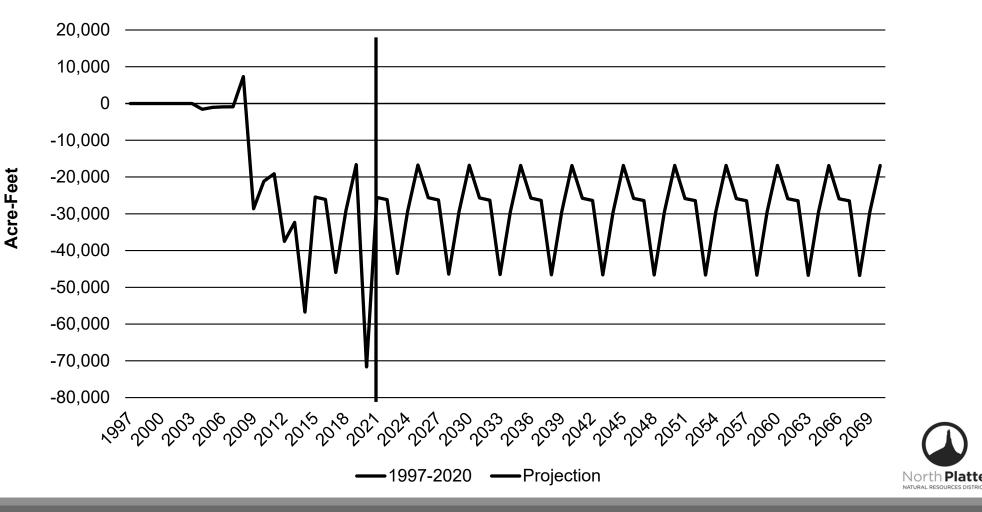
### Change in Groundwater-Only Irrigated Crop Types





### Management Action & Model Input: Allocations

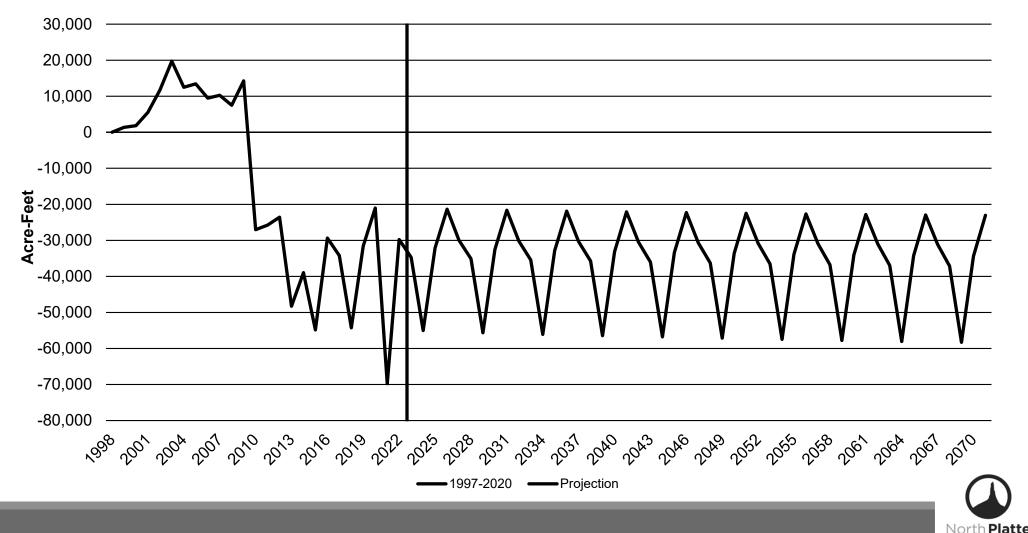
Change in Groundwater-Only Irrigation **Pumping**: Allocations



СМО	Add in vertical line to more clearly visually separate the historic/projection period
CIVIO	Add in vertical line to more clearly visually separate the historic/projection period
	Carter, Margeaux, 2024-03-14T15:59:30.534


### Management Action & Model Input:

Change in Groundwater-Only Irrigation **Pumping**: Total



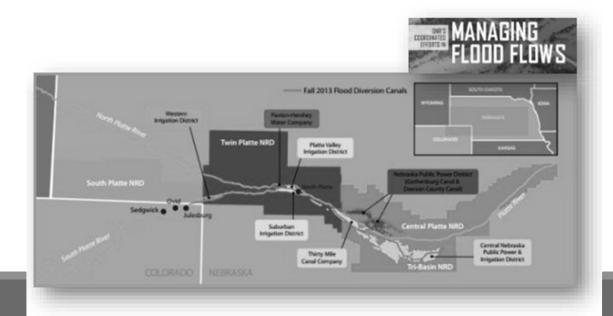
### Management Action: Conjunctive Water Management (CWM)



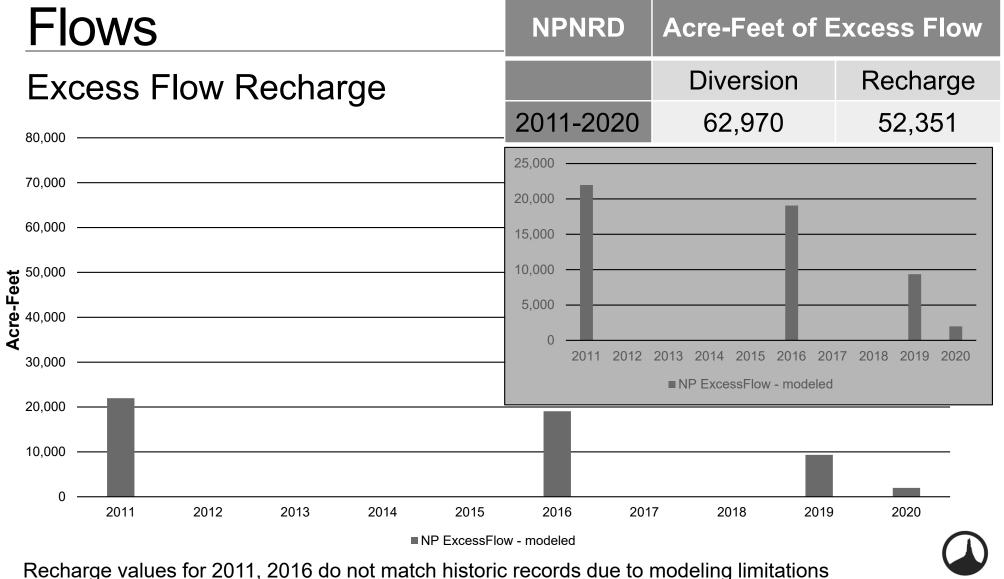


Conjunctive Water Management is an adaptive process that utilizes the connection between surface water and groundwater to maximize water use, while minimizing impacts to streamflow and groundwater levels in an effort to increase the overall water supply of a region and improve the reliability of that supply.

- Excess flow capture
- Augmentation
- Water leasing
- Water transfers
- Canal refurbishment



## Management Action: CWM / Excess



North **Platte** 

## Management Action & Model Input:

Change in Municipal and Industrial Pumping from 1997 80.000 3.000 70,000 2,000 1.000 60.000 Feet -1,000 Acre -2,000 50,000 -3.000 -4.000 Acre Feet 40,000 -5.000-6.000 109<sup>51</sup> 2002 2007 2012 2012 2022 2022 2022 2024 2024 2052 2052 2002 2001 30,000 1997-2020 —Projection 20.000 10,000 0 -10,000  $\langle \mathcal{A}^{\mathbf{A}}_{\mathbf{A}} \rangle_{\mathbf{A}} \langle \mathcal{A}^{\mathbf{A}}_{\mathbf{A}} \rangle_{\mathbf{A}} \rangle_{\mathbf{A}} \langle \mathcal{A}^{\mathbf{A}}_{\mathbf{A}} \rangle_{\mathbf{A}} \langle \mathcal{A}^{\mathbf{A}}_{\mathbf{A}} \rangle_{\mathbf{A}} \rangle_{\mathbf{A}} \langle \mathcal{A}^{\mathbf{A}}_{\mathbf{A}} \rangle_{\mathbf{A}} \rangle_{\mathbf{A}} \langle \mathcal{A}^{\mathbf{A}}_{\mathbf{A}} \rangle_{\mathbf{A}} \rangle_{\mathbf{A}} \rangle_{\mathbf{A}} \rangle_{\mathbf{A}} \langle \mathcal{A}^{\mathbf{A}}_{\mathbf{A}} \rangle_{\mathbf{A}} \rangle_{\mathbf{A}} \rangle_{\mathbf{A}} \langle \mathcal{A}^{\mathbf{A}}_{\mathbf{A}} \rangle_{\mathbf{A}} \rangle_{\mathbf$ -1997-2020 ---- Projection



# 2023 Robust Review: Analysis – NPNRD Results

### **Robust Review Analyses**

#### ○ Post-1997 Analysis

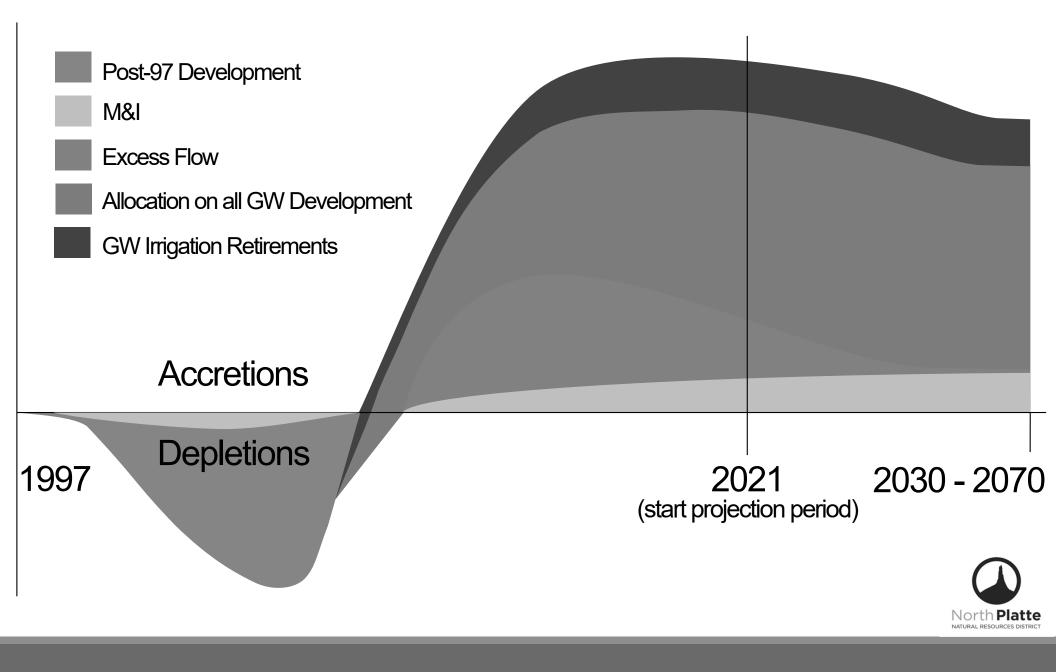
- Historic Run (Same as last RR)
- 1997 Development Run (Same as last RR)
- Excess Flow Analysis (Same as last RR)
- Allocation Effect Analysis (New to RR)
- Ground Water Irrigation Retirements Analysis (New)
- M&I Analysis (Same as last RR)

Total Depletions Analysis (Same as last RR)

Livestock Analysis (Same as last RR)

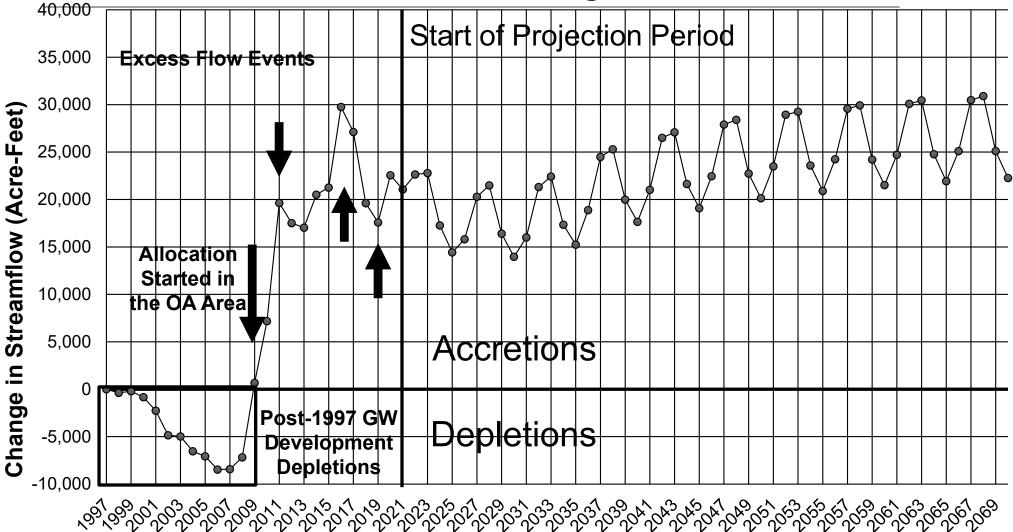
Surface Water Retirements Analysis (New) – In progress

#### Model-Wide Streamflow Impacts for Post-1997 Management Actions



# North Platte River

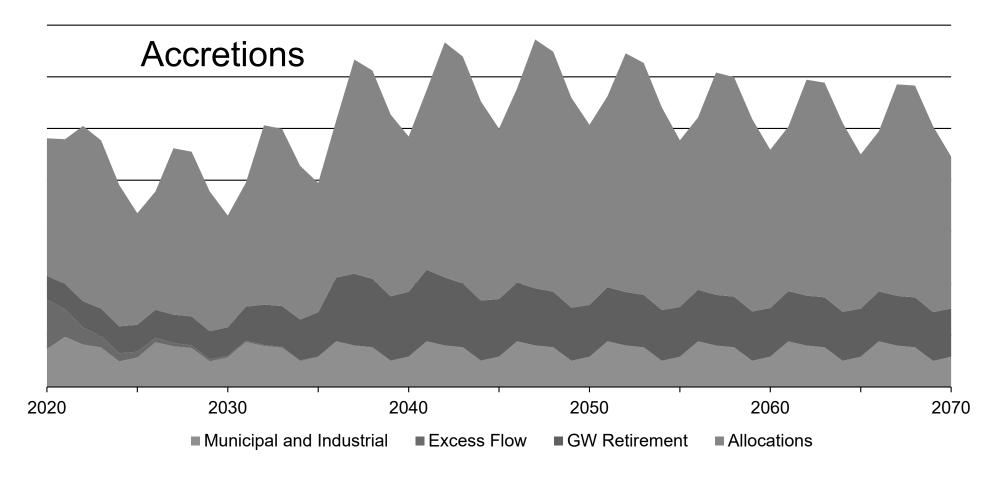
#### Combined Post-1997 Impacts-Robust Review Analysis Results North Platte NRD: Change in Streamflow





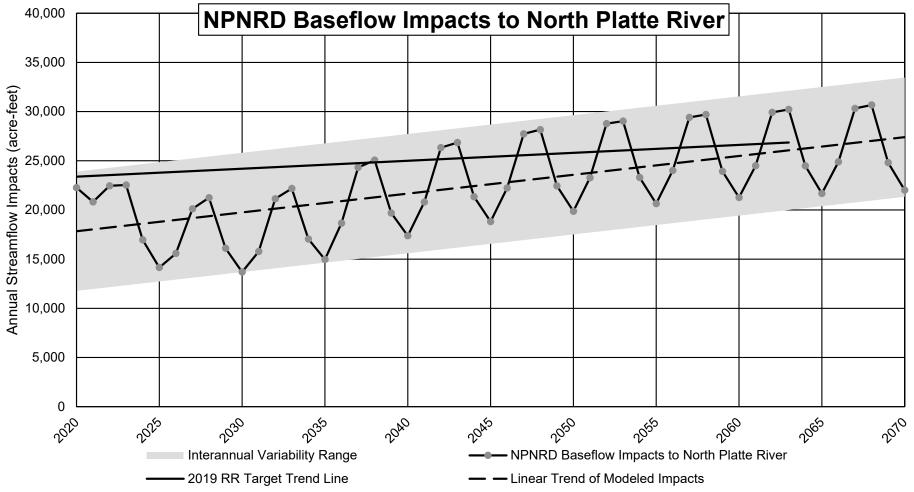
### **NPNRD** Results

**Future Projection Generalized Components** 





### **Updated Targets North Platte River**





### Indicator\* Review: North Platte River

Arial	Current IMP Targets	2023 Robust Review Targets
2019	23,300	17,600
2020	23,400	17,800
2021	23,500	18,000
2022	23,500	18,200
<u>2023*</u>	23,600	<u>18,400</u>
2024	23,700	18,600
2025	23,700	18,800
2026	23,900	19,000
2027	23,900	19,200
2028	24,000	19,400
2029	24,100	19,600

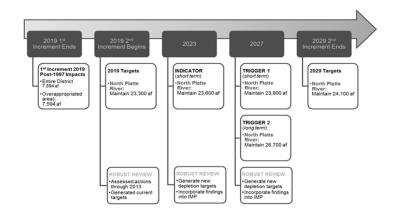


## IMP Target Summary

### No Changes to the IMP are Necessary

"additional regulatory actions will not be required as long as either:

- The 2023 Robust Review shows that management actions offset post-1997 depletions
- 2) The NPNRD maintains their management actions."

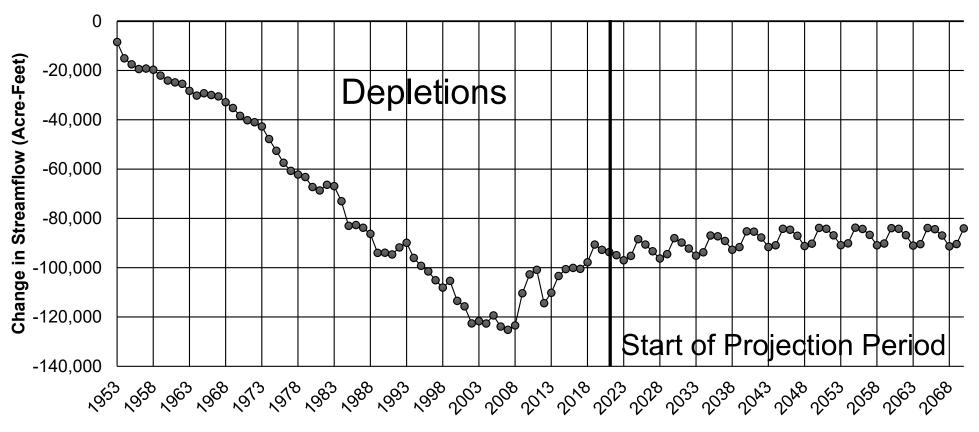




## NPNRD Results – Total Depletions

Impacts from all Groundwater Pumping

**NPNRD: North Platte River** 





CM0	I'm not sure where we want this
	Carter, Margeaux, 2024-03-11T18:38:09.526

#### CM0 0 And I kind of think the labels are overwhelming. Carter, Margeaux, 2024-03-11T18:38:30.235

# Path Forward

### Path Forward / Next Steps

Finish Documentation of Models and Analyses

oPresent Results during May PRRIP meeting

• Present Results during August 1<sup>st</sup> BWP Stakeholder meeting

**OPrepare for 2027 Robust Review in this Increment** 

- Model Updates
  - Recalibration
  - Data

Develop Basin-Wide and NRD drought plans

UPRDCP to be in place by end of 2024

oChanges to Municipal and Industrial offset requirements in 2026







# **THANK YOU**

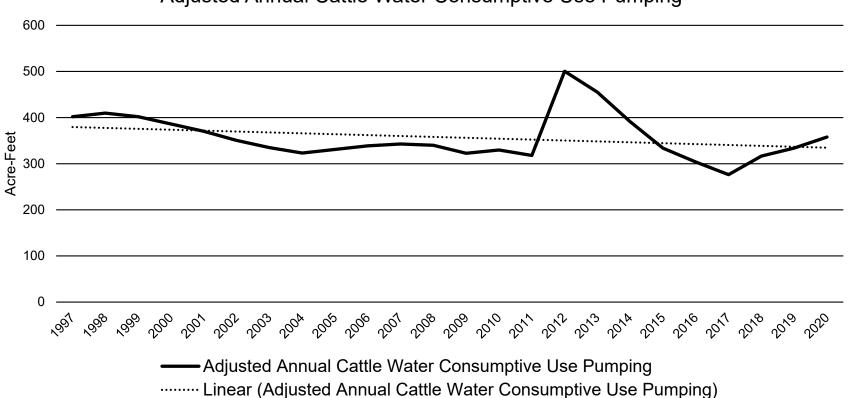
#### Jennifer Schellpeper, Water Planning, NeDNR

Impacts from Surface Water Decertification



#### Livestock analysis Results:

There has not been significant changes in livestock numbers 1997-2020



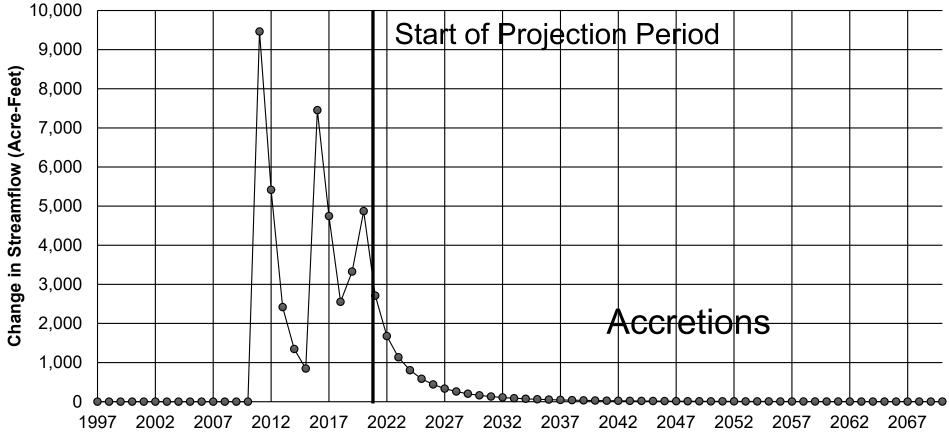
Adjusted Annual Cattle Water Consumptive Use Pumping



#### CM0

### NPNRD Results – Management Actions

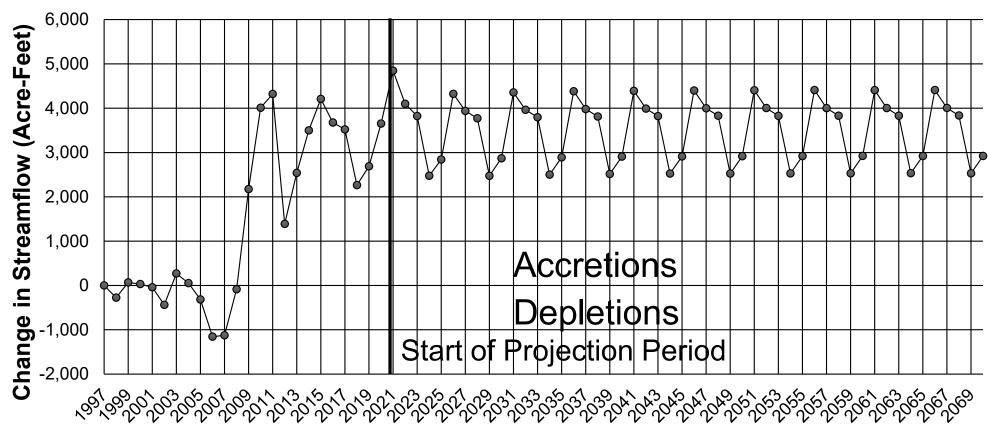
#### Impacts from Excess Flow Recharge NPNRD: North Platte River





CM0	Make a combined impacts area chart for these slides
	Carter, Margeaux, 2024-03-14T16:01:33.574

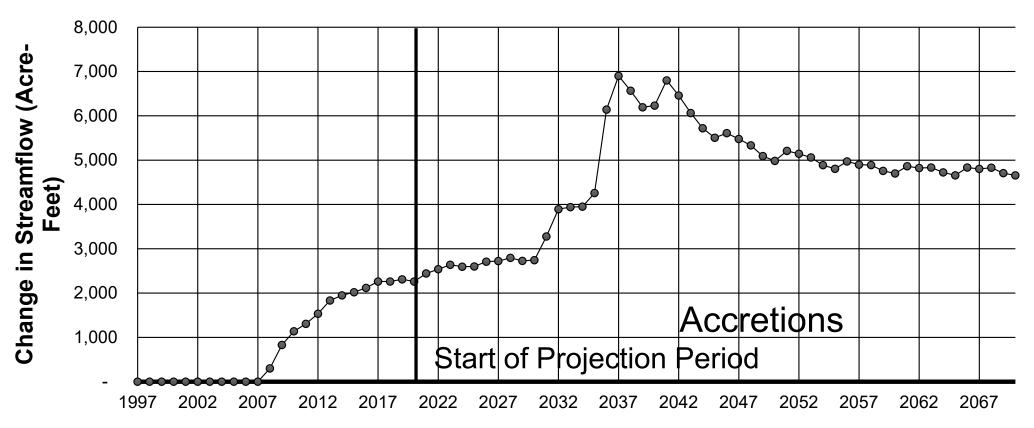
#### Impacts from Post-1997 Municipal and Industrial Changes North Platte NRD: North Platte River





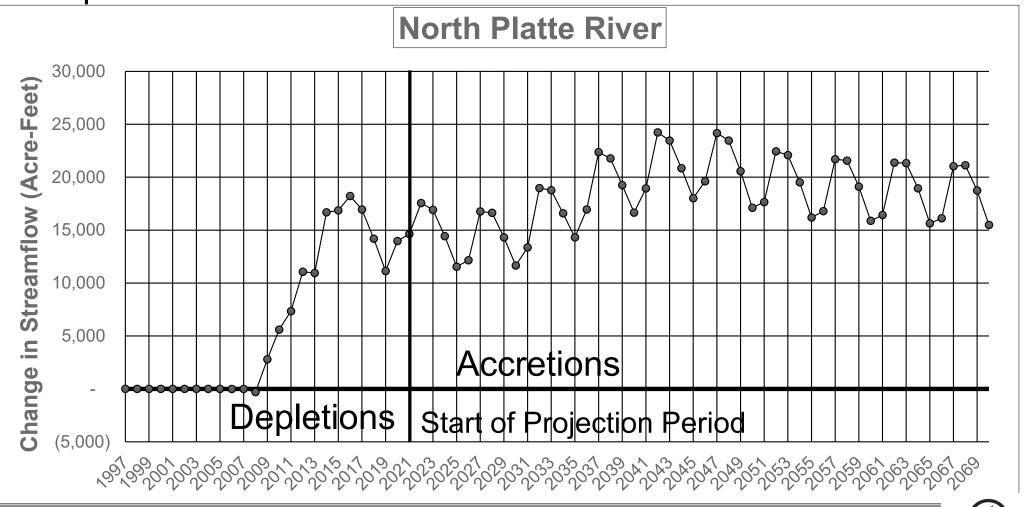
#### Impacts from Groundwater Retirements

#### North Platte NRD: North Platte River





#### Impacts from Allocations

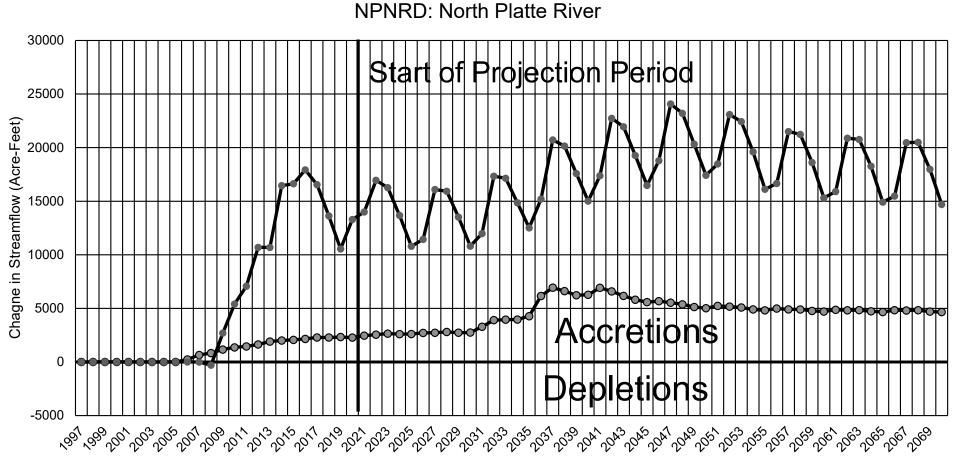


North **Platte** 

#### CM0

### NPNRD Results – Management Actions

### Impacts from Groundwater Irrigation Changes



----Groundwater Decertification

tion ——Allocation



Slide 52	
СМО	Alternate slide that combines allocation impacts and GW decerts like SPNRD. Carter, Margeaux, 2024-03-12T23:28:08.532
СМ0 0	[@Mott, Brooke] may want to fix colors and fonts Carter, Margeaux, 2024-03-12T23:28:28.325