Basin Updates and SUSTAIN

Upper Niobrara White NRD Water Issues Meeting February 28, 2019

Carrie Wiese, IWM Coordinator Margeaux Carter, IWM Specialist



Providing the sound science and support for managing Nebraska's most precious resource





Providing the sound science and support for managing Nebraska's most precious resource



IMPLEMENTATION

Water Management Projects

Strategic Planning Actions

PLANNING AND PUBLIC PARTICIPATION

Goals and Objectives for Water Planning

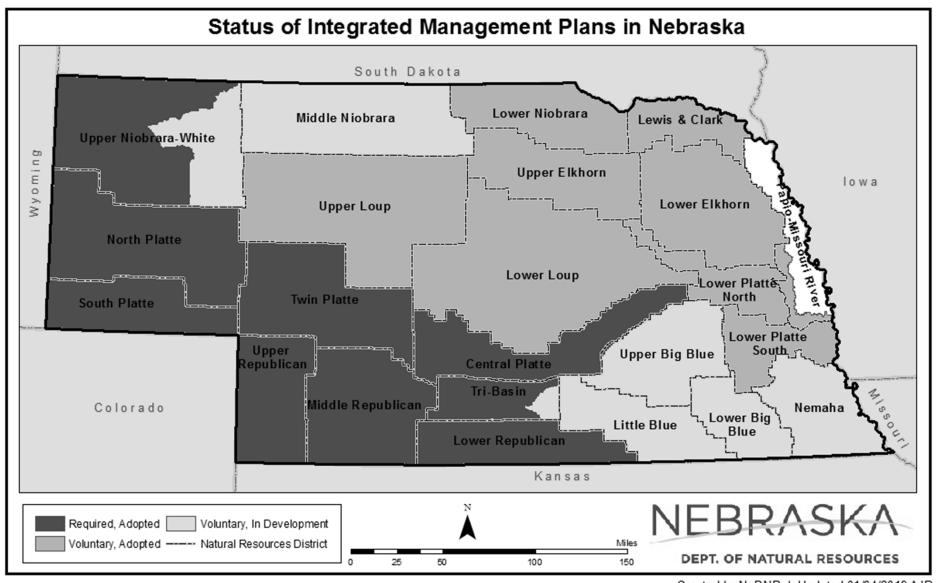
Stakeholder Involvement

Water Availability and Water Shortages

Water Supplies and Water Uses

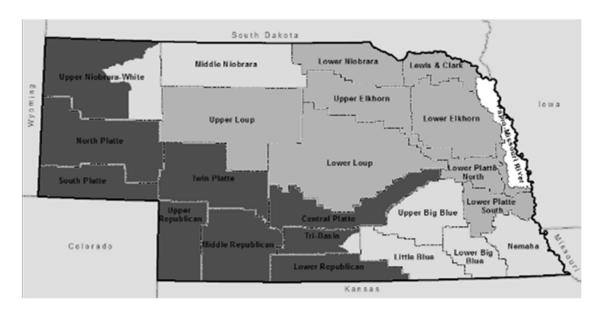
SCIENCE

Hydrologic Models, Data, and Analyses

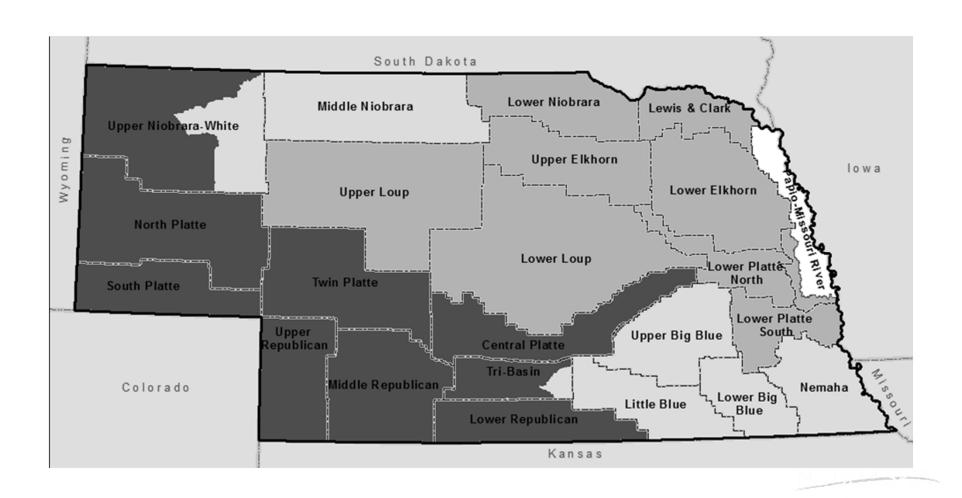


Missouri Tributaries and Nemaha Basins

- Lewis and Clark NRD: preparing for joint report with NeDNR as part of first biennial review for IMP
- Nemaha NRD: collecting data to be used to inform IMP process



Blue River Basin

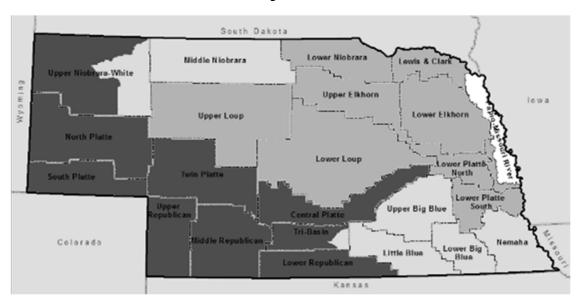


Blue River Basin

- ➤ NeDNR and Blue River Basin NRDs preparing for joint modeling effort to meet mutual needs
- Little Blue NRD: stakeholder process for IMP completed last fall; Board is reviewing draft of IMP, will discuss approval in March
- ➤ Tri-Basin NRD: stakeholder process for IMP completed last fall; IMP being written
- Lower Big Blue NRD: forming stakeholder committee for IMP, planning for first stakeholder meeting in April
- ➤ Upper Big Blue NRD: completed joint stakeholder process with NDEQ and NeDNR and drafted complementary goals and objectives for both water quality plan and IMP

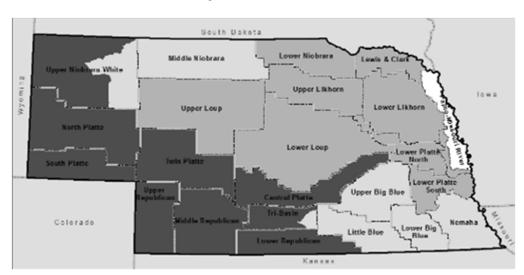
Lower Platte Basin

- Lower Platte South NRD: fifth annual review for voluntary IMP will occur in August
- ➤ Lower Platte North NRD: finished voluntary IMP in July 2018
- ➤ Papio-Missouri NRD: fourth annual review for voluntary IMP will occur later in the year



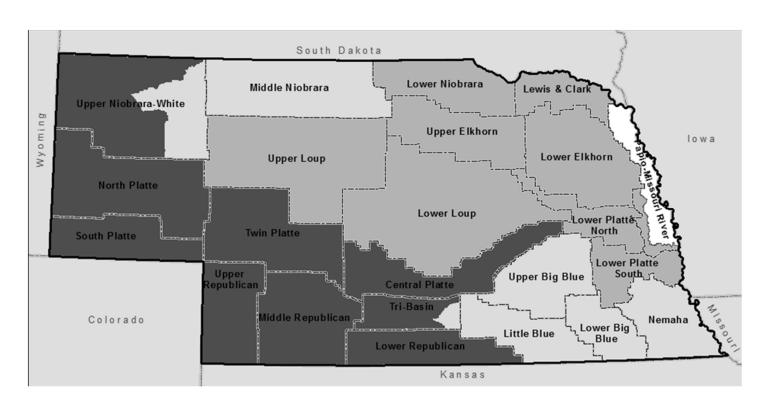
Elkhorn Basin

- Lower Elkhorn NRD: completed voluntary IMP fall of 2018; first annual report in conjunction with Lower Platte Basin-wide Plan report in March
 - NeDNR and NRD implementing pilot-scale study to incorporate AEM data into groundwater model (northern Wayne County)
- ➤ Upper Elkhorn NRD: completed voluntary IMP winter of 2018, effective February 1

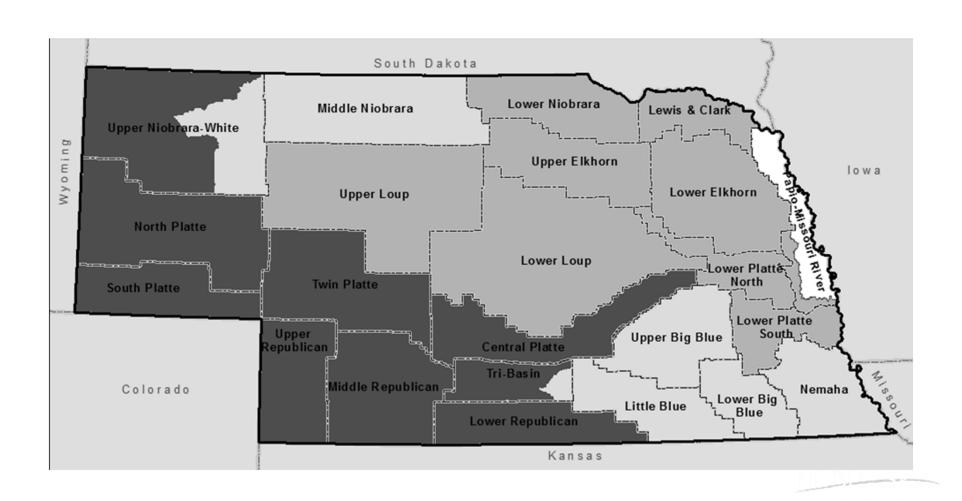


Loup Basin

➤ Upper and Lower Loup NRDs: Voluntary IMPs were completed in 2016; annual reports now being completed as part of Lower Platte Basin-wide Plan reporting process




Republican Basin



Republican Basin

- ➤ After a nearly five-year effort, Republican River Basin-wide Plan has been adopted by NeDNR and the Republican basin NRDs, takes effect March 1
 - o Maintain compliance with compact and applicable state laws
 - Maximize Nebraska's efficient and beneficial consumptive use of its portion of the water
 - Increase certainty for long-range planning of water supplies
 - Increase collaborative efforts among water management entities and stakeholders
 - o Positive public relations within and outside the basin
 - Pursue projects that benefit water supplies and uses along with benefits for fish, wildlife, recreation, and conveyance
- ➤ Updating individual IMPs will occur next
- ➤ NeDNR has determined 2019 is a Compact Call Year; earliest Nebraska may be required to provide water to Kansas this year would be October 1
 - May be SW administration, Kansas may call for water


Upper Platte Basin



Upper Platte Basin

- ➤ Basin-wide Plan stakeholder process completed 2018; public hearing scheduled for July with adoption in September
 - Incrementally achieve and maintain a fully appropriated condition
 - Prevent or mitigate human-induced reductions in flow that would cause non-compliance with interstate compact or decree
 - Partner with municipalities and industries to maximize conservation and water use efficiency
 - Cooperatively identify and investigate disputes between GW and SW users and implement management solutions to address
 - Keep basin-wide plan current and keep stakeholders informed
- ➤Individual IMPs currently being updated, with adoption also expected September; stakeholder meetings ongoing currently, to conclude next week

Niobrara Basin



Niobrara Basin

- ➤ NeDNR working with Olsson to complete new model of Niobrara basin downstream of Box Butte to confluence
 - Disagreement between CENEB and Upper Niobrara White models in overlap area
 - Desire for unified modeling approach for the basin
- ➤ NeDNR also working with basin NRDs to look at basin-wide management strategies, will inform development of voluntary IMPs for Upper Niobrara White and Middle Niobrara NRDs, possible updates to Lower Niobrara

Sustainable

Use

Scenario

Tool for

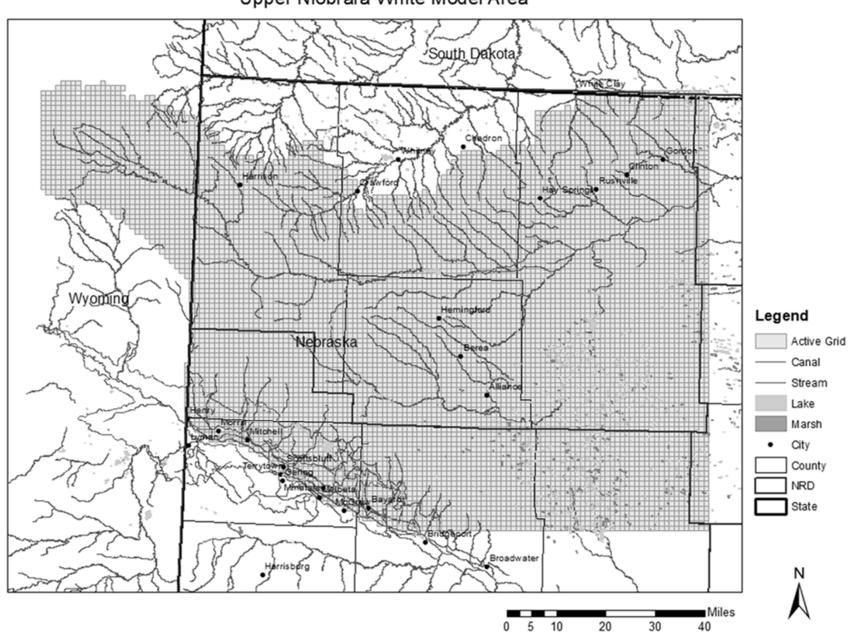
Analysis and

Informing

Nebraskans

Software tool developed by NeDNR for NRDs and water managers

Upper Niobrara White Model Area

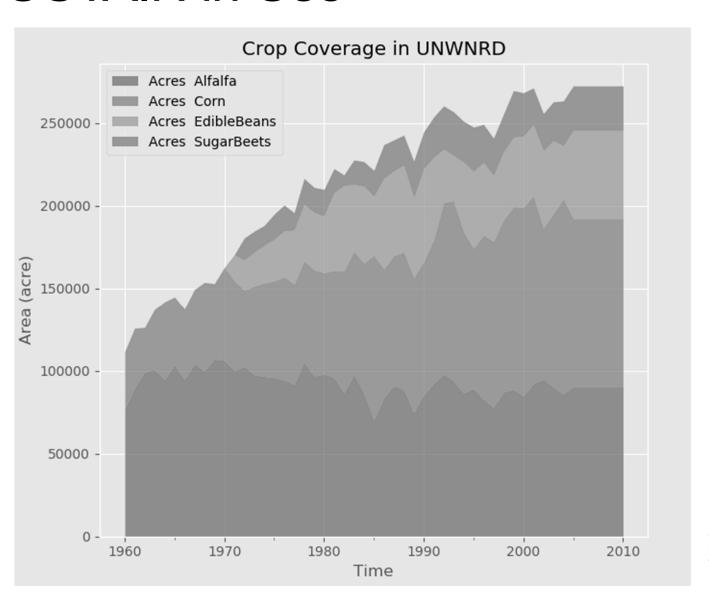


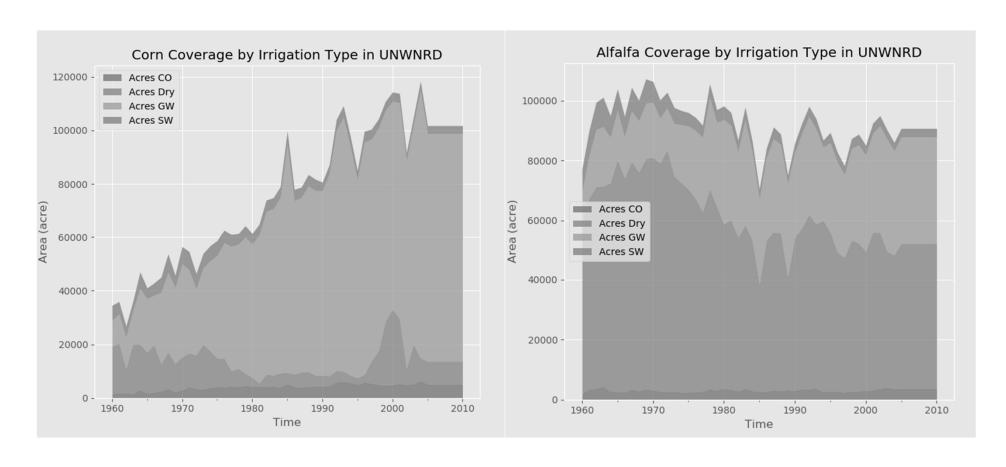
- > Improve access to
 - Regional historical water use data
 - NeDNR's hydrologic model outputs
- ➤ Increase transparency of NeDNR's
 - Hydrologic modeling process
 - Water management project evaluation methods
- ➤ Increase understanding of
 - Changing water use patterns
 - o Impacts of water use on regional hydrologic systems

A graphical user interface which allows NRDs to:

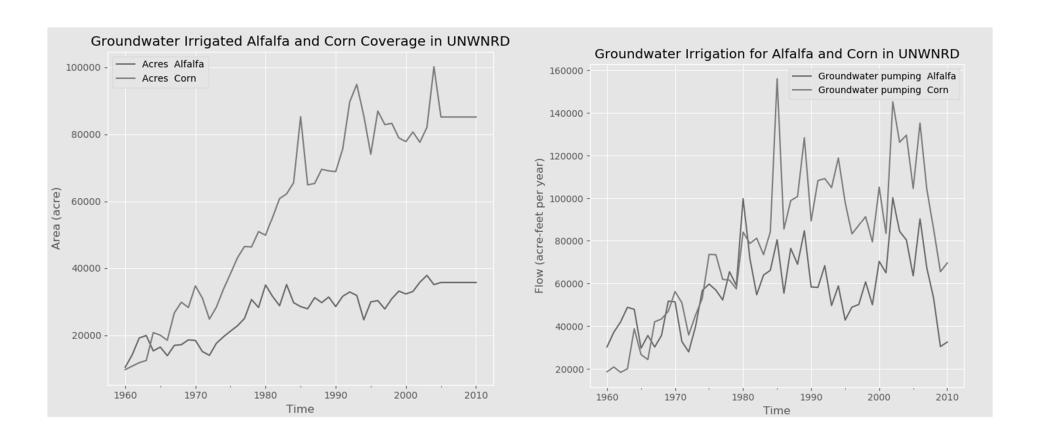
- >Access NeDNR data
- ➤ View groundwater model inputs
- >Evaluate water management scenarios
- >Run NeDNR groundwater models
- ➤ Customize graphs
- ➤ Export data

- >Access water use data
 - o model-wide data
 - beginning in 1960 for UNW
 - Including WUR meter data
 - o easily process and display data for education/outreach
 - o export data for more options
- >Evaluate water management projects
 - o Estimate likely to be similar NeDNR's official evaluation
 - Good for tuning project proposal
 - NeDNR support in development



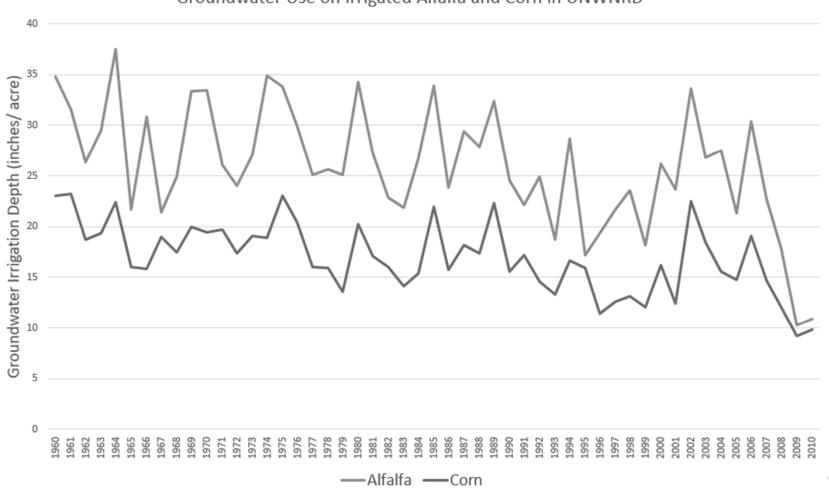




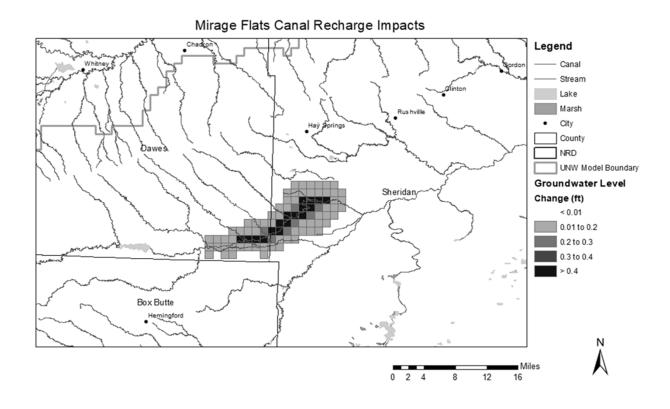




Groundwater Use on Irrigated Alfalfa and Corn in UNWNRD

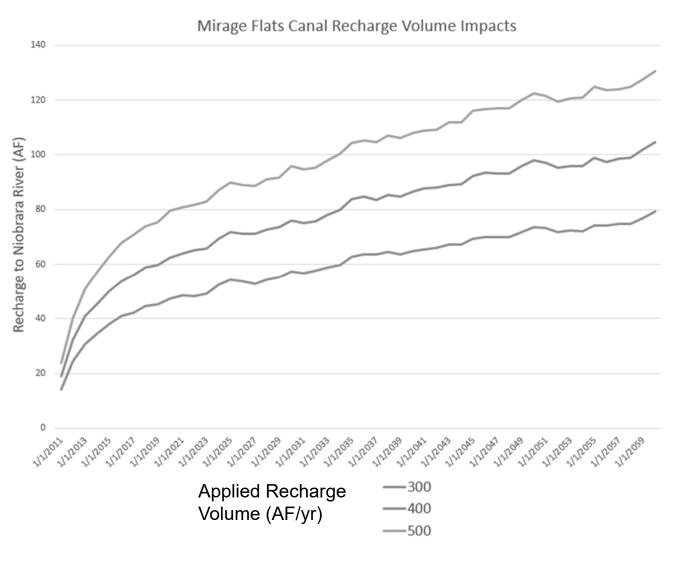


Mirage Flats
Canal
Recharge
Project
Assessment



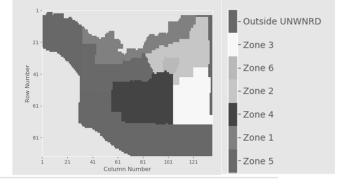
- >400 AF/yr
- >April, May, September, October
- >50 year projection



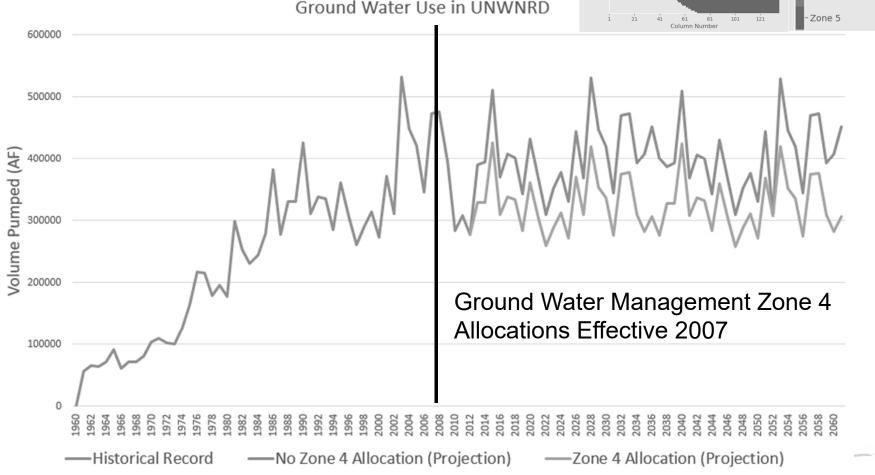


After 50 years

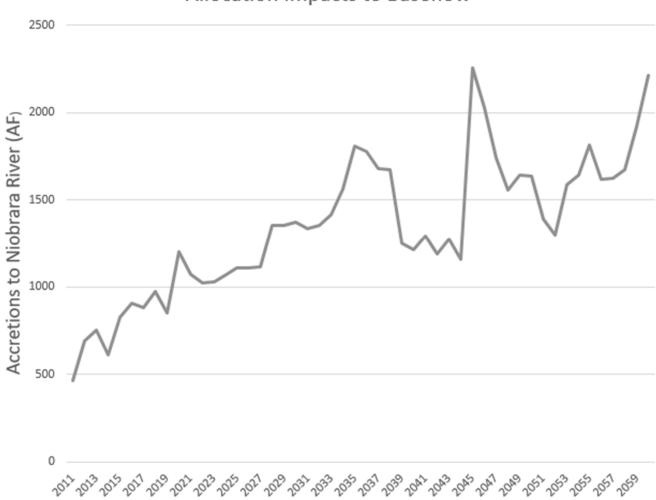
- 25% annual recharge reaches stream
- ≥20% of cumulative recharge reaches stream



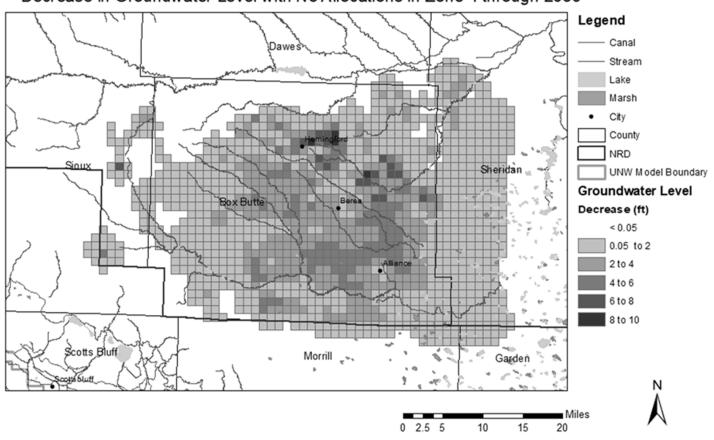




Allocation Impacts to Baseflow



Decrease in Groundwater Level with No Allocations in Zone 4 through 2060



Questions?

- >For questions on existing water rights, water shortages or administration, contact the Bridgeport Field Office
 - 0 308-262-1930
- For questions on new water rights, contact the Lincoln office
 - o 402-471-2363



THANK YOU

