

2018 State of Nebraska

Platte-Republican Resources Area Conservation Reserve Enhancement Program Annual Report



Gordon W. "Jeff" Fassett, Director 301 Centennial Mall South PO Box 94676 Lincoln, NE 68509

Nebraska Platte-Republican

Resources Area

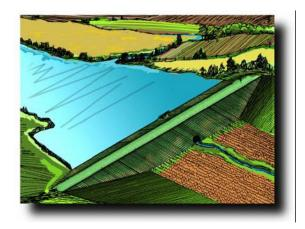
Conservation Reserve Enhancement Program (CREP)

2018 Annual Performance Report

December 2018

TABLE OF CONTENTS

| Table | of C | ontents | i |
|---------|-------|---|-----|
| Introd | lucti | on | 1 |
| Steerii | ng C | Committee | 2 |
| Level o | of Pi | ogram Participation | 2 |
| Annua | al W | ater Savings | 6 |
| Contra | act N | Monitoring | 12 |
| Water | Qu | ality Savings | 12 |
| Reduc | ctior | n of Energy Consumption | 14 |
| Monito | orin | g of Wildlife Populations | 16 |
| Sumn | nary | of Non-Federal Program Expenditures | 19 |
| Progre | ess c | on Fulfilling Other Program Commitments | 21 |
| Recon | nme | endations for Program Improvements | 23 |
| Sumn | nary | | 24 |
| Apper | ndic | es: | |
| | Α | CREP Resources Area Maps | 26 |
| | В | CREP Acres | 31 |
| | С | Consumptive Irrigation Requirement Map | 81 |
| | D | Net Corn Crop Irrigation Requirement Map | 82 |
| | Ε | CREP Steering Committee Bylaws | 83 |
| | F | Summary of Acres Approved by County | 98 |
| | G | Summary of Acres Approved By NRD | 117 |
| | Н | Summary of Acres Approved by Irrigation District | 134 |
| | I | U.S. Bureau of Reclamation Accounting for Storage in Reservoirs | 146 |
| | J | CNPPID Agreement for Storage Water in Lake McConaughy | 148 |



Nebraska

Platte-Republican Resources Area CREP

Annual Performance Report

For the period: October 1, 2017, to September 30, 2018

This performance report is submitted to fulfill the requirements of Section VI., Parts I. And J. of the Memorandum of Agreement (MOA) between the United States Department of Agriculture (USDA), Commodity Credit Corporation (CCC), and the State of Nebraska concerning the implementation of the Nebraska Platte-Republican Resources Area Conservation Reserve Enhancement Program (CREP) signed in June 2016. This report addresses the status of enrollments, level of program participation, the results of the annual monitoring program, nonfederal CREP program expenditures, progress on fulfilling other State commitments and recommendations to improve the program.

INTRODUCTION

The original agreement between the USDA, CCC, and the State of Nebraska initiated the Nebraska Platte-Republican Resources Area CREP for the improvement of water quantity and quality, and the enhancement of wildlife habitat in designated areas of the Platte and Republican River basins. The MOA was signed by Floyd D. Gabler, Deputy Under Secretary for Farm and Foreign Agricultural Services for the USDA and Nebraska Governor Dave Heineman on March 19, 2005. Several amendments were made to that MOA. In June of 2016, a new MOA was signed by Brad Pfaff, Deputy Administrator for Farm Programs of the Farm Service Agency, and Nebraska Governor, Pete Ricketts. This MOA took the place of the previous MOA and its amendments. The new MOA allows for reenrollment of existing contracts.

The Nebraska Platte-Republican Resources Area CREP is a cooperative effort between the USDA Farm Services Agency (FSA), the Natural Resources Conservation Service (NRCS), and the State of Nebraska. The CREP is part of the Conservation Reserve Program (CRP), operated by FSA for the CCC.

The overall goals of the Nebraska Platte-Republican Resources Area CREP are to significantly reduce the amount of irrigation water consumptive use and agricultural chemicals and sediment entering waters of the State from agricultural lands and transportation corridors. The reduction of ground and surface water use and of non-point source contaminants, through establishment of permanent vegetative cover, will also enhance associated wildlife habitat, both terrestrial and aquatic. These goals are to be accomplished by terminating all irrigation practices on 100,000 acres of land located in the State Conservation Priority Area for Water Quality (the "Priority Area").

The Priority Area includes land adjacent to the Republican River, the Platte River, and their tributaries. Appendix A identifies these specific geographic areas.

In addition to not irrigating the land enrolled in CREP, the following conservation practices will be implemented on the land.

- ➤ Up to 85,000 acres of CP2, CP4D, CP12 and CP25 (Establishment of Permanent Native Grasses, Permanent Wildlife Habitat, Wildlife Food Plots, and rare and declining habitat)
- > Up to 10,000 acres of CP21 and CP22 (Filter Strips and Riparian Buffers)
- ➤ Up to 5,000 acres of CP23 and CP23A (Wetland Restoration, and Wetland Restoration, Non-Floodplain.)

The 100,000 acres may be anywhere within the priority area with one exception. Above Lake McConaughy there is a 5,000 acre cap on lands served by surface water or a combination of surface water and groundwater.

Under the new MOA, producers may now apply to reenroll lands currently under CREP contracts if they apply and receive approval prior to the expiration of their contract. Reenrollment contract applications can only be filed during the six months prior to the expiration. Lands located in the Platte River Basin and having appurtenant surface water rights from Pathfinder Reservoir, Glendo Reservoir, and Lake McConaughy were not subject to reenrollment because of legal considerations.

STEERING COMMITTEE

A committee was formed to offer guidance on the program. The committee includes staff from the participating federal, state, and local agencies and congressional and senate offices. A list of the current steering committee is presented in Appendix E.

LEVEL OF PROGRAM PARTICIPATION

From April 4, 2005, until September 30, 2018, there were 770 applications for new participation filed, with most of those being received in 2005. From October 1, 2017, until September 30, 2018, there were 29 new applications filed. There were also two reenrollment applications filed. As of September 30, 2018, there are 481 active contracts, with six of those contracts expiring at midnight on September 30, 2018. A list of contracts due to expire is located in Appendix B, and a list of renewal contract applications is also located in Appendix B. Three breakdowns of the 481 contracts are presented below in Tables 1-2.

At the end of this report are appendices, which include a complete listing of the 770 applications/contracts (Appendix B), a listing of the contracts by county (Appendix F), a listing of contracts by natural resources district (NRD) (Appendix G), and a listing by irrigation district (Appendix H).

Table 1: SUMMARY OF TOTAL APPLICATIONS RECEIVED FROM APRIL 2005 THROUGH SEPTEMBER 2018

| TOTAL NEW APPLICATIONS RECEIVED | 770 |
|--|-----|
| TOTAL RENEWAL APPLICATIONS RECEIVED | 72 |
| TOTAL APPROVED BY DNR & FSA ACTIVE AS OF SEPTEMBER | |
| 30, 2017 | 481 |
| TOTAL WITHDRAWN BEFORE DNR APPROVAL | 72 |
| TOTAL APPROVED BUT WITHDRAWN | 83 |
| TOTAL CANCELLED AFTER PAYMENT | 46 |
| TOTAL REJECTED | 8 |
| TOTAL APPROVED BUT NOT IN EFFECT | 14 |
| TOTAL APPLICATIONS UNDER REVIEW BY DNR | 2 |
| TOTAL APPROVED APPLICATIONS UNDER | |
| REVIEW BY FSA | 5 |
| TOTAL EXPIRED | 130 |

Table 2: SUMMARY OF CURRENT CONTRACT ACRES IN EFFECT BY BASIN AS OF SEPTEMBER 30, 2018

| THE BASIN NAME | APPROVED APPLICATIONS | GW ONLY ACRES | SW ONLY ACRES | COM- MINGLED ACRES | TOTAL IRR. ACRES | NON IRR. ACRES | TOTAL ACRES |
|----------------------------|--------------------------|------------------|------------------|--------------------------|------------------------|----------------------|----------------|
| Platte Basin Below Lake | | | | | | | |
| McConaughy | 38 | 1,246.29 | 318.44 | 461.07 | 2,025.8 | 0.70 | 2,026.5 |
| Platte Basin | | | | | | | |
| Above Lake McConaughy | 97 | 2,094.74 | 3,358.41 | 274.9 | 5,728.05 | 19.10 | 5,747.15 |
| Republican | 346 | 26,252.02 | 4,033.62 | 4,152.02 | 34,437.66 | 1,426.46 | 35,864.12 |
| TOTALS | 481 | 29,993.05 | 7,710.47 | 4,132.02 4,887.99 | 42,191.51 | 1,426.46 1,446.26 | 43,637.77 |

In looking forward, we are aware that well over half of our current contracted acres will be up for termination in 2020. While we hope that many of the producers will re-enroll, the state is working with our partners in anticipation of this occurrence. Tables 3 and 4 show the years current contracts will terminate.

Table 3: CURRENT CONTRACTED ACRES THAT WILL EXPIRE BY YEAR BY BASIN*

| YEAR | Platte Basin Above McConaughy | Platte Basin Below McConaughy | Republican River Basin | TOTAL |
|----------|----------------------------------|----------------------------------|---------------------------|-----------|
| 2019 | 297.3 | 256.3 | 1,436.90 | 1990.5 |
| 2020 | 3,554.86 | 633.6 | 24,455.95 | 28,644.41 |
| 2021 | 73 | 356.5 | 2,372.30 | 2801.8 |
| 2022 | 152.4 | 41.5 | 777.6 | 971.5 |
| 2023 | 60.3 | 14.6 | 730.7 | 805.6 |
| 2024 | 248.81 | 0 | 8.2 | 257.01 |
| 2025 | 17.4 | 0 | 60 | 77.4 |
| 2026 | 404.88 | 407.96 | 3,454.75 | 4267.59 |
| 2027 | 267.8 | 185.5 | 1,192.69 | 1645.99 |
| 2028 | 197.78 | 74.94 | 45.89 | 318.61 |
| 2029 | 0 | 0 | 0 | 0 |
| 2030 | 48.42 | 0 | 0 | 48.42 |
| 2031 | 133.49 | 15.8 | 560.68 | 709.97 |
| 2032 | 140.27 | 0 | 580.52 | 720.79 |
| TOTAL | 5,596.71 | 1,986.70 | 35,676.18 | 43,259.59 |
| *The fig | ures are somewhat di | fferent because acres fo | or 2018 are not included. | |

Table 4: CURRENT CONTRACT ACRES DUE TO EXPIRE BY NATURAL RESOURCES DISTRICT BY YEAR

| NATURAL RESOURCES DISTRICT | YEAR | GROUNDWATER ACRES | SURFACE WATER ACRES | COMMINGLED ACRES | TOTAL IRRIGATED ACRES | DRYLAND ACRES | TOTAL ACRES |
|----------------------------------|------|----------------------|---------------------------|---------------------|-----------------------------|------------------|----------------|
| Central Platte | | | | | | | |
| | 2019 | 197.5 | 0 | 0 | 197.5 | 0 | 197.5 |
| | 2020 | 237.1 | 32.7 | 134.5 | 404.3 | 0 | 404.3 |
| | 2021 | 70.8 | 0 | 0 | 70.8 | 0 | 70.8 |
| | 2026 | 181.02 | 0 | 0 | 181.02 | 0 | 181.02 |
| | 2027 | 144.39 | 41.11 | 0 | 185.5 | 0 | 185.5 |
| Lower Republican | | | | | | | |
| • | 2019 | 298.8 | 14.9 | 0 | 313.7 | 10.5 | 324.2 |
| | 2020 | 4,459.30 | 701.6 | 635 | 5,795.90 | 261.2 | 6,057.10 |
| | 2021 | 23.2 | 20.4 | 3.7 | 47.3 | 0 | 47.3 |
| | 2022 | 108.3 | 0 | 0 | 108.3 | 0 | 108.3 |
| | 2026 | 65.86 | 137.65 | 126.76 | 330.27 | 0 | 330.27 |
| | 2027 | 627.97 | 0 | 0 | 627.97 | 89.2 | 717.17 |
| | 2028 | 45.89 | 0 | 0 | 45.89 | 0 | 45.89 |
| | 2031 | 237.3 | 0 | 0 | 237.3 | 38.97 | 276.27 |
| | 2032 | 46.4 | 66.84 | 0 | 113.24 | 12.13 | 125.37 |

Table 4: CURRENT CONTRACT ACRES DUE TO EXPIRE BY NATURAL RESOURCES DISTRICT BY YEAR

| NATURAL RESOURCES DISTRICT BY YEAR | | | | | | | |
|------------------------------------|------|-------------|----------|------------|-----------|---------|----------|
| NATURAL | | | SURFACE | | TOTAL | | |
| RESOURCES | | GROUNDWATER | WATER | COMMINGLED | IRRIGATED | DRYLAND | TOTAL |
| DISTRICT | YEAR | ACRES | ACRES | ACRES | ACRES | ACRES | ACRES |
| Middle | | | | | | | |
| Republican | | | | | | | |
| | 2019 | 73.5 | 0 | 0 | 733.5 | 0 | 733.5 |
| | 2020 | 5,008.92 | 2,014.73 | 2,047.87 | 9,071.52 | 268.05 | 9,339.54 |
| | 2021 | 845.8 | 64.7 | 283.8 | 1,194.30 | 16.9 | 277 |
| | 2021 | 363 | 100.9 | | | | 539.7 |
| | | | | 57.3 | 521.2 | 18.5 | |
| | 2023 | 160.2 | 0 | 0 | 160.2 | 1 | 161.2 |
| | 2024 | 8.2 | 0 | 0 | 8.2 | 0 | 8.2 |
| | 2025 | 60 | 0 | 0 | 60 | 0 | 60 |
| | 2026 | 1,309.26 | 523.53 | 797.5 | 2,630.29 | 123.93 | 2,754.22 |
| | 2027 | 158.5 | 0 | 15.5 | 174 | 2.6 | 176.6 |
| | 2031 | 166.7 | 54.01 | 0 | 220.71 | 0 | 220.71 |
| | 2032 | 71.96 | 226.46 | 0 | 298.42 | 0 | 298.42 |
| North Platte | | - | | - | - | - | |
| | 2019 | 89.3 | 208 | 0 | 297.3 | 0 | 297.3 |
| | 2020 | 949.6 | 2,370.16 | 229.8 | 3,549.56 | 5.3 | 3,554.86 |
| | 2021 | 73 | 0 | 0 | 73 | 0 | 73 |
| | | | | | 152.4 | | 152.4 |
| | 2022 | 0 | 129.3 | 23.1 | | 0 | |
| | 2023 | 0 | 60.3 | 0 | 60.3 | 0 | 60.3 |
| | 2024 | 155.9 | 92.91 | 0 | 248.81 | 0 | 248.81 |
| | 2025 | 0 | 17.4 | 0 | 17.4 | 0 | 17.4 |
| | 2026 | 356.23 | 48.65 | 0 | 404.88 | 0 | 404.88 |
| | 2027 | 258.6 | 0 | 0 | 258.6 | 9.2 | 267.8 |
| | 2028 | 133.2 | 37.98 | 22 | 193.18 | 4.6 | 197.78 |
| | 2030 | 16.12 | 32.3 | 0 | 48.42 | 0 | 48.42 |
| | 2031 | 46.58 | 86.91 | 0 | 133.49 | 0 | 133.49 |
| | 2032 | 16.21 | 124.06 | 0 | 140.27 | 0 | 140.27 |
| South Platte | | | | | | | |
| Coutin natte | 2031 | 15.8 | 0 | 0 | 15.8 | 0 | 15.8 |
| | 2032 | 126.5 | 0 | 0 | 126.5 | 30.23 | 156.73 |
| Tri Dooin | 2032 | 120.5 | U | U | 120.5 | 30.∠3 | 130.73 |
| Tri-Basin | 2022 | 0.40.0 | 0 | 0 | 040.0 | 24.0 | 070.1 |
| | 2020 | 948.3 | 0 | 0 | 948.3 | 24.8 | 973.1 |
| | 2021 | 306 | 0 | 0 | 306 | 19.7 | 325.7 |
| | 2026 | 230.93 | 0 | 0 | 230.93 | 5.2 | 236.13 |
| | 2027 | 281.06 | 0 | 0 | 281.06 | 17.86 | 298.92 |
| Twin Platte | | | | | | | |
| | 2019 | 0 | 58.8 | 0 | 588 | 0 | 58.8 |
| | 2020 | 0 | 100 | 126.7 | 226.7 | 0 | 226.7 |
| | 2021 | 0 | 85.83 | 199.87 | 285.7 | 0 | 285.7 |
| | 2022 | 40.8 | 0 | 0 | 40.8 | 0.7 | 41.5 |
| | 2023 | 14.6 | 0 | 0 | 14.6 | 0 | 14.6 |
| | 2026 | 226.94 | 0 | 0 | 226.94 | 0 | 226.94 |
| | 2028 | 74.94 | 0 | 0 | 74.94 | 0 | 74.94 |
| | 2020 | / 4.74 | U | U | / 4.74 | U | / 4.74 |
| | | | | | | | |

Table 4: CURRENT CONTRACT ACRES DUE TO EXPIRE BY NATURAL RESOURCES DISTRICT BY YEAR

| NATURAL RESOURCES DISTRICT | YEAR | GROUNDWATER ACRES | SURFACE WATER ACRES | COMMINGLED ACRES | TOTAL IRRIGATED ACRES | DRYLAND ACRES | TOTAL ACRES |
|----------------------------------|------|----------------------|---------------------------|---------------------|-----------------------------|------------------|----------------|
| Upper | | | | | | | |
| Republican | | | | | | | |
| | 2019 | 367.6 | 0 | 0 | 367.6 | 11.6 | 379.2 |
| | 2020 | 7,551.53 | 0 | 149.8 | 7,701.33 | 387.48 | 8,088.81 |
| | 2021 | 732.7 | 0 | 0 | 732.7 | 72.3 | 805 |
| | 2022 | 129.6 | 0 | 0 | 129.6 | 0 | 129.6 |
| | 2023 | 533.3 | 0 | 0 | 533.3 | 36.2 | 569.5 |
| | 2026 | 134.13 | 0 | 0 | 134.13 | 0 | 134.13 |
| | 2027 | 63.7 | 0 | 0 | 63.7 | 0 | 63.7 |

ANNUAL WATER SAVINGS

The Nebraska Department of Natural Resources analyzed 481 contracts and the 42,191.51 irrigated acres that were fully enrolled into the program as of September 30, 2018, to determine the total savings in water, based on consumptive use as shown in Table 5. Acres that are irrigated by both groundwater and surface water are described as commingled acres when discussed in this report. It is important to remember that in the program areas, groundwater is hydrologically connected to streams. This means that underground flow of water is a significant source of base flow in Nebraska streams. Therefore, reducing the withdrawal and subsequent consumption of groundwater for irrigation should result in improved stream flow.

Consumptive use calculations for all acres were derived from calculations provided by Derrel Martin, Professor of Biological Systems Engineering at the University of Nebraska. Appendix C identifies the range of the average irrigation requirement to irrigate a full yield corn crop across the state of Nebraska and Appendix D identifies the net average corn crop irrigation requirement (CIR) by county that was developed for the program. The net CIR is the amount of irrigation water consumed when water is applied at a rate that meets the full crop demand.

The location of the land under each of the contracts was analyzed against the net CIR map to determine an average net CIR to be applied in the calculation. The average net CIR was then multiplied by the acres under each individual contract to determine the total savings in consumptive use that resulted from not applying irrigation water. Table 5 indicates the savings that would occur if the full crop irrigation requirement was met. For the purpose of these estimates of consumptive use savings of irrigation water, it is assumed that for those acres irrigated from groundwater (which includes acres identified as commingled) the full irrigation requirement would be met. Therefore, the amounts in Table 5 for groundwater irrigated acres and for commingled acres are the actual reported savings with the exceptions described in the paragraphs following Table 5.

Table 5: CONSUMPTIVE USE SAVINGS FOR 2018 BY RESOURCES AREA

| | Republican Resources Area | Platte Basin Above Lake McConaughy Resources Area | Platte Basin Below Lake McConaughy Resources Area | Totals |
|---|------------------------------|--|--|-----------|
| Number of Contracts with: | | | | |
| Groundwater Acres* | 257 | 23 | 26 | 306 |
| Commingled Acres* | 55 | 6 | 7 | 68 |
| Surface Water Acres* | 66 | 63 | 9 | 138 |
| Number of Acres: | | | | |
| Groundwater Only | 26,652.02 | 2,094.74 | 1,246.29 | 29,993.05 |
| Commingled | 4,152.02 | 274.9 | 461.07 | 4,887.99 |
| Surface Water | 4,033.62 | 3,358.41 | 318.44 | 7,710.47 |
| Consumptive Use Savings Shown in Acre-feet: | | | | |
| Groundwater Only | 26,771 | 2,435 | 1,221 | 30,427 |
| Commingled | 4,134 | 67 | 465 | 4,666 |
| Surface Water | 3,964 | 3,937 | 321 | 8,222 |
| | | | | 43,315 |

^{*}Some contracts contain combinations of groundwater parcels, surface water parcels and commingled parcels. This table counts each type of parcel. That is why it appears there are more contracts here than are shown in Table 2. The actual number of contracts is shown in Table 2.

For those acres served only by surface water, further analysis is provided. As indicted above, commingled acres are treated as groundwater acres for the purpose of computing water savings. Due to the amount of time it takes to finalize the records of diversion for the irrigation season, the actual amount of water saved for lands served solely by surface water will be reported one year after the irrigation season. Therefore, this report will include the savings calculated for the 2016 irrigation season for acres irrigated only from surface water.

Although Table 5 indicates the consumptive use savings of lands served solely by surface water, the assumption for the figures presented are based on the lands receiving a supply of water sufficient to meet the full crop irrigation requirement and no other use being made of the water saved. Surface water appropriations (water rights) in Nebraska are statutorily based on the principle that "first in time is first in right". This means that the older surface water rights are to receive water before newer water rights can be satisfied during times of shortage. The date of the water appropriation is called the priority date and administering water rights in order of priority results in older rights getting their water before the newer rights when stream flow is in short supply. Tables 6 through 9 summarize the accounting made for the different areas in the state, based upon the available stream flow and the methods used across the state for protecting the water saved under the contracts. The accounting methods used are customized to reflect legal considerations, physical features, and partnership agreements that differ between river basins.

For those lands that are served from a natural flow appropriation only (directly from a natural stream and not served from reservoir storage water), the Department of Natural Resources required the landowner (and the appropriator of record if not the landowner) to file a temporary transfer to change the consumptive use portion of the appropriation attached to the contracted lands to an appropriation for instream use. A summary of the transfers is shown in Table 6. The

Department then protects the water in the stream from other diversions as long as such appropriation is in priority as compared to other appropriations.

In determining the amounts that could be transferred to the instream appropriations, the Department used the CIR calculations discussed above, but distributed them throughout the irrigation season. The non-consumptive use portion of the appropriation was allowed to be diverted by canals for use as carriage water in the canals, but could not be used for irrigation. For other types of surface water diversion facilities, such as pumps, the non-consumptive use portion of the appropriation cannot be diverted by the contractor and remains in the stream where it may be diverted by other downstream users. The Department required these conditions to alleviate harm to other users.

Table 6 describes the amount of water that is protected in the river on the basis of priority of appropriation for those lands under contract that are served by natural flow surface water.

Table 6: STREAM AUGMENTATION PERMITS FOR 2017 BY RESOURCES AREA

| | NUMBER OF | INSTREAM FLOW AMOUNTS* | | |
|-------------------------------|-----------|------------------------|------|--------|
| BASIN | TRANSFERS | June | July | August |
| Platte Basin Above McConaughy | 2 | 0.25 | .55 | 0.46 |
| Platte Basin Below McConaughy | 3 | 0.14 | 0.67 | 0.28 |
| Republican River Basin | 37 | 3.29 | 7.27 | 4.46 |

^{*}In Cubic Feet Per Second

As a comparison, the Department used the same method for determining consumptive use described above for the contracts that required transfers to determine the amount of savings that occurred. However, no consumptive use savings will be counted when the appropriations are out of priority for the majority of the season (greater than 50 percent of the time), or when the lands under the contracts are also irrigated from groundwater. (The savings for commingled lands is shown in Table 3.) Tables 5, 6, and 7 describe the calculated consumptive use saved because of the CREP contracts for the three resource areas for those lands under contract that are served only by natural flow surface water appropriations and where transfers were required. Three contractors included more acres in the transfers than were contracted for in CREP. The savings for those acres were not included in the calculations summarized in Tables 5, 6, and 7.

Table 7: ANALYSIS OF WATER SAVED IN 2017 UNDER CREP CONTRACTS HAVING LANDS SERVED ONLY FROM SURFACE WATER NATURAL FLOW PERMITS

| PLATTE BASIN ABOVE McCONAUGHY | | | | | | | |
|---|----------------|------------------------|--------------------------|------------|----------------------|--|--|
| Transfer Water Use No. Right Priority Reach Contract No. In Acre-feet | | | | | | | |
| T-1209 RNWL-5972 | D-781 D-785 | 9/7/1893 12/27/1893 | Blue Creek Blue Creek | 80 1031 | Commingled* 67.24 | | |
| | Total | | | | | | |

^{*}Savings for commingled acres are not computed here, rather are computed with the groundwater acres.

Table 8: ANALYSIS OF WATER SAVED IN 2017 UNDER CREP CONTRACTS HAVING LANDS SERVED ONLY FROM SURFACE WATER NATURAL FLOW PERMITS

| | PLATTE BASIN BELOW McCONAUGHY | | | | | | | |
|------------------------------|-------------------------------|-------------------------------------|--|--------------------|------------------------------------|--|--|--|
| Transfer No. | Water Right | Priority | Reach | Contract No. | Consumptive Use In Acre-feet | | | |
| T-1244 T-1267 NEX-6167 | D-662 A-5636 A-15659AR | 5/22/1894 10/9/1953 6/19/1980 | North Platte Platte River Platte River | 398 648 1044 | 14.70 Commingled* 42.85 | | | |
| | Total | | | | | | | |

^{*}Savings for commingled acres not computed here are computed with the groundwater acres.

Table 9: ANALYSIS OF WATER SAVED IN 2017 UNDER CREP CONTRACTS HAVING LANDS SERVED ONLY FROM SURFACE WATER NATURAL FLOW PERMITS

| REPUBLICAN RIVER BASIN | | | | | | | | |
|------------------------|----------|------------|-------------------------------|-----------|-----------------|--|--|--|
| | | | | | Consumptive | | | |
| Transfer | Water | | | Contract | Use | | | |
| No. | Right | Priority | Reach | No. | In Acre-feet | | | |
| T-1210 | D-65AR | 9/24/1894 | Above Swanson | 603 | Commingled* | | | |
| T-1211 | A-6629 | 8/20/1954 | Above Swanson | 603 | Commingled* | | | |
| T-1212 | A-2318 | 4/17/1933 | Below Harlan Above Guide Rock | 385 | 71.89 | | | |
| T-1213 | A-3558 | 3/11/1942 | Below Harlan Above Guide Rock | 385 | | | | |
| T-1214 | A-12486A | 1/19/1972 | Below Harlan Above Guide Rock | 385 | | | | |
| T-1215 | A-12486B | 1/19/1972 | Below Harlan Above Guide Rock | 385 | Out of Priority | | | |
| T-1218 | A-9878 | 1/4/1961 | Below Cambridge Above Harlan | 106 | Commingled* | | | |
| T-1219 | A-10447 | 9/23/1964 | Below Cambridge Above Harlan | 101 | Commingled* | | | |
| T-1220 | A-6054 | 3/11/1954 | Frenchman | 379 | Commingled* | | | |
| T-1221 | A-1285 | 4/28/1913 | Frenchman | 457 | Commingled* | | | |
| T-1223 | A-6427 | 7/16/1954 | Above Swanson | 508 | Commingled* | | | |
| T-1224 | D-10AR | 12/19/1893 | Frenchman | 356 | 22.75 | | | |
| T-1225 | A-1674 | 07/03/1922 | Frenchman | 356 | 51.01 | | | |
| T-1231 & T-1232 | A-10852 | 5/20/1966 | Below Harlan Above Guide Rock | 282 & 284 | Commingled* | | | |
| T-1233 | A-16681 | 7/5/1988 | Below Harlan Above Guide Rock | 283 | Commingled* | | | |
| T-1234 | D-18 | 7/28/1894 | Frenchman | 353 | Commingled* | | | |
| T-1235 | A-3477R | 07/31/1941 | Frenchman | 353 | Commingled* | | | |
| T-1236 | A-3216 | 07/25/1940 | Below Harlan Above Guide Rock | 256 | Commingled* | | | |
| T-1237 | A-4475 | 05/28/1949 | Below Harlan Above Guide Rock | 256 | Commingled* | | | |
| T-1238 | A-14166 | 04/07/1976 | Below Harlan Above Guide Rock | 256 | Commingled* | | | |
| T-1242 | A-16956 | 3/21/1990 | Below Harlan Above Guide Rock | 29 | Commingled* | | | |
| T-1246 | A-11139 | 4/18/1989 | Below Cambridge Above Harlan | 285 | Commingled* | | | |
| T-1247 | A-3082 | 1/20/1940 | Above Bartley | 630 | 32.02 | | | |
| T-1248 | A-5406 | 7/23/1953 | Below Harlan Above Guide Rock | 623 | Commingled* | | | |
| | A-5406 | 7/23/1953 | Below Harlan Above Guide Rock | 627 | Out of Priority | | | |
| T-1249 | A-5426 | 07/29/1953 | Below Harlan Above Guide Rock | 627 | - | | | |
| T-1250 | A-17221 | 09/04/1992 | Below Harlan Above Guide Rock | 627 | - | | | |
| T-1251 | A-17072 | 5/13/1991 | Below Harlan Above Guide Rock | 318 | Commingled* | | | |
| T-1256 | A-14734R | 12/27/1976 | Below Harlan Above Guide Rock | 608 | Out of Priority | | | |
| T-1257 | A-6577 | 8/10/1954 | Above Culbertson | 665 | Commingled* | | | |
| NEX-1958 | A-3287 | 10/09/1940 | Below Swanson Above Harlan | 786 | Commingled* | | | |
| NEX-1959 | A-10127 | 12/04/1962 | Below Swanson Above Harlan | 786 | Commingled* | | | |
| NEX-1960 | A-3835A | 05/19/1945 | Below Swanson Above Harlan | 786 | Commingled* | | | |
| NEX-1961 | A-3835B | 05/19/1945 | Below Swanson Above Harlan | 786 | Commingled* | | | |
| RNWL-5925 | A-17073 | 5/13/1991 | Below Harlan Above Guide Rock | 1018 | Out of Priority | | | |
| NEX-5803 | A-5173 | 2/18/1953 | Below Swanson Above Harlan | 962 | 35.18 | | | |
| RNWL-5802 | A-10803 | 3/16/1966 | Below Swanson Above Harlan | 962 | 75.78 | | | |
| | | | | Total | 288.63 | | | |

^{*}Savings for commingled acres are computed with the groundwater acres.

In the Republican River Basin, for new contracts where lands are served both from a natural flow appropriation (usually held in the name of an irrigation district) and from a storage use appropriation held in the name of the U.S. Bureau of Reclamation (USBR), the Department did not require a temporary transfer to an instream augmentation permit. Rather, an accounting method was agreed upon whereby the water that is not diverted from the reservoir for use on lands under the contracts is accounted for as being saved in the reservoir until such time as the total reservoir contents reach a target level determined by the Nebraska Game and Parks Commission to maintain the fishery. A copy of the document explaining the calculations is located in Appendix I. If the target level is reached, the account is reset at zero. The target level was reached in 2017.

However, for renewal contracts, temporary transfer applications are required in order to protect the water rights.

Likewise, in the Platte River Basin, for lands served from a storage use appropriation from Lake McConaughy held in the name of The Central Nebraska Public Power and Irrigation District or Nebraska Public Power District, there is an agreement for accounting in the reservoir for the water not consumed by the contracted lands. The agreement describes how the calculations are to be made and includes a target level, that when reached, resets any water savings in the reservoir to zero. A copy of the agreement is located in Appendix J. There was no savings accounted for in Lake McConaughy for the 2017 season as the reservoir remained above the target level throughout the year.

For the Districts in the North Platte Basin that are served with storage water from reservoirs located in Wyoming, the amount of water saved is calculated the same as for groundwater, except that if a canal does not supply sufficient water to satisfy the net CIR, a percentage factor is applied based on the percent of CIR delivered. In 2017 the districts supplied a sufficient amount of water to satisfy a full CIR from storage releases.

Table 10: ANALYSIS OF WATER SAVED IN 2017 UNDER CREP CONTRACTS HAVING LANDS SERVED BY SURFACE WATER ONLY IN THE AREA SERVED BY RESERVOIRS LOCATED IN WYOMING

| Platte River Basin Irrigation District | Number of Contracts | Number of Acres | Consumptive Use In Acre-feet |
|---|------------------------|--------------------|------------------------------------|
| Bridgeport Irrigation District | 6 | 158.4 | 184.8 |
| Farmers Irrigation District | 7 | 61 | 71.16 |
| Gering-Fort Laramie Irrigation District | 6 | 179.26 | 209.13 |
| Northport Irrigation District | 9 | 331.32 | 386.54 |
| Pathfinder Irrigation District | 32 | 2,046.53 | 2,387.62 |
| Total | 60 | 2,776.39 | 3,239.25 |

Table 11: Summary Of Water Saved Under CREP Contracts For Lands Served ONLY By Surface Water As Of September 30, 2017

| | Consumptive Use |
|------------------------------------|-----------------|
| Basin | in Acre-feet |
| Platte River above McConaughy | 67.24 |
| Platte River below McConaughy | 57.55 |
| Republican River | 288.63 |
| Storage in Republican Reservoirs | 0.00 |
| Storage Water in McConaughy | 0.00 |
| Lands served by Wyoming Reservoirs | 3,239.25 |
| Total | 3,652.67 |

As mentioned earlier in this report, the requisite surface water information is not available by the deadline for submitting the annual performance report for this CREP program. Therefore, the following table is created to combine the 2017 groundwater and 2017 surface water consumptive use savings attributable to the program. Taking all the above information regarding the amount of water saved in 2017 from CREP contracts for lands served solely by surface water, and taking the amount of savings shown in the 2017 CREP report for lands served solely by groundwater or served both by groundwater and surface water (commingled), gives the total water savings of water for 2017 as shown in Table 12.

Table 12: CONSUMPTIVE USE SAVINGS FOR 2017 BY RESOURCES AREA

| | Republican Resources Area | Platte Basin Above Lake McConaughy Resources Area | Platte Basin Below Lake McConaughy Resources Area | Totals |
|---------------------------|------------------------------|--|--|-----------|
| Number of Contracts with: | | | | |
| Groundwater Acres | 254 | 23 | 26 | 303 |
| Commingled Acres | 58 | 7 | 7 | 72 |
| Surface Water Acres | 72 | 80 | 10 | 162 |
| Number of Acres: | | | | |
| Groundwater Only | 26,095.43 | 2,439.59 | 1,180.36 | 29,363.92 |
| Commingled | 4,138.02 | 323.52 | 461.07 | 4,873.99 |
| Surface Water | 3,830.81 | 3,847.11 | 318.44 | 7,379.54 |
| Consumptive Use Savings | | | | |
| Shown in Acre-feet: | | | | |
| Groundwater Only | 26,781.46 | 2,583.67 | 1,159.34 | 30,524.47 |
| Commingled | 4,149.23 | 362.13 | 469.55 | 4,980.91 |
| Surface Water 288.63 | | 3.306.49 | 57.55 | 3,652.67 |
| Subtotal by Area | 31,219.32 | 6,252.29 | 1,686.44 | _ |
| | Total Water Sa | avings in Acre-Feet fo | or CREP in 2017 | 39,158.05 |

CONTRACT MONITORING

The Department of Natural Resources and the local natural resources districts cooperated in a monitoring program to assure non-use of water under contract. This monitoring is in addition to monitoring done by the FSA under their CREP requirements. Ten percent of all contracts having surface water appropriations, and ten percent of all contracts with lands served by groundwater were reviewed. The Department's review consisted of field investigations to determine whether lands had been irrigated and whether it was planted to a cover crop. The natural resources districts reported on whether there was any use of water from the wells included under the water use contracts.

WATER QUALITY SAVINGS

One of the goals of the program is to improve surface and groundwater quality by reducing the amount of atrazine, nitrogen and phosphorous applied to the irrigated property. Under the terms of the program, lands included under contract must be replanted to native grasses and, therefore, would not be fertilized. The average amounts of applications associated with each of the three are: (1) atrazine is 1.3 pounds per acre applied; (2) nitrogen is 200 pounds per acre, and (3) phosphorous is 20 pounds per acre. Therefore, Table 13 has been compiled to show the

amount of chemicals that likely would have been applied to the contracted acres, had they remained as irrigated cropland.

Table 13: Water Quality Monitoring

| Year | Platte Basin | Platte Basin | | |
|--|--------------|---------------------|------------------------|------------------------|
| Acres | Above Lake | Below Lake | Republican | |
| Chemical | McConaughy | McConaughy | Basin | TOTALS |
| 2005 | <u> </u> | , <u> </u> | | |
| Acres (Based upon Sign Ups) | 9,908.20 | 3,089.20 | 39,304.87 | 52,302.27 |
| Lbs of Atrazine (@1.3 lb per acre) | 12,880.66 | 4,015.96 | 51,096.33 | 67,992.95 |
| Lbs of Nitrogen (@ 200 lb per acre) | 1,981,640 | 617,840 | 7,860,974 | 10,460,454 |
| Lbs of Phosphorous (@ 20 lb per acre) | 198,164 | 61,784 | 786,097.40 | 1,046,045 |
| 2006 | | | | |
| Acres (Based upon Sign Ups) | 10,302.80 | 3,820.90 | 39,220.69 | 53,344.39 |
| Lbs of Atrazine (@ 1.3 lb per acre) | 13,393.64 | 4,967.17 | 50,986.897 | 69,347.707 |
| Lbs of Nitrogen (@ 200 lb per acre) | 2,060,560 | 764,180 | 7,844,138 | 10,668,878 |
| Lbs of Phosphorous (@ 20 lb per acre) | 206,056 | 76,418 | 784,414 | 1,066,888 |
| 2007 | | | | |
| Acres (Based upon Final Contracts) | 6,747.90 | 2,222.37 | 39,539.79 | 48,510.06 |
| Lbs of Atrazine (@ 1.3 lb per acre) | 8,772.27 | 2,889.081 | 51,401.727 | 63,063.078 |
| Lbs of Nitrogen (@) 200 lb per acre | 1,349,580 | 444,474 | 7,907,958 | 9,702,012 |
| Lbs of Phosphorous @ (20 lb per acre) | 134,958 | 44,447 | 790,796 | 970,201 |
| 2008 | | 1 | | |
| Acres (Based upon Final Contracts) | 6,800.60 | 2,028.20 | 39,946.08 | 48,774.88 |
| Lbs of Atrazine (@ 1.3 lb per acre) | 8,840.78 | 2,636.66 | 51,929.904 | 63,407.344 |
| Lbs of Nitrogen (@ 200 lb per acre) | 1,360,120 | 405,640 | 7,989,216 | 9,754,976 |
| Lbs of Phosphorous (@ 20 lb per acre) | 136,012 | 40,564 | 798,922 | 975,498 |
| 2009 | | | 2277 | 1771701 |
| Acres (Based upon Final Contracts) | 6,927.9 | 2,035.8 | 38,753.56 | 47,717.26 |
| Lbs of Atrazine (@ 1.3 lb per acre) | 9,006.27 | 2,646.54 | 50,379.63 | 62,032.44 |
| Lbs of Nitrogen (@ 200 lb per acre) | 1,385,580 | 407,150 | 7,750,712 | 9,543,452 |
| Lbs of Phosphorous (@ 20 lb per acre) | 138,558 | 40,715 | 775,071 | 954,345 |
| 2010 | 7,000 5 | 0.047.5 | 00.764.00 | 47.041.40 |
| Acres (Based upon Final Contracts) | 7,029.5 | 2,047.5 | 38,764.38 | 47,841.48 |
| Lbs of Atrazine (@ 1.3 lb per acre) | 9,138.35 | 2,661.75 | 50,393.69 | 62,193.79 |
| Lbs of Nitrogen (@ 200 lb per acre) | 1,393,760 | 470,160 | 8,045,156 | 9,909,076 |
| Lbs of Phosphorous (@ 20 lb per acre) | 139,376 | 47,016 | 804,516 | 990,908 |
| 2011 | 6,930.5 | 0.011.0 | 20.060.50 | 47.010.00 |
| Acres (Based upon Final Contracts) | 9,009.65 | 2,211.3 2,874.69 | 38,068.52 | 47,210.32 |
| Lbs of Atrazine (@ 1.3 lb per acre) Lbs of Nitrogen (@ 200 lb per acre) | 1,386,100 | 2,874.69 442,260 | 49,489.08 7,613,704 | 61,373.42 9,442,064 |
| Lbs of Phosphorous (@ 20 lb per acre) | 138,610 | 44,226 | 7,613,704 | 9,442,004 |
| 2012 | 130,010 | 44,220 | 701,370 | 944,200 |
| Acres (Based upon Final Contracts) | 7,034.00 | 2,222.10 | 37,006.12 | 46,262.22 |
| Lbs of Atrazine (@ 1.3 lb per acre) | 9,144.20 | 2,888.73 | 48,107.96 | 60,140.89 |
| Lbs of Nitrogen (@ 200 lb per acre) | 1,406,800 | 444,420 | 7,401,200 | 9,252,444 |
| Lbs of Phosphorous (@ 20 lb per acre) | 140,680 | 44,442 | 7,401,200 | 925,244 |
| 2013 | 140,000 | 77,772 | 770,120 | 720,274 |
| Acres (Based upon Final Contracts) | 7,046.50 | 2,222.10 | 37,367.30 | 46,636.60 |
| Lbs of Atrazine (@ 1.3 lb per acre) | 9,160.45 | 2,888.73 | 48,577.49 | 60,627.58 |
| Lbs of Nitrogen (@ 200 lb per acre) | 1,409,300 | 444,420 | 7,473,460 | 9,327,320 |
| Lbs of Phosphorous (@ 20 lb per acre) | 14,930 | 44,442 | 747,346 | 932,732 |

| Year | Platte Basin | Platte Basin | | |
|---------------------------------------|--------------|--------------|------------|-----------|
| Acres | Above Lake | Below Lake | Republican | |
| Chemical | McConaughy | McConaughy | Basin | TOTALS |
| 2014 | | | | |
| Acres (Based upon Final Contracts) | 7,052.00 | 2,237.40 | 37,137.60 | 46,427.00 |
| Lbs of Atrazine (@ 1.3 lb per acre) | 9,167.60 | 2,908.62 | 48,278.88 | 60,355.10 |
| Lbs of Nitrogen (@ 200 lb per acre) | 1,410,400 | 447,480 | 7,427,520 | 9,285,400 |
| Lbs of Phosphorous (@ 20 lb per acre) | 141,040 | 44,748 | 742,752 | 928,540 |
| 2015 | | | | |
| Acres (Based upon Sign Ups) | 7,043.13 | 2,269.3 | 35,587.31 | 44,899.74 |
| Lbs of Atrazine (@1.3 lb per acre) | 9,156 | 2,951 | 46,263 | 58,370 |
| Lbs of Nitrogen (@ 200 lb per acre) | 1,408,626 | 454,000 | 7,117,462 | 8,980,088 |
| Lbs of Phosphorous (@ 20 lb per acre) | 140,863 | 45,400 | 711,746 | 898,009 |
| 2016 | | | | |
| Acres (Based upon Final Contracts) | 6,289.23 | 2,131.44 | 36,553.03 | 44,973.7 |
| Lbs of Atrazine (@ 1.3 lb per acre) | 8176 | 2,771 | 47,519 | 58,465 |
| Lbs of Nitrogen (@ 200 lb per acre) | 1,257,846 | 426,288 | 7,311,061 | 8,994,740 |
| Lbs of Phosphorous (@ 20 lb per acre) | 125,785 | 42,629 | 731,106 | 899,474 |
| 2017 | | | | |
| Acres (Based upon Final Contracts) | 5,612.42 | 1,960.57 | 35,419.34 | 42.992.33 |
| Lbs of Atrazine (@ 1.3 lb per acre) | 7296 | 2549 | 46,045 | 55,890 |
| Lbs of Nitrogen (@ 200 lb per acre) | 1,122,484 | 392,114 | 7,083,868 | 8,598,466 |
| Lbs of Phosphorous (@ 20 lb per acre) | 112,248 | 39,211 | 708,387 | 859,846 |
| 2018 | | | | |
| Acres (Based upon Final Contracts) | 5,747.21 | 2,026.5 | 36,234.18 | 44,007.89 |
| Lbs of Atrazine (@1.3 lb per acre) | 7,471 | 2,634 | 47,104 | 57,209 |
| Lbs of Nitrogen (@200 lb per acre) | 1,149,442 | 405,300 | 7,246,836 | 8,801,578 |
| Lbs of Phosphorous(@ 20 lb per acre | 114,944 | 40,530 | 724,684 | 880,158 |

The 2007 acreage was used for both 2005 and 2006 for purposes of the total accumulation.*

REDUCTION OF ENERGY CONSUMPTION

Another goal of the Nebraska Platte-Republican CREP was to reduce the total consumption of fossil fuels by 350,000 gallons and electricity use by 10 million kilowatt hours. The Nebraska Department of Energy's website includes a table showing irrigation pumps in Nebraska by Fuel for 2015. (All previous years are based upon the 2008 table information which showed that 54 percent of all irrigation pumps are powered by electricity.) The 2015 table indicates that approximately 55 percent of all irrigation pumps are powered by electricity, and 45 percent are powered by fossil fuels. Nebraska Public Power District, one of the Nebraska Platte/Republican CREP partners, provided a spreadsheet created as part of the 2001 Report – "Estimated Irrigation Costs" by Roger Selley, University of Nebraska at Lincoln.

Using this spreadsheet and with the assumptions that the distribution system is a 135-acre center pivot pumping 800 gallons per minute and applying 9.5 acre-inches per acre with a lift of 100 feet at 60 percent efficiency, the annual electric usage is 45,966 kilowatt hours, and fossil fuels (diesel, propane and gasoline) average 4,600 gallons. The formulas used below are (electric consumption = acres x .55 x (46,000 kilowatt hours/135 acres)) and (fossil fuel consumption = acres x .44 x (4,600 gallons/135 acres)).

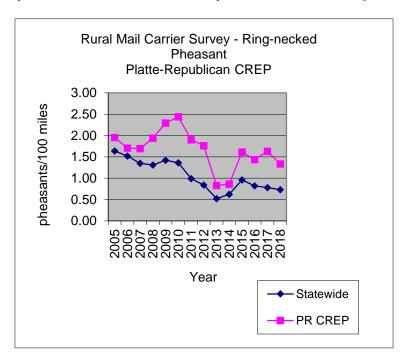
Table 14: Estimated Savings on Electricity and Fossil Fuels

| Platte Basin Above Lake Republican Rep | Table 14: Estimated Savings on Electricity and Fossil Fuels | | | | | | | |
|--|---|--------------|--------------|------------|-------------|--|--|--|
| Energy Type | Year | Platte Basin | Platte Basin | | | | | |
| Acres (Based upon Sign Ups) | Acres | Above Lake | Below Lake | Republican | | | | |
| Acres (Based upon Sign Ups) | | McConaughy | McConaughy | Basin | TOTALS | | | |
| Kilowatts Saved (kilowatt hours) | 2005 | | | | | | | |
| Fossil Fuels Saved (gallons) | Acres (Based upon Sign Ups) | 9,908.20 | 3,089.20 | 39,304.87 | 52,302.27 | | | |
| Acres (Based upon Sign Ups) | Kilowatts Saved (kilowatt hours) | 1,824,496 | 568,845 | 7,237,599 | 9,630.940 | | | |
| Acres (Based upon Final Contracts) | Fossil Fuels Saved (gallons) | 154,962 | 48,315 | 614,728 | 818,005 | | | |
| Kilowatts Saved (kilowatt hours) 1,897,158 703,580 7,222,098 9,822,836 7,0007 8,0007 161,135 59,759 613,411 834,305 2007 8,0007 | 2006 | | | | | | | |
| Fossil Fuels Saved (gallons) | Acres (Based upon Sign Ups) | 10,302.80 | 3,820.90 | 39,220.69 | 53,344.39 | | | |
| Fossil Fuels Saved (gallons) | Kilowatts Saved (kilowatt hours) | 1,897,158 | 703,580 | 7,222,098 | 9,822,836 | | | |
| Acres (Based upon Final Contracts) | Fossil Fuels Saved (gallons) | | | 613,411 | 834,305 | | | |
| Rilowatts Saved (kilowatt hours) | | | | | | | | |
| Rilowatts Saved (kilowatt hours) | Acres (Based upon Final Contracts) | 6,747.90 | 2,222.37 | 39,539.79 | 48,510.06 | | | |
| Fossil Fuels Saved (gallons) | | | | | | | | |
| Acres (Based upon Final Contracts) | | | - | | | | | |
| Acres (Based upon Final Contracts) | | • | · | · | | | | |
| Rilowatts Saved (kilowatt hours) 1,252,262 373,473 7,355,671 8,981,406 | | 6.800.60 | 2.028.20 | 39.946.08 | 48.774.88 | | | |
| Continue | | | | | | | | |
| Acres (Based upon Final Contracts) | | | | | | | | |
| Acres (Based upon Final Contracts) | | | | | , | | | |
| Kilowatts Saved (kilowatt hours) 1,275,704 374,872 7,136,081 8,786,657 765sil Fuels Saved (gallons) 108,352 31,840 606,106 746,298 2010 | | 6.927 9 | 2.035.80 | 38.753.56 | 47.717.26 | | | |
| Tossil Fuels Saved (gallons) | | • | | | | | | |
| Acres (Based upon Final Contracts) | | | | | | | | |
| Acres (Based upon Final Contracts) | | | 0.,0.0 | 000,.00 | 7 . 0,2 2 0 | | | |
| Kilowatts Saved (kilowatt hours) | | 7 029 5 | 2 047 50 | 38 764 38 | 47 841 48 | | | |
| Fossil Fuels Saved (gallons) 109,941 32,023 606,275 748,239 | | | | | | | | |
| Acres (Based upon Final Contracts) | | | | | | | | |
| Acres (Based upon Final Contracts) | | 100,041 | 02,020 | 000,270 | 7-10,203 | | | |
| Kilowatts Saved (kilowatt hours) 1,275,209 406,881 7,004,592.18 8,686,682 Fossil Fuels Saved (gallons) 108,648 34,666 596,793 740,107 2012 Acres (Based upon Final Contracts) 7,034 2,222.10 37,006.12 46,262.22 Kilowatts Saved (kilowatt hours) 1,294,256 408,865.51 6,809,111.28 8,512,233 Fossil Fuels Saved (gallons) 110,238 34,825 579,967 725,030 2013 Acres (Based upon Final Contracts) 7,047 2,222.10 37,367.30 46,636.60 Kilowatts Saved (kilowatt hours) 1,296,556 408,866 6,875,583 8,581,134 Fossil Fuels Saved (gallons) 110,447 34,829 585,698 730,986 2014 Acres (Based upon Final Contracts) 7,052.00 2,237.40 37,137.60 46,427.00 Kilowatts Saved (kilowatt hours) 1,297,568 411,682 6,833,318 8,542,568 Fossil Fuels Saved (gallon)s 10,534 35,069 582,097 727,700 2015 Acres (Based upon Final Contracts) | | 6 930 5 | 2 211 30 | 38.068.52 | 47 210 32 | | | |
| Fossil Fuels Saved (gallons) 108,648 34,666 596,793 740,107 | | | | | | | | |
| 2012 | | | | | | | | |
| Acres (Based upon Final Contracts) Kilowatts Saved (kilowatt hours) Fossil Fuels Saved (gallons) Acres (Based upon Final Contracts) Kilowatts Saved (gallons) Acres (Based upon Final Contracts) Kilowatts Saved (kilowatt hours) Acres (Based upon Final Contracts) Fossil Fuels Saved (kilowatt hours) Fossil Fuels Saved (kilowatt hours) Fossil Fuels Saved (gallons) Acres (Based upon Final Contracts) Fossil Fuels Saved (gallons) Acres (Based upon Final Contracts) Fossil Fuels Saved (gallons) Acres (Based upon Final Contracts) Fossil Fuels Saved (kilowatt hours) Fossil Fuels Saved (gallon)s Acres (Based upon Final Contracts) Fossil Fuels Saved (gallon)s Acres (Based upon Final Contracts) Fossil Fuels Saved (kilowatt hours) Fossil Fuels Saved (gallon)s Acres (Based upon Final Contracts) Fossil Fuels Saved (gallon)s Acres (Based upon Final Contracts) Fossil Fuels Saved (kilowatt hours) Fossil Fuels Saved (kilowatt hours) Fossil Fuels Saved (gallon)s Acres (Based upon Final Contracts) Fossil Fuels Saved (kilowatt hours) Fossil Fuels Saved (gallon)s Acres (Based upon Final Contracts) Fossil Fuels Saved (kilowatt hours) Fossil Fu | | 100,040 | 04,000 | 0,00,7,00 | 740,107 | | | |
| Kilowatts Saved (kilowatt hours) 1,294,256 408,865.51 6,809,111.28 8,512,233 Fossil Fuels Saved (gallons) 110,238 34,825 579,967 725,030 2013 Acres (Based upon Final Contracts) 7,047 2,222.10 37,367.30 46,636.60 Kilowatts Saved (kilowatt hours) 1,296,556 408,866 6,875,583 8,581,134 Fossil Fuels Saved (gallons) 110,447 34,829 585,698 730,986 2014 Acres (Based upon Final Contracts) 7,052.00 2,237.40 37,137.60 46,427.00 Kilowatts Saved (kilowatt hours) 1,297,568 411,682 6,833,318 8,542,568 Fossil Fuels Saved (gallon)s 110,534 35,069 582,097 727,700 2015 Acres (Based upon Final Contracts) 7,043.13 2,269.3 35,587.31 44,899.74 Kilowatts Saved (kilowatt hours) 1,295,933 417,550 6,547,474 8,260,957 Fossil Fuels Saved (gallon)s 110,428 35,564 557,731 701,723 2016 Acres (Based upon Final Contracts) | | 7.034 | 2 222 10 | 37,006,12 | 46 262 22 | | | |
| Fossil Fuels Saved (gallons) | | | | | | | | |
| Acres (Based upon Final Contracts) | | | | | | | | |
| Acres (Based upon Final Contracts) Kilowatts Saved (kilowatt hours) Fossil Fuels Saved (gallons) Acres (Based upon Final Contracts) Fossil Fuels Saved (gallons) Acres (Based upon Final Contracts) Fossil Fuels Saved (kilowatt hours) Fossil Fuels Saved (gallon)s Acres (Based upon Final Contracts) Acres (Based upon Final Contracts) Fossil Fuels Saved (gallon)s Acres (Based upon Final Contracts) Fossil Fuels Saved (kilowatt hours) Fossil Fuels Saved (gallon)s Acres (Based upon Final Contracts) Acres (Based upon Final Contracts) Acres (Based upon Final Contracts) Fossil Fuels Saved (gallon)s Acres (Based upon Final Contracts) Acres (Based upon Final Contracts) Acres (Based upon Final Contracts) Fossil Fuels Saved (kilowatt hours) Fossil Fuels Saved (kilowatt hours) Acres (Based upon Final Contracts) Fossil Fuels Saved (gallon)s Acres (Based upon Final Contracts) Acres (Based upon Final Contracts) Fossil Fuels Saved (gallon)s Acres (Based upon Final Contracts) Fossil Fuels Saved (kilowatt hours) Acres (Based upon Final Contracts) Fossil Fuels Saved (kilowatt hours) Acres (Based upon Final Contracts) Fossil Fuels Saved (kilowatt hours) Acres (Based upon Final Contracts) Fossil Fuels Saved (kilowatt hours) Acres (Based upon Final Contracts) Acres (Based upon Final | | 110,200 | 04,020 | 075,507 | 720,000 | | | |
| Rilowatts Saved (kilowatt hours) | | 7.047 | 2 222 10 | 37 367 30 | 46.636.60 | | | |
| Fossil Fuels Saved (gallons) | | | | | | | | |
| Acres (Based upon Final Contracts) | | | | | | | | |
| Acres (Based upon Final Contracts) 7,052.00 2,237.40 37,137.60 46,427.00 Kilowatts Saved (kilowatt hours) 1,297,568 411,682 6,833,318 8,542,568 Fossil Fuels Saved (gallon)s 110,534 35,069 582,097 727,700 2015 Acres (Based upon Final Contracts) 7,043.13 2,269.3 35,587.31 44,899.74 Kilowatts Saved (kilowatt hours) 1,295,933 417,550 6,547,474 8,260,957 Fossil Fuels Saved (gallon)s 110,428 35,564 557,731 701,723 2016 Acres (Based upon Final Contracts) 6,289.23 2,131.44 36,553.03 44,973.7 Kilowatts Saved (kilowatt hours) 1,157,216 392,184 6,725,743 8,275,143 Fossil Fuels Saved (gallon)s 98,578 33,408 572,934 704,920 2017 Acres (Based upon Final Contracts) 5,612.42 1,960.57 35,419.34 42,992.33 Kilowatts Saved (kilowatt hours) 1,051,807 367,415 6,637,832 8,057,054 Fossil Fuels Saved (gallon)s 86,047 | | 110,447 | 34,029 | 303,090 | 730,900 | | | |
| Kilowatts Saved (kilowatt hours) 1,297,568 411,682 6,833,318 8,542,568 Fossil Fuels Saved (gallon)s 110,534 35,069 582,097 727,700 2015 Acres (Based upon Final Contracts) 7,043.13 2,269.3 35,587.31 44,899.74 Kilowatts Saved (kilowatt hours) 1,295,933 417,550 6,547,474 8,260,957 Fossil Fuels Saved (gallon)s 110,428 35,564 557,731 701,723 2016 2016 392,184 36,553.03 44,973.7 Kilowatts Saved (kilowatt hours) 1,157,216 392,184 6,725,743 8,275,143 Fossil Fuels Saved (gallon)s 98,578 33,408 572,934 704,920 2017 2017 367,415 6,637,832 8,057,054 Fossil Fuels Saved (kilowatt hours) 1,051,807 367,415 6,637,832 8,057,054 Fossil Fuels Saved (gallon)s 86,047 30,058 543,032 632,137 2018 57,47.21 2,026.5 36,234.18 44,007.89 Kilowatts Saved (kilowatt hours) 1,077,067 379,780 6,780,575 8,237,422 <td></td> <td>7.052.00</td> <td>2 227 40</td> <td>27 127 60</td> <td>46 427 00</td> | | 7.052.00 | 2 227 40 | 27 127 60 | 46 427 00 | | | |
| Fossil Fuels Saved (gallon)s 110,534 35,069 582,097 727,700 2015 Acres (Based upon Final Contracts) 7,043.13 2,269.3 35,587.31 44,899.74 Kilowatts Saved (kilowatt hours) 1,295,933 417,550 6,547,474 8,260,957 Fossil Fuels Saved (gallon)s 110,428 35,564 557,731 701,723 2016 Acres (Based upon Final Contracts) 6,289.23 2,131.44 36,553.03 44,973.7 Kilowatts Saved (kilowatt hours) 1,157,216 392,184 6,725,743 8,275,143 Fossil Fuels Saved (gallon)s 98,578 33,408 572,934 704,920 2017 Acres (Based upon Final Contracts) 5,612.42 1,960.57 35,419.34 42,992.33 Kilowatts Saved (kilowatt hours) 1,051,807 367,415 6,637,832 8,057,054 Fossil Fuels Saved (gallon)s 86,047 30,058 543,032 632,137 2018 Acres (Based upon Final Contracts) 5,747.21 2,026.5 36,234.18 44,007.89 Kilowatts Saved | | | | | | | | |
| 2015 Acres (Based upon Final Contracts) 7,043.13 2,269.3 35,587.31 44,899.74 Kilowatts Saved (kilowatt hours) 1,295,933 417,550 6,547,474 8,260,957 Fossil Fuels Saved (gallon)s 110,428 35,564 557,731 701,723 2016 | | | | | | | | |
| Acres (Based upon Final Contracts) 7,043.13 2,269.3 35,587.31 44,899.74 Kilowatts Saved (kilowatt hours) 1,295,933 417,550 6,547,474 8,260,957 Fossil Fuels Saved (gallon)s 110,428 35,564 557,731 701,723 2016 2016 36,553.03 44,973.7 Kilowatts Saved (kilowatt hours) 1,157,216 392,184 6,725,743 8,275,143 Fossil Fuels Saved (gallon)s 98,578 33,408 572,934 704,920 2017 Acres (Based upon Final Contracts) 5,612.42 1,960.57 35,419.34 42,992.33 Kilowatts Saved (kilowatt hours) 1,051,807 367,415 6,637,832 8,057,054 Fossil Fuels Saved (gallon)s 86,047 30,058 543,032 632,137 2018 Acres (Based upon Final Contracts) 5,747.21 2,026.5 36,234.18 44,007.89 Kilowatts Saved (kilowatt hours) 1,077,067 379,780 6,780,575 8,237,422 | | 110,334 | 33,009 | 302,097 | 727,700 | | | |
| Kilowatts Saved (kilowatt hours) 1,295,933 417,550 6,547,474 8,260,957 Fossil Fuels Saved (gallon)s 110,428 35,564 557,731 701,723 2016 2016 35,564 35,53.03 44,973.7 Kilowatts Saved (kilowatt hours) 1,157,216 392,184 6,725,743 8,275,143 Fossil Fuels Saved (gallon)s 98,578 33,408 572,934 704,920 2017 2017 2017 35,419.34 42,992.33 Kilowatts Saved (kilowatt hours) 1,051,807 367,415 6,637,832 8,057,054 Fossil Fuels Saved (gallon)s 86,047 30,058 543,032 632,137 2018 36,234.18 44,007.89 Kilowatts Saved (kilowatt hours) 1,077,067 379,780 6,780,575 8,237,422 | | 7 0/12 12 | 2 260 2 | 25 507 21 | // 200 7/ | | | |
| Fossil Fuels Saved (gallon)s 110,428 35,564 557,731 701,723 2016 Acres (Based upon Final Contracts) 6,289.23 2,131.44 36,553.03 44,973.7 Kilowatts Saved (kilowatt hours) 1,157,216 392,184 6,725,743 8,275,143 Fossil Fuels Saved (gallon)s 98,578 33,408 572,934 704,920 2017 Acres (Based upon Final Contracts) 5,612.42 1,960.57 35,419.34 42,992.33 Kilowatts Saved (kilowatt hours) 1,051,807 367,415 6,637,832 8,057,054 Fossil Fuels Saved (gallon)s 86,047 30,058 543,032 632,137 2018 Acres (Based upon Final Contracts) 5,747.21 2,026.5 36,234.18 44,007.89 Kilowatts Saved (kilowatt hours) 1,077,067 379,780 6,780,575 8,237,422 | | | | | | | | |
| 2016 6,289.23 2,131.44 36,553.03 44,973.7 Kilowatts Saved (kilowatt hours) 1,157,216 392,184 6,725,743 8,275,143 Fossil Fuels Saved (gallon)s 98,578 33,408 572,934 704,920 2017 704,920 704,920 704,920 704,920 Acres (Based upon Final Contracts) 5,612.42 1,960.57 35,419.34 42,992.33 Kilowatts Saved (kilowatt hours) 1,051,807 367,415 6,637,832 8,057,054 Fossil Fuels Saved (gallon)s 86,047 30,058 543,032 632,137 2018 80,047 30,058 543,032 632,137 Acres (Based upon Final Contracts) 5,747.21 2,026.5 36,234.18 44,007.89 Kilowatts Saved (kilowatt hours) 1,077,067 379,780 6,780,575 8,237,422 | | | | | | | | |
| Acres (Based upon Final Contracts) 6,289.23 2,131.44 36,553.03 44,973.7 Kilowatts Saved (kilowatt hours) 1,157,216 392,184 6,725,743 8,275,143 Fossil Fuels Saved (gallon)s 98,578 33,408 572,934 704,920 2017 704,920 2017 2018 2018 36,534,19,34 42,992,33 Kilowatts Saved (kilowatt hours) 1,051,807 367,415 6,637,832 8,057,054 Fossil Fuels Saved (gallon)s 86,047 30,058 543,032 632,137 2018 2018 2026.5 36,234.18 44,007.89 Kilowatts Saved (kilowatt hours) 1,077,067 379,780 6,780,575 8,237,422 | | 110,420 | 33,304 | 337,731 | 701,723 | | | |
| Kilowatts Saved (kilowatt hours) 1,157,216 392,184 6,725,743 8,275,143 Fossil Fuels Saved (gallon)s 98,578 33,408 572,934 704,920 2017 704,920 2017 2017 2017 2018 2018 2018 2018 2018 2018 2018 2018 2018 2018 2018 2018 2018 2018 2018 2018 2018 2026.5 36,234.18 44,007.89 2018 20 | | 6 200 22 | 2 121 11 | 26 552 02 | 44 072 7 | | | |
| Fossil Fuels Saved (gallon)s 98,578 33,408 572,934 704,920 2017 Acres (Based upon Final Contracts) 5,612.42 1,960.57 35,419.34 42,992.33 Kilowatts Saved (kilowatt hours) 1,051,807 367,415 6,637,832 8,057,054 Fossil Fuels Saved (gallon)s 86,047 30,058 543,032 632,137 2018 Acres (Based upon Final Contracts) 5,747.21 2,026.5 36,234.18 44,007.89 Kilowatts Saved (kilowatt hours) 1,077,067 379,780 6,780,575 8,237,422 | | | | • | | | | |
| 2017 Acres (Based upon Final Contracts) 5,612.42 1,960.57 35,419.34 42,992.33 Kilowatts Saved (kilowatt hours) 1,051,807 367,415 6,637,832 8,057,054 Fossil Fuels Saved (gallon)s 86,047 30,058 543,032 632,137 2018 36,234.18 44,007.89 Kilowatts Saved (kilowatt hours) 1,077,067 379,780 6,780,575 8,237,422 | | | | | | | | |
| Acres (Based upon Final Contracts) 5,612.42 1,960.57 35,419.34 42,992.33 Kilowatts Saved (kilowatt hours) 1,051,807 367,415 6,637,832 8,057,054 Fossil Fuels Saved (gallon)s 86,047 30,058 543,032 632,137 2018 2,026.5 36,234.18 44,007.89 Kilowatts Saved (kilowatt hours) 1,077,067 379,780 6,780,575 8,237,422 | , i j | 98,5/8 | 33,408 | 5/2,934 | /04,920 | | | |
| Kilowatts Saved (kilowatt hours) 1,051,807 367,415 6,637,832 8,057,054 Fossil Fuels Saved (gallon)s 86,047 30,058 543,032 632,137 2018 2018 36,234.18 44,007.89 Kilowatts Saved (kilowatt hours) 1,077,067 379,780 6,780,575 8,237,422 | | F (10.40 | 1000 57 | 05 440 04 | 40,000,00 | | | |
| Fossil Fuels Saved (gallon)s 86,047 30,058 543,032 632,137 2018 Acres (Based upon Final Contracts) 5,747.21 2,026.5 36,234.18 44,007.89 Kilowatts Saved (kilowatt hours) 1,077,067 379,780 6,780,575 8,237,422 | | | | | | | | |
| 2018 5,747.21 2,026.5 36,234.18 44,007.89 Kilowatts Saved (kilowatt hours) 1,077,067 379,780 6,780,575 8,237,422 | | | | | | | | |
| Acres (Based upon Final Contracts) 5,747.21 2,026.5 36,234.18 44,007.89 Kilowatts Saved (kilowatt hours) 1,077,067 379,780 6,780,575 8,237,422 | (3 / | 86,047 | 30,058 | 543,032 | 632,137 | | | |
| Kilowatts Saved (kilowatt hours) 1,077,067 379,780 6,780,575 8,237,422 | | | | | | | | |
| | | | | | | | | |
| Fossil Fuels Saved (gallons) 88,113 31,069 555,524 674,706 | | | | | | | | |
| | Fossil Fuels Saved (gallons) | 88,113 | 31,069 | 555,524 | 674,706 | | | |

MONITORING OF WILDLIFE POPULATIONS

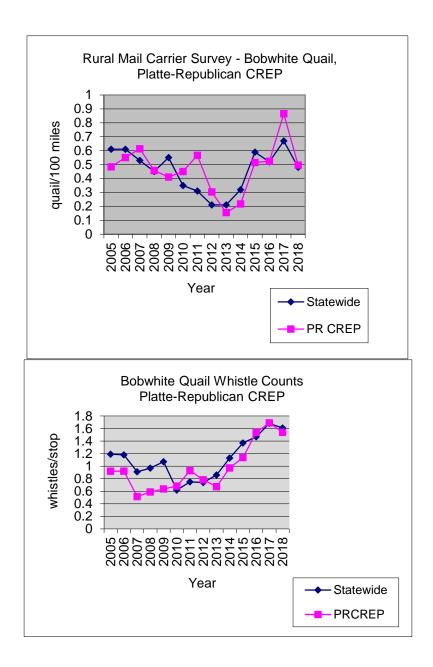
Monitoring of wildlife populations in the Platte-Republican Basins CREP area continues to be completed by the Nebraska Game and Parks Commission using standard game surveys. The primary impact on wildlife in the CREP area at this point has been the enrollment of about 46,000 acres of formerly cropped irrigated fields into appropriate wildlife cover. The bulk of the CREP acres were enrolled in the spring of 2005 and were planted to perennial cover in the fall of 2005 and spring of 2006. Thus, in looking at the following graphs, the 2005 survey data provides a baseline for detecting changes in populations that can be attributed, at least in part, to the CREP enrollment. Annual variations in wildlife populations are very common, and in Nebraska, are typically tied to weather conditions. Surveyed wildlife populations in the CREP area are compared to those across the state in order to better understand the relative impact of CREP habitat enrollments on Nebraska wildlife populations of interest.

2012 saw Nebraska enter into the worst drought since the 1930's having a negative impact on wildlife populations. Since then however, habitat conditions have improved enough that we observed increases in all of the monitored wildlife populations relative to 2013. Highly soughtafter species like pheasants and bobwhite quail have rebounded in the Platte-Republican CREP area and remain close to the average over the life of the CREP project. Without suitable habitat like that provided by CREP acres, this rebound may have occurred more gradually.

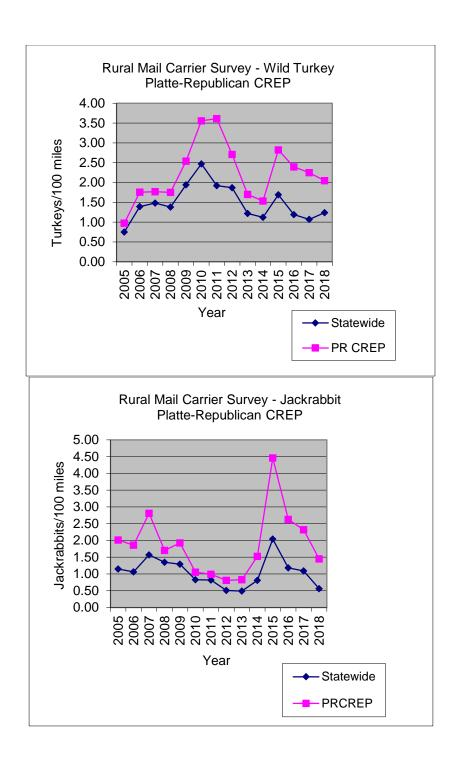


The ring-necked pheasant population in the CREP area decreased in 2018 and fell slightly statewide. This decrease was likely due to above average precipitation in the region during the spring and summer nesting and brood rearing seasons. Another factor likely contributing to lower pheasant numbers is the loss of non-CREP CRP acres. Many of the counties in the CREP area saw declines of CRP acres beginning in 2008, translating to less habitat on the ground. On a

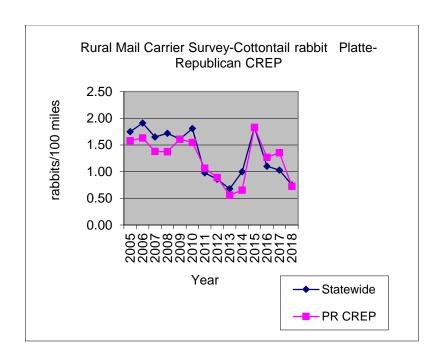
positive note, CREP numbers have remained higher than statewide figures. CREP fields contributed valuable winter cover and nesting cover in the area. Hunters continue to find good pheasant numbers in the CREP area.



The Rural Mail Carrier Survey (RMCS) takes place in July and the index remains near the average over the life of the CREP. The Bobwhite Quail Whistle Count Survey shows a slight decline in whistling males heard but the index remained higher than the average over the life of the CREP. Quail numbers remain strong in the CREP area and hunters should have good success on quail on CREP fields this fall.



The RMCS for wild turkeys in 2018 showed a decrease in abundance, though the Platte-Republican CREP remained higher than the ten-year average. Populations in the area and statewide remain strong. Platte-Republican CREP fields provide secure nesting cover for turkeys, and CREP numbers continue to be higher than statewide. Jackrabbit numbers in the Platte-Republican CREP area decreased again in 2017 but remain above statewide levels.



The Cottontail rabbit index for the Platte-Republican CREP area decreased from last year. Rabbit populations are cyclic and so these fluctuations are not out of the ordinary.

Currently, CREP fields are providing high quality wildlife habitat with a diverse mix of grasses, forbs, and legumes. These fields are providing key grassland habitats, which are required for strong pheasant populations. The reduction of non-CREP CRP acres may be having an effect on these wildlife indices. Landowners, hunters, and natural resource enthusiasts continue to report excellent wildlife use of CREP fields. CREP enrollments are contributing to success of these populations, and with appropriate management will continue to do so throughout the life of the CREP contracts.

SUMMARY OF NON-FEDERAL PROGRAM EXPENDITURES

Table 15 is a summary of expenditures made by the Department of Natural Resources and its partners on non-federal sponsored projects to improve water quantity or quality within the resources area during the time of the CREP. The projects reported include such items as expenditures made from the funds overseen by the Nebraska Natural Resources Commission that are for natural resources projects and water savings projects conducted by irrigation districts or natural resources districts. These expenditures are captured to show the money spent by the State and its partners to meet the cost share required by the CREP MOA. Table 16 shows the original projected commitment of each of the partners as of 2005.

Table 15 - Summary of Non-Federal Program Expenditures

| Organization | 2005 | 2006 | 2007 | 2008 | 2009 |
|--|----------------|----------------|-----------------|----------------|----------------|
| Bostwick Irrigation District Central NE Public Power & | \$465,792 | \$478,069.00 | \$456,367.00 | \$258,109.00 | \$275,724.00 |
| Irrigation | \$15,154 | \$4,206.00 | \$1,549.00 | \$1,404.00 | \$3,799.00 |
| Central Platte NRD | \$360,007 | \$989,800.00 | \$0.00 | \$1,404.00 | \$0.00 |
| Lower Republican NRD | \$176,136 | \$332,356.00 | \$106,371.00 | \$510,063.00 | \$615,571.00 |
| Middle Republican NRD | \$127,840.00 | \$143,235.00 | \$224,200.00 | \$985,045.00 | \$174,616.00 |
| Nebraska Dept. of Agriculture Nebraska Dept. of Natural | \$25,825.00 | \$26,695.00 | \$20,079.00 | \$19,958.00 | \$9,914.00 |
| Resources | \$1,158,691.00 | \$4,257,985.00 | \$10,804,053.00 | \$2,471,190.00 | \$1,730,885.00 |
| Nebraska Game & Parks Nebraska Public Power | \$176,554.00 | \$471,293.00 | \$383,667.00 | \$474,410.00 | \$500,959.00 |
| District | \$149,307.00 | \$180,971.00 | \$189,615.00 | \$189,615.00 | \$191,578.00 |
| North Platte NRD | \$325,286.00 | \$251,036.00 | \$398,259.00 | \$176,042.00 | \$56,265.00 |
| Pathfinder Irrigation District | \$244,141.00 | \$208,292.00 | \$183,892.00 | \$180,416.00 | \$224,452.00 |
| Tri-Basin NRD | \$150,903.00 | \$150,903.00 | \$73,805.00 | \$50,637.00 | \$44,231.00 |
| Twin Platte NRD | \$32,000.00 | \$32,000.00 | \$32,000.00 | \$32,000.00 | \$32,000.00 |
| Upper Republican NRD | \$225,000.00 | \$180,000.00 | \$15,000.00 | \$47,000.00 | \$197,500.00 |
| Yearly Totals | \$3,632,636.00 | \$7,706,841.00 | \$12,888,857.00 | \$5,383,720.00 | \$4,057,494.00 |

| Organization | 2010 | 2011 | 2012 | 2013 | 2014 |
|--|----------------|----------------|----------------|----------------|----------------|
| Bostwick Irrigation District Central NE Public Power & | \$221,655.00 | \$185,170.00 | \$161,576.00 | \$0.00 | \$0.00 |
| Irrigation | \$715.00 | \$0.00 | \$0.00 | \$0.00 | \$0.00 |
| Central Platte NRD | \$124,309.00 | \$0.00 | \$0.00 | \$0.00 | \$3,566,800.89 |
| Lower Republican NRD | \$560,047.00 | \$482,860.00 | \$366,743.00 | \$196,860.00 | \$193,392.00 |
| Middle Republican NRD | \$303,969.00 | \$149,597.00 | \$1,706,967.00 | \$0.00 | \$145,097.28 |
| Nebraska Dept. of Agriculture Nebraska Dept. of Natural | \$15,321.00 | \$16,569.00 | \$194,444.00 | \$22,209.00 | \$22,209.00 |
| Resources | \$17,047.00 | \$1,963,044.00 | \$868,024.00 | \$873,043.00 | \$883,290.17 |
| Nebraska Game & Parks Nebraska Public Power | \$588,381.00 | \$315,715.00 | \$111,675.00 | \$551,915.00 | \$575,887.00 |
| District | \$154,273.00 | \$163,544.00 | \$200,817.00 | \$160,185.00 | \$191,608.00 |
| North Platte NRD | \$124,309.00 | \$62,384.00 | \$161,722.00 | \$111,406.00 | \$275,571.40 |
| Pathfinder Irrigation District | \$257,200.00 | \$288,743.00 | \$173,939.00 | \$217,485.00 | |
| Tri-Basin NRD | \$0.00 | \$0.00 | \$57,878.00 | \$78,415.00 | \$90,393.00 |
| Twin Platte NRD | \$32,000.00 | \$32,000.00 | \$32,000.00 | \$32,000.00 | \$32,000.00 |
| Upper Republican NRD | \$75,002.00 | \$250,000.00 | \$197,500.00 | \$0.00 | \$197,500.00 |
| Yearly Totals | \$2,474,228.00 | \$3,909,626.00 | \$4,233,285.00 | \$2,243,518.00 | \$6,173,748.74 |

| Organization | 2015 | 2016 | 2017 | 2018 |
|--|----------------|----------------|----------------|----------------|
| Bostwick Irrigation District | \$0.00 | \$0.00 | \$0.00 | \$0.00 |
| Central NE Public Power & Irrigation Dist. | \$0.00 | \$376.16 | \$0.00 | \$0.00 |
| Central Platte NRD | \$0.00 | \$631,599.00 | \$642,986.67 | \$514,032.68 |
| Lower Republican NRD | \$914,559.00 | \$210,503.00 | \$194,203.00 | \$337,171.00 |
| Middle Republican NRD | \$1,313,902.00 | \$819,691.86 | \$725,900.00 | \$100,000.00 |
| Nebraska Dept. of Agriculture | \$19,658.39 | \$19,141.00 | \$19,658.00 | \$16,171.00 |
| Nebraska Dept. of Natural Resources | \$ 383,233.13 | \$973,238.64 | \$2,201,609.22 | \$3,419,241.54 |
| Nebraska Game & Parks | \$442,610.00 | \$466,239.00 | \$484,981.00 | \$455,003.00 |
| Nebraska Public Power District | \$143,326.00 | \$0.00 | \$0.00 | \$0.00 |
| North Platte NRD | \$551,151.53 | \$0.00 | \$860,392.15 | \$689,321.92 |
| Pathfinder Irrigation District | \$201,652.00 | \$405,275.00 | \$317,166.00 | \$795,363.00 |
| Tri-Basin NRD | \$117,184.62 | \$121,037.57 | \$124,855.35 | \$133,980.25 |
| Twin Platte NRD | \$32,000.00 | \$32,000.00 | \$32,000.00 | \$32,000.00 |
| Upper Republican NRD | \$195,500.00 | \$175,000.00 | \$100,000.00 | \$125,000.00 |
| Yearly Totals | \$4,314,776.67 | \$3,856,117.23 | \$5,703,751.75 | \$6,617,284.39 |

Table 16 - Projected Contributions by Organization

| Organization | Projected | Organization | Projected |
|--------------------------------------|-----------|-----------------------|-------------|
| Bostwick Irrigation District | \$494,473 | Central Platte NRD | \$345,460 |
| Pathfinder Irrigation District | \$190,500 | North Platte NRD | \$100,000 |
| Central NE Public Power & Irrigation | \$0.00 | Twin Platte NRD | \$32,000 |
| Nebraska Public Power District | \$143,120 | Tri-Basin NRD | \$217,250 |
| Nebraska Dept. of Agriculture | \$13,500 | Lower Republican NRD | \$366,000 |
| Nebraska Dept. of Natural Resources | \$887,000 | Middle Republican NRD | \$151,116 |
| Nebraska Game & Parks | \$130,000 | Upper Republican NRD | \$100,000 |
| Total Annual Projection | | | \$3,170,419 |

PROGRESS ON FULFILLING OTHER PROGRAM COMMITMENTS

1. Provide cost share payments.

As of September 30, 2018, \$2,300,736.72 had been expended by the State of Nebraska to meet its portion of the fifty percent cost-share of practice establishment.

2. Pay all cost associated with annual monitoring programs.

The Department of Natural Resources staff investigated ten percent of existing contracts involving surface water during 2018. No violations were found.

The local natural resources districts also investigated their records of water use for ten percent of existing contracts involving groundwater. Again, no violations were found.

3. Provide wildlife conservation planning for producers on an as-requested basis.

The Nebraska Game and Parks Commission and Pheasants Forever continue to provide wildlife conservation planning assistance for any landowner enrolled, or interested in enrolling, in the Platte-Republican CREP. This is an ongoing commitment from these partners, in that landowners may request assistance for wildlife habitat planning and management before they enroll, while enrolling, or after they have already enrolled in CREP.

4. Establish an Enhancement Program Steering Committee.

The Department of Natural Resources has established a CREP Steering Committee. The list of members can be found in Appendix E. Since inception of the program the Committee has been meeting and has assigned subcommittees to work on specific projects.

5. Provide staffing support for a full-time CREP administrative coordinator.

The Department of Natural Resources has appointed a CREP coordinator to facilitate and oversee program implementation, coordination, promotional activities, technical assistance, and monitoring and evaluation. The coordinator has other responsibilities in addition to CREP, but the Department Director and other staff members also devote considerable amounts of their time in facilitating CREP and overseeing its implementation.

6. Seek applicants willing to participate in CREP.

The Department and partners continue to look at ways to enhance CREP through additional awareness. The focus has been through local and federal offices in the areas eligible for CREP sign-up. In addition, events such as local workshops and Husker Harvest Days, the Nebraska State Fair, and the Natural Resources District Convention have all been utilized to provide information to partners and the public.

Facilitate provision of technical assistance from local conservation districts.

The local natural resources districts and the Natural Resources Conservation Service are partners, sit on the steering committee, and provide information to the producers and the department.

8. Implement a broad campaign for continuous public information and education regarding the CREP.

The Department of Natural Resources, the FSA and the local natural resources districts continue to inform and educate the public about the program. Information is available online and continues to be refined and expanded. Events will continue to be staffed with CREP promoters and educational materials. County service center staff are being trained and reminded to look for situations where the program would be of interest to their clients.

9. Work to ensure coordination with other agricultural conservation programs is included on the CREP Steering Committee.

Dialog between agencies continues through the Platte-Republican Resources Area CREP sign-up process. The committee has a broad base of membership and each member serves

to bring their focus interests to the discussion and informs their constituency. Ongoing meetings with partners and program administrators will enable the program to remain a recognized option for long term farm management.

10. Enter into a Water Use Contract with every CREP participant.

The Department of Natural Resources is currently maintaining 481 active Water Use Contracts.

11. Take all reasonable steps to ensure water savings achieved by Water Use Contracts shall be used for environmental and public recreational purposes in a stream, river, aquifer, or reservoir.

The Department of Natural Resources required all applicants whose irrigation water could not be saved in a storage reservoir or underground aquifer to seek a transfer to instream use to meet the objectives of CREP. Agreements between the United States Bureau of Reclamation and the Central Nebraska Public Power and Irrigation District allow for the storage of water saved by forgoing irrigation on acres that have been enrolled in CREP.

12. Take all reasonable steps to enforce the requirements of the Water Use Contracts.

The Department and the natural resources districts continue to monitor water use on lands signed under CREP contracts. Many amendments to contracts have also occurred because of the sale of land, or differences in measurements. Field inspections serve to verify the land has adequate cover and is being managed according to contract and is not being irrigated.

13. Seek the approval of this agreement with such independent boards or bodies within the State as may be necessary or appropriate to maximize objectives of CREP.

The Department of Natural Resources continues to work with all affected irrigation districts, natural resources districts and water storage reservoir owners to ensure that water savings achieved by CREP would be stored or transferred to maximize the objectives of CREP.

RECOMMENDATIONS FOR PROGRAM IMPROVEMENT

Following the initial phenomenal rate of sign up to participation in the Nebraska Platte-Republican Resources Area CREP, there were years of low levels of new sign-ups. Sign-ups increased this last year because of low commodity prices.

The initial sign-up program began at the end of a drought period. This opportunity for landowners to diversify their income base will be a topic that continues to be stressed by federal, state and local partners and staff. The environmental benefits should continue to be touted in addition to the reductions in consumptive use of irrigation water. The evidence of improved wildlife conditions on project lands should also be promoted.

Web based information that is geared toward potential participants will be posted and the links to the information will be distributed to program partners. Other media informational opportunities will be investigated. Promotional mailings will be utilized to directly target producers regarding eligible practices for their operation. The moderating of commodity prices should increase interest in the program.

There is still a need to reduce water use, during certain periods, to meet interstate compact requirements or interstate agreements in both the Republican and the Platte Basins. Several of our partners are investigating programs that may offer one time incentives to go along with CREP where the land would go into permanent retirement from irrigation at the end of the CREP contract. This additional monetary incentive provides another option for landowners and the organizations involved in achieving the goals of interstate agreements and integrated management planning.

SUMMARY

The Platte-Republican Resources Area CREP continues to provide the benefits intended from its inception. The most recently completed annual computations of surface water and groundwater savings indicate the reduction of consumptive use of water of approximately 39,000 acre-feet annually. This reduction of water consumption is making a significant contribution to the goals of this program and those of the state and local water management partners where reduction in stream flow depletions is necessary. Enhanced stream flow has water quality benefits too. The reduction in use of millions of pounds of herbicide and fertilizer continues to improve water quality. The wildlife surveys demonstrate that the ground cover that is planted under this program is successfully providing good habitat for numerous species. An added benefit is the annual savings of over eight million kilowatt-hours and over 632,000 gallons of fossil fuel. This provides additional environmental benefits. Educational and promotional opportunities will be utilized to ensure the program is recognized as a useful portfolio option. The program is providing benefits commensurate with the level of participation and should be continued.

Report submitted by: Susan France, CREP Coordinator Department of Natural Resources

APPENDICES

APPENDIX A: CREP Resources Area Maps

• Figure 1: Nebraska Platte-Republican Resources Area

Figure 2: Republican Resources Area
Figure 3: Lower Platte Resources Area
Figure 4: Upper Platte Resources Area

• Figure 5: Comparison of Original to New Project Area

APPENDIX B: CREP Acres 2018

CREP Acres Subject to Expiration CREP Acres that Were Reenrolled

CREP Acres that Expired

APPENDIX C: Consumptive Irrigation Requirement Map

APPENDIX D: Net Corn Crop Irrigation Requirement:

Inches/Acre Averaged by County

APPENDIX E: CREP Steering Committee Members &

By-Laws

APPENDIX F: Summary of Acres Approved by County

APPENDIX G: Summary of Acres Approved by NRD

APPENDIX H: Summary of Acres Approved by

Irrigation District

APPENDIX I: U.S. Bureau of Reclamation

Accounting for Storage in Reservoirs

APPENDIX J: Central Nebraska Public Power and Irrigation

District Agreement for Accounting for Storage Water in Lake McConaughy

APPENDIX A CREP RESOURCES AREA MAPS FIGURE 1

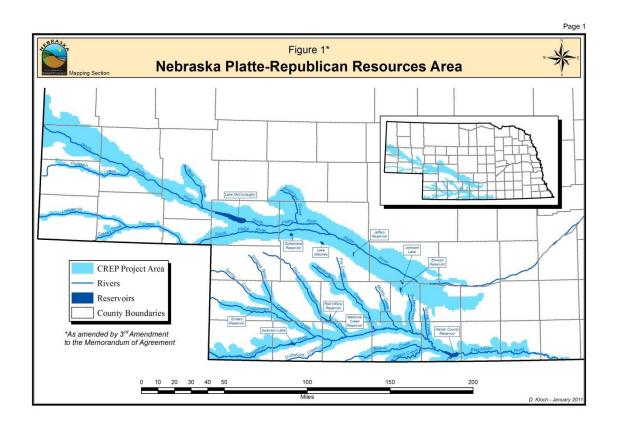


FIGURE II

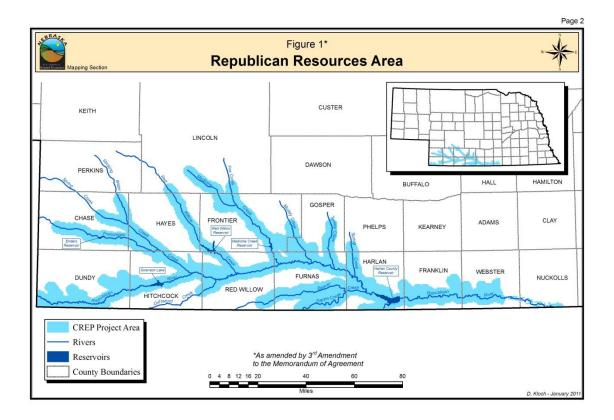


FIGURE III

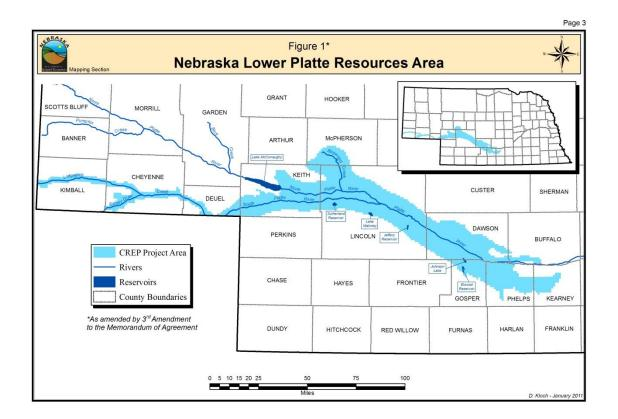


FIGURE IV

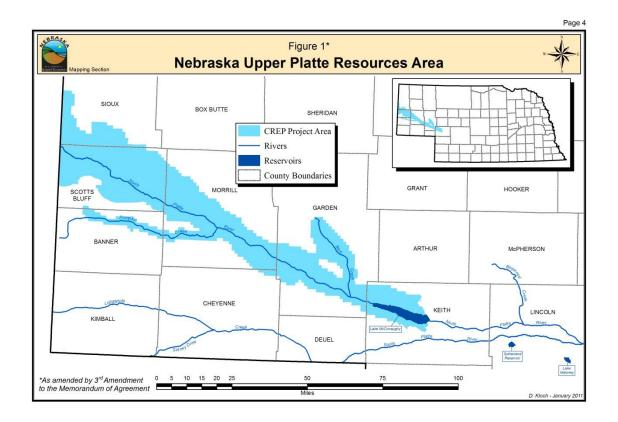
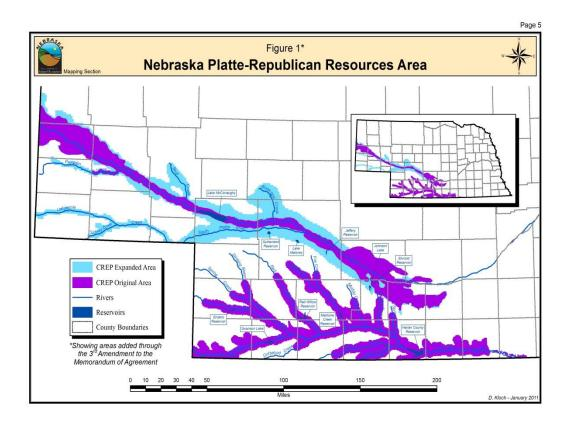


FIGURE V



APPENDIX B CREP ACRES 2018

| ID | Status | Start Date | End Date | Ground- water Only Acres | Surface Water Only Acres | Comingled Acres | Total Irrigated Acres | Non- Irrigated Acres | Total Acres | Date Cancelled |
|----|-------------------------------|------------|-----------|-----------------------------------|-----------------------------------|--------------------|-----------------------------|----------------------------|----------------|-------------------|
| 7 | Cancelled | 6/1/2005 | 9/30/2019 | | | | | | | 3/30/2017 |
| 8 | Rejected | | | | | | | | | |
| 9 | Approved by FSA Final | 12/1/2005 | 9/30/2020 | 794.8 | | | 794.8 | | 794.8 | |
| 10 | Approved by FSA Final | 6/1/2005 | 9/30/2019 | 55.4 | | | 55.4 | 3.2 | 58.6 | |
| 11 | Approved by FSA Final | 11/1/2005 | 9/30/2020 | 136.3 | | | 136.3 | | 136.3 | |
| 12 | Approved by FSA Final | 6/1/2005 | 9/30/2019 | 97.2 | | | 97.2 | | 97.2 | |
| 13 | Approved by FSA Final | 6/1/2005 | 9/30/2019 | 125.9 | | | 125.9 | 8.4 | 134.3 | |
| 14 | Approved by FSA Final | 10/1/2005 | 9/20/2020 | 123.9 | | | 123.9 | | 123.9 | |
| 15 | Cancelled After Payment | 10/1/2005 | 9/30/2020 | | | | | | | 2/6/2012 |
| 16 | Approved by FSA Final | 11/1/2005 | 9/30/2020 | 130.1 | | | 130.1 | 30 | 160.1 | |
| 17 | Rejected | | | | | | | | | |
| 18 | Approved by FSA Final | 10/1/2005 | 9/30/2020 | 85.9 | | | 85.9 | | 85.9 | |
| 19 | Cancelled After Payment | 10/1/2005 | 9/30/2020 | | | | | | | 4/23/2012 |
| 20 | Approved by FSA Final | 11/1/2005 | 9/30/2020 | 68.1 | | | 68.1 | 13.1 | 81.2 | |
| 21 | Approved by FSA Final | 11/1/2005 | 9/30/2020 | 74.4 | | | 74.4 | | 74.4 | |
| 22 | Approved by FSA Final | 11/1/2005 | 9/30/2020 | 73.9 | | | 73.9 | | 73.9 | |
| 23 | Approved by FSA Final | 11/1/2005 | 9/30/2020 | 206.4 | | | 206.4 | 14.6 | 221 | |

CREP Acres 2018

2018 CREP Performance Report December 2018

| ID | Status | Start Date | End Date | Ground- water Only Acres | Surface Water Only Acres | Comingled Acres | Total Irrigated Acres | Non- Irrigated Acres | Total Acres | Date Cancelled |
|----|-------------------------------|------------|-----------|-----------------------------------|-----------------------------------|--------------------|-----------------------------|----------------------------|----------------|-------------------|
| 24 | Expired | 10/1/2005 | 9/30/2015 | | | | | | | |
| 25 | Approved by FSA Final | 10/1/2005 | 9/30/2020 | 93.9 | | | 93.9 | | 93.9 | |
| 26 | Expired | 8/1/2005 | 9/30/2015 | | | | | | | |
| 27 | Approved by FSA Final | 10/1/2005 | 9/30/2020 | 172.3 | | | 172.3 | 13.7 | 186 | |
| 28 | Contract Withdrawn | | | | | | | | | |
| 29 | Approved by FSA Final | 1/1/2006 | 9/30/2020 | | | 85.7 | 85.7 | | 85.7 | |
| 30 | Approved by FSA Final | 10/1/2005 | 9/30/2020 | 109 | | | 109 | | 109 | |
| 31 | Approved by FSA Final | 1/1/2006 | 9/30/2020 | | 77 | | 77 | | 77 | |
| 32 | Expired | 7/1/2005 | 9/30/2016 | | | | | | | |
| 33 | Expired | 7/1/2005 | 9/30/2016 | | | | | | | |
| 34 | Approved by FSA Final | 10/1/2005 | 9/30/2020 | 164.7 | | | 164.7 | 33.3 | 198 | |
| 35 | Cancelled After Payment | 10/1/2005 | 9/30/2020 | | | | | | | 9/26/2011 |
| 36 | Cancelled After Payment | 10/1/2005 | 9/30/2020 | | | | | | | 5/23/2011 |
| 37 | Cancelled After Payment | 10/1/2005 | 9/30/2020 | | | | | | | 9/15/2011 |
| 38 | Cancelled After Payment | 10/1/2005 | 9/30/2020 | | | | | | | 4/27/2008 |
| 39 | Contract Withdrawn | | | | | | | | | |
| 40 | Expired | 7/1/2005 | 9/30/2016 | | | | | | | |
| 41 | Approved by FSA Final | 10/1/2005 | 9/30/2020 | | 14.8 | | 14.8 | 2.1 | 16.9 | |

| ID | Status | Start Date | End Date | Ground- water Only Acres | Surface Water Only Acres | Comingled Acres | Total Irrigated Acres | Non- Irrigated Acres | Total Acres | Date Cancelled |
|----|--|------------|-----------|-----------------------------------|-----------------------------------|--------------------|-----------------------------|----------------------------|----------------|-------------------|
| 42 | Approved by FSA Final | 10/1/2005 | 9/30/2020 | | 48.6 | | 48.6 | | 48.6 | |
| 43 | Expired | 12/1/2005 | 9/30/2016 | | | | | | | |
| 44 | Approved by FSA Final | 7/1/2005 | 9/30/2020 | | 4.6 | | 4.6 | | 4.6 | |
| 45 | Contract Approved but Withdrawn | | | | | | | | | |
| 46 | Approved by FSA Final | 7/1/2005 | 9/30/2019 | | 11.4 | | 11.4 | | 11.4 | |
| 47 | Approved by FSA Final | 7/1/2005 | 9/30/2019 | | 58 | | 58 | | 58 | |
| 48 | Approved by FSA Final | 10/1/2005 | 9/30/2020 | | 27.4 | | 27.4 | 3.2 | 30.6 | |
| 49 | Approved by FSA Final | 1/1/2006 | 9/30/2020 | | 29.52 | | 29.52 | | 29.52 | |
| 50 | Expired | 10/1/2005 | 9/30/2016 | | | | | | | |
| 51 | Approved by FSA Final | 11/1/2005 | 9/30/2020 | | 8.3 | | 8.3 | | 8.3 | |
| 52 | Approved by FSA Final | 10/1/2005 | 9/30/2020 | | 26.5 | | 26.5 | | 26.5 | |
| 53 | Contract Approved but Withdrawn | | | | | | | | | |
| 54 | Cancelled After Payment | 12/1/2005 | 9/30/2016 | | | | | | | 4/14/2008 |
| 55 | Expired | 2/1/2006 | 9/30/2016 | | | | | | | |
| 56 | Approved by FSA Final | 10/1/2005 | 9/30/2020 | | 29.1 | | 29.1 | | 29.1 | |
| 57 | Expired | 8/1/2005 | 9/30/2015 | | | | | | | |
| 58 | Approved by FSA Final | 10/1/2005 | 9/30/2020 | 29.4 | | | 29.4 | | 29.4 | |
| 59 | Approved by FSA Final | 11/1/2005 | 9/30/2020 | 31.5 | | | 31.5 | | 31.5 | |

| ID | Status | Start Date | End Date | Ground- water Only Acres | Surface Water Only Acres | Comingled Acres | Total Irrigated Acres | Non- Irrigated Acres | Total Acres | Date Cancelled |
|----|--|------------|-----------|-----------------------------------|-----------------------------------|--------------------|-----------------------------|----------------------------|----------------|-------------------|
| 60 | Approved by FSA Final | 11/1/2005 | 9/30/2020 | | 251.5 | | 251.5 | | 251.5 | |
| 61 | Approved by FSA Final | 10/1/2005 | 9/30/2020 | 15.9 | | | 15.9 | | 15.9 | |
| 62 | Approved by FSA Final | 11/1/2005 | 9/30/2020 | 124.5 | | | 124.5 | | 124.5 | |
| 63 | Approved by FSA Final | 10/1/2005 | 9/30/2020 | 164.3 | | | 164.3 | 12.9 | 177.2 | |
| 64 | Contract Withdrawn | | | | | | | | | |
| 65 | Approved by FSA Final | 12/1/2005 | 9/30/2020 | 63.7 | | | 63.7 | | 63.7 | |
| 66 | Contract Withdrawn | | | | | | | | | |
| 67 | Approved by FSA Final | 11/1/2005 | 9/30/2020 | 269.2 | | | 269.4 | 10.8 | 280.2 | |
| 68 | Expired | 11/1/2005 | 9/30/2016 | | | | | | | |
| 69 | Approved by FSA Final | 6/1/2005 | 9/30/2019 | 156 | | | 156 | 10.5 | 166.5 | |
| 70 | Approved by FSA Final | 6/1/2005 | 9/30/2019 | 9.2 | | | 9.2 | | 9.2 | |
| 71 | Contract Approved but Withdrawn | | | | | | | | | |
| 72 | Cancelled After Payment | 10/1/2005 | 9/30/2020 | 104.9 | | | 104.9 | 10.4 | 115.3 | |
| 73 | Contract Approved but Withdrawn | | | | | | | | | |
| 74 | Approved by FSA Final | 10/1/2005 | 9/30/2020 | 89.4 | | | 89.4 | | 89.4 | |
| 75 | Approved by FSA Final | 10/1/2006 | 9/30/2021 | 237.4 | | | 237.4 | 54.2 | 291.6 | |
| 76 | Approved by FSA Final | 11/1/2005 | 9/30/2020 | 64.4 | | | 64.4 | | 64.4 | |

| ID | Status | Start Date | End Date | Ground- water Only Acres | Surface Water Only Acres | Comingled Acres | Total Irrigated Acres | Non- Irrigated Acres | Total Acres | Date Cancelled |
|----|-------------------------------|------------|-----------|-----------------------------------|-----------------------------------|--------------------|-----------------------------|----------------------------|----------------|-------------------|
| 77 | Cancelled After Payment | 11/1/2005 | 9/30/2020 | | | | | | | 4/25/2011 |
| 78 | Cancelled After Payment | 11/1/2005 | 9/30/2020 | | | | | | | 11/27/2012 |
| 79 | Approved by FSA Final | 11/1/2005 | 9/30/2020 | 259.7 | | | 259.7 | | 259.7 | |
| 80 | Approved by FSA Final | 2/1/2006 | 9/30/2020 | 5 | | 27 | 32 | | 32 | |
| 81 | Contract Withdrawn | | | | | | | | | |
| 82 | Cancelled After Payment | 12/1/2005 | 9/30/2020 | | Te | rminated due t | to noncomplia | ince | | 7/25/2011 |
| 83 | Cancelled After Payment | 12/1/2005 | 9/30/2016 | Terminated due to noncompliance | | | | | | 7/31/2008 |
| 84 | Cancelled After Payment | 12/1/2005 | 9/30/2016 | | Te | rminated due | to noncomplia | ince | | 7/31/2008 |
| 85 | Approved by FSA Final | 11/1/2005 | 9/30/2020 | 61.5 | | | 61.5 | | 61.5 | |
| 86 | Approved by FSA Final | 10/1/2005 | 9/30/2020 | 164 | | | 164 | 9.5 | 173.5 | |
| 87 | Cancelled After Payment | 12/1/2005 | 9/30/2020 | | | | | | | 2/6/2013 |
| 88 | Cancelled After Payment | 12/1/2005 | 9/30/2020 | | | | | | | 2/4/2013 |
| 89 | Approved by FSA Final | 11/1/2005 | 9/30/2020 | 69 | | | 69 | 11.1 | 80.1 | |
| 90 | Approved by FSA Final | 11/1/2005 | 9/30/2020 | 128.5 | | | 128.5 | 0.8 | 129.3 | |
| 91 | Approved by FSA Final | 11/1/2005 | 9/30/2020 | 146 | | | 146 | 6 | 152 | |
| 92 | Approved by FSA Final | 12/1/2005 | 9/30/2020 | 145.5 | | | 145.5 | | 145.5 | |

| ID | Status | Start Date | End Date | Ground- water Only Acres | Surface Water Only Acres | Comingled Acres | Total Irrigated Acres | Non- Irrigated Acres | Total Acres | Date Cancelled |
|-----|-------------------------------|------------|-----------|-----------------------------------|-----------------------------------|--------------------|-----------------------------|----------------------------|----------------|-------------------|
| 93 | Approved by FSA Final | 12/1/2005 | 9/30/2020 | 127.3 | | | 127.3 | 13.7 | 141 | |
| 94 | Approved by FSA Final | 12/1/2005 | 9/30/2020 | 132.7 | | | 132.7 | 27.3 | 160 | |
| 95 | Expired | 11/1/2005 | 9/30/2016 | | | | | | | |
| 96 | Approved by FSA Final | 12/1/2005 | 9/30/2020 | 465.9 | | | 465.9 | | 465.9 | |
| 97 | Approved by FSA Final | 6/1/2005 | 9/30/2019 | 89.1 | | | 89.1 | | 89.1 | |
| 98 | Approved by FSA Final | 12/1/2005 | 9/30/2020 | 113.6 | | | 113.6 | | 113.6 | |
| 99 | Approved by FSA Final | 12/1/2005 | 9/30/2020 | 253.2 | | | 253.2 | | 253.2 | |
| 100 | Approved by FSA Final | 12/1/2005 | 9/30/2020 | 297 | | | 297 | 2.4 | 299.4 | |
| 101 | Approved by FSA Final | 12/1/2005 | 9/30/2020 | 5.7 | | 47 | 52.7 | 6.2 | 58.9 | |
| 102 | Approved by FSA Final | 11/1/2005 | 9/30/2020 | 56.4 | | | 56.4 | 13.6 | 70 | |
| 103 | Approved by FSA Final | 11/1/2005 | 9/30/2020 | 57.5 | | | 57.5 | 12.3 | 69.8 | |
| 104 | Approved by FSA Final | 11/1/2005 | 9/30/2020 | 130.6 | | | 130.6 | 26.5 | 157.1 | |
| 105 | Expired | 10/1/2005 | 9/30/2015 | | | | | | | |
| 106 | Approved by FSA Final | 12/1/2005 | 9/30/2020 | 1.4 | | 4.8 | 6.2 | | 6.2 | |
| 107 | Cancelled After Payment | 6/1/2005 | 9/30/2015 | | | | | | | 11/14/2012 |
| 108 | Expired | 10/1/2005 | 9/30/2015 | | | | | | | |
| 109 | Approved by FSA Final | 10/1/2005 | 9/30/2020 | | | 54 | 54 | | 54 | |
| 110 | Expired | 1/1/2006 | 9/30/2016 | | | | | | | |
| 111 | Approved by FSA Final | 10/1/2005 | 9/30/2020 | 39.3 | 70.5 | | 109.8 | | 109.8 | |
| 112 | Contract Withdrawn | | | | | | | | | |

| ID | Status | Start Date | End Date | Ground- water Only Acres | Surface Water Only Acres | Comingled Acres | Total Irrigated Acres | Non- Irrigated Acres | Total Acres | Date Cancelled |
|-----|-------------------------------|------------|-----------|-----------------------------------|-----------------------------------|--------------------|-----------------------------|----------------------------|----------------|-------------------|
| 113 | Contract Withdrawn | | | | | | | | | |
| 114 | Approved by FSA Final | 10/1/2005 | 9/30/2020 | | 22.2 | | 22.2 | | 22.2 | |
| 115 | Approved by FSA Final | 10/1/2005 | 9/30/2020 | | 103.4 | | 103.4 | | 103.4 | |
| 116 | Contract Withdrawn | | | | | | | | | |
| 117 | Approved by FSA Final | 10/1/2005 | 9/30/2020 | | 50.4 | | 50.4 | | 50.4 | |
| 119 | Expired | 10/1/2005 | 9/30/2016 | | | | | | | |
| 120 | Contract Withdrawn | | | | | | | | | |
| 121 | Contract Withdrawn | | | | | | | | | |
| 122 | Cancelled After Payment | 8/1/2005 | 9/30/2019 | | | | | | | 9/26/2012 |
| 123 | Expired | 1/1/2006 | 9/30/2016 | | | | | | | |
| 124 | Expired | 10/1/2005 | 9/30/2016 | | | | | | | |
| 125 | Expired | 8/1/2005 | 9/30/2015 | | | | | | | |
| 126 | Approved by FSA Final | 1/1/2006 | 9/30/2020 | 147.7 | | | 147.7 | | 147.7 | |
| 127 | Approved by FSA Final | 10/1/2006 | 9/30/2020 | 2 | 264.8 | 10.5 | 277.3 | | 277.3 | |
| | | | | 128-149 AF | RE NOT CREF | CONTRACTS | | | | |
| 150 | Approved by FSA Final | 10/1/2005 | 9/30/2020 | | 132.5 | | 132.5 | | 132.5 | |
| 151 | Approved by FSA Final | 8/1/2005 | 9/30/2019 | | 71.4 | | 71.4 | | 71.4 | |
| 152 | Contract Withdrawn | | | | | | | | | |
| 153 | Expired | 10/1/2005 | 9/30/2016 | | | | | | | |
| 154 | Approved by FSA Final | 10/1/2005 | 9/30/2019 | | 17.6 | | 17.6 | | 17.6 | |

| ID | Status | Start Date | End Date | Ground- water Only Acres | Surface Water Only Acres | Comingled Acres | Total Irrigated Acres | Non- Irrigated Acres | Total Acres | Date Cancelled |
|-----|--------------------------|------------|-----------|-----------------------------------|-----------------------------------|--------------------|-----------------------------|----------------------------|----------------|-------------------|
| 155 | Contract Withdrawn | | | | | | | | | |
| 156 | Expired | 7/1/2005 | 9/30/2015 | | | | | | | |
| 157 | Approved by FSA Final | 10/1/2005 | 9/30/2020 | | 39.11 | | 39.11 | | 39.11 | |
| 158 | Approved by FSA Final | 10/1/2005 | 9/30/2020 | | 125.9 | | 125.9 | | 125.9 | |
| 159 | Approved by FSA Final | 10/1/2005 | 9/30/2020 | | 8.5 | | 8.5 | | 8.5 | |
| 160 | Approved by FSA Final | 10/1/2005 | 9/30/2020 | | 20.2 | | 20.2 | | 20.2 | |
| 161 | Approved by FSA Final | 10/1/2005 | 9/30/2020 | | 141.5 | | 141.5 | | 141.5 | |
| 162 | Approved by FSA Final | 10/1/2005 | 9/30/2020 | | 18.4 | | 18.4 | | 18.4 | |
| 163 | Approved by FSA Final | 10/1/2005 | 9/30/2020 | | 6 | | 6 | | 6 | |
| 164 | Approved by FSA Final | 10/1/2005 | 9/30/2020 | | 18.6 | | 18.6 | | 18.6 | |
| 165 | Cancelled | 1/1/2006 | 9/30/2020 | | Te | rminated due | to noncomplia | nce | | 9/12/2007 |
| 166 | Expired | 1/1/2006 | 9/30/2016 | | | | | | | |
| 167 | Approved by FSA Final | 10/1/2005 | 9/30/2020 | | 39.5 | | 39.5 | | 39.5 | |
| 168 | Approved by FSA Final | 10/1/2005 | 9/30/2020 | | 56.5 | | 56.5 | | 56.5 | |
| 169 | Approved by FSA Final | 1/1/2006 | 9/30/2020 | | 123.6 | | 123.6 | | 123.6 | |
| 170 | Expired | 10/1/2005 | 9/30/2016 | | | | | | | |
| 171 | Expired | 10/1/2005 | 9/30/2016 | | | | | | | |
| | | | | 172-19 | 2 ARE NOT C | CREP CONTRA | стѕ | | | |
| 193 | Expired | 10/1/2005 | 9/30/2016 | | | | | | | |
| 194 | Approved by FSA Final | 8/1/2005 | 9/30/2019 | | 24.2 | | 24.2 | | 24.2 | |
| 195 | Approved by FSA Final | 10/1/2005 | 9/30/2020 | | 24.1 | | 24.1 | | 24.1 | |

| ID | Status | Start Date | End Date | Ground- water Only Acres | Surface Water Only Acres | Comingled Acres | Total Irrigated Acres | Non- Irrigated Acres | Total Acres | Date Cancelled |
|-----|--|------------|-----------|-----------------------------------|-----------------------------------|--------------------|-----------------------------|----------------------------|----------------|-------------------|
| 196 | Approved by FSA Final | 10/1/2005 | 9/30/2020 | | 86.6 | | 86.6 | | 86.6 | |
| 197 | Approved by FSA Final | 10/1/2005 | 9/30/2020 | | 158.2 | | 158.2 | | 158.2 | |
| 198 | Expired | 10/1/2005 | 9/30/2016 | | | | | | | |
| 199 | Expired | 10/1/2005 | 9/30/2015 | | | | | | | |
| 200 | Approved by FSA Final | 10/1/2005 | 9/30/2020 | | 69.6 | | 69.6 | | 69.6 | |
| 201 | Approved by FSA Final | 10/1/2005 | 9/30/2020 | | 103.6 | | 103.6 | | 103.6 | |
| 202 | Contract Withdrawn | | | | | | | | | |
| 203 | Contract Withdrawn | | | | | | | | | |
| 204 | Approved by FSA Final | 10/1/2005 | 9/30/2020 | | 40.06 | | 40.06 | | 40.06 | |
| 205 | Approved by FSA Final | 10/1/2005 | 9/30/2020 | | 13.6 | | 13.6 | | 13.6 | |
| 206 | Contract Withdrawn | | | | | | | | | |
| 207 | Contract Withdrawn | | | | | | | | | |
| 208 | Contract Withdrawn | | | | | | | | | |
| 209 | Contract Withdrawn | | | | | | | | | |
| 210 | Expired | 10/1/2005 | 9/30/2016 | | | | | | | |
| 211 | Contract Withdrawn | | | | | | | | | |
| 212 | Contract Approved but Withdrawn | | | | | | | | | |
| 213 | Approved by FSA Final | 10/1/2005 | 9/30/2020 | | 7.7 | | 7.7 | | 7.7 | |
| 214 | Approved by FSA Final | 10/1/2005 | 9/30/2020 | | 198.6 | | 198.6 | | 198.6 | |

| ID | Status | Start Date | End Date | Ground- water Only Acres | Surface Water Only Acres | Comingled Acres | Total Irrigated Acres | Non- Irrigated Acres | Total Acres | Date Cancelled |
|-----|--|------------|-----------|-----------------------------------|-----------------------------------|--------------------|-----------------------------|----------------------------|----------------|-------------------|
| 215 | Approved by FSA Final | 10/1/2005 | 9/30/2020 | | | 74.7 | 74.7 | | 74.7 | |
| 216 | Approved by FSA Final | 10/1/2005 | 9/30/2020 | | 64.9 | | 64.9 | | 64.9 | |
| 217 | Expired | 10/1/2005 | 9/30/2015 | | | | | | | |
| 218 | Approved by FSA Final | 10/1/2005 | 9/30/2020 | | 65.3 | | 65.3 | | 65.3 | |
| 219 | Contract Approved but Withdrawn | | | | | | | | | |
| 220 | Approved by FSA Final | 11/1/2005 | 9/20/2020 | 21.1 | | | 21.1 | | 21.1 | |
| 221 | Approved by FSA Final | 11/1/2005 | 9/30/2020 | 28 | | | 28 | | 28 | |
| 222 | Approved by FSA Final | 11/1/2005 | 9/30/2020 | 137 | | | 137 | | 137 | |
| 223 | Approved by FSA Final | 10/1/2005 | 9/30/2020 | 95.7 | | | 95.7 | | 95.7 | |
| 224 | Approved by FSA Final | 10/1/2005 | 9/30/2020 | 169 | | | 169 | 19.1 | 188.1 | |
| 225 | Expired | 12/1/2005 | 9/30/2016 | | | | | | | |
| 226 | Expired | 5/1/2005 | 9/30/2015 | | | | | | | |
| 227 | Expired | 1/1/2006 | 9/30/2016 | | | | | | | |
| 228 | Contract Approved but Withdrawn | | | | | | | | | |
| 229 | Expired | 11/1/2005 | 9/30/2016 | | | | | | | |
| 230 | Approved by FSA Final | 1/1/2006 | 9/30/2020 | | | 134.9 | 134.9 | | 134.9 | |
| 231 | Contract Approved but Withdrawn | | | | | | | | | |
| 232 | Approved by FSA Final | 1/1/2006 | 9/30/2020 | | 56 | | 56 | | 56 | |
| 233 | Expired | 1/1/2006 | 9/30/2016 | | | | | | | |

| ID | Status | Start Date | End Date | Ground- water Only Acres | Surface Water Only Acres | Comingled Acres | Total Irrigated Acres | Non- Irrigated Acres | Total Acres | Date Cancelled |
|-----|--|------------|-----------|-----------------------------------|-----------------------------------|--------------------|-----------------------------|----------------------------|----------------|-------------------|
| 234 | Approved by FSA Final | 11/1/2005 | 9/30/2020 | | 181.4 | | 181.4 | | 181.4 | |
| 235 | Approved by FSA Final | 12/1/2005 | 9/30/2020 | 46.1 | | | 46.1 | | 46.1 | |
| 236 | Expired | 1/1/2006 | 9/30/2016 | | | | | | | |
| 237 | Contract Withdrawn | | | | | | | | | |
| 238 | Contract Approved but Withdrawn | | | | | | | | | |
| 239 | Contract Approved but Withdrawn | | | | | | | | | |
| 240 | Contract Approved but Withdrawn | | | | | | | | | |
| 241 | Expired | 11/1/2005 | 9/30/2016 | | | | | | | |
| 242 | Approved by FSA Final | 10/1/2005 | 9/30/2020 | | 26.6 | | 26.6 | | 26.6 | |
| 243 | Approved by FSA Final | 10/1/2005 | 9/30/2020 | | 37.9 | | 37.9 | | 37.9 | |
| 248 | Approved by FSA Final | 11/1/2005 | 9/30/2020 | 73.8 | 10.1 | 49.9 | 133.8 | 6.9 | 140.7 | |
| 249 | Approved by FSA Final | 11/1/2005 | 9/30/2020 | | 22.9 | | 22.9 | | 22.9 | |
| 250 | Cancelled After Payment | 1/1/2006 | 9/30/2020 | | | | | | | 4/26/2007 |
| 251 | Expired | 10/1/2005 | 9/30/2016 | | | | | | | |
| 252 | Expired | 12/1/2005 | 9/30/2016 | | | | | | | |
| 253 | Approved by FSA Final | 10/1/2005 | 9/30/2020 | | | 24 | 24 | | 24 | |
| 254 | Cancelled After Payment | 1/1/2006 | 9/30/2020 | | | | | _ | | 6/29/2007 |

| ID | Status | Start Date | End Date | Ground- water Only Acres | Surface Water Only Acres | Comingled Acres | Total Irrigated Acres | Non- Irrigated Acres | Total Acres | Date Cancelled |
|-----|--|------------|-----------|-----------------------------------|-----------------------------------|--------------------|-----------------------------|----------------------------|----------------|-------------------|
| 255 | Cancelled After Payment | 10/1/2005 | 9/30/2020 | | | | | | | 3/31/2008 |
| 256 | Approved by FSA Final | 1/1/2006 | 9/30/2020 | 1.6 | | 41.7 | 43.3 | | 43.3 | |
| 257 | Approved by FSA Final | 11/1/2005 | 9/30/2020 | 7.6 | | | 7.6 | | 7.6 | |
| 258 | Approved by FSA Final | 10/1/2005 | 9/30/2020 | 7 | | | 7 | | 7 | |
| 259 | Expired | 8/1/2005 | 9/30/2015 | | | | | | | |
| 260 | Approved by FSA Final | 9/1/2005 | 9/30/2019 | 75.5 | | | 75.5 | | 75.5 | |
| 261 | Approved by FSA Final | 10/1/2005 | 9/30/2020 | 336.5 | | | 336.5 | | 336.5 | |
| 262 | Approved by FSA Final | 12/1/2005 | 9/30/2020 | 120 | | | 120 | 12.4 | 132.4 | |
| 263 | Contract Approved but Withdrawn | | | | | | | | | |
| 264 | Approved by FSA Final | 10/1/2005 | 9/30/2020 | 70.7 | | | 70.7 | 2.1 | 72.8 | |
| 265 | Approved by FSA Final | 12/1/2005 | 9/30/2020 | 125.4 | | | 125.4 | 7.8 | 133.2 | |
| 266 | Expired | 6/1/2005 | 9/30/2016 | | | | | | | |
| 267 | Approved by FSA Final | 12/1/2005 | 9/30/2020 | 224.7 | | | 224.7 | | 224.7 | |
| 268 | Contract Withdrawn | | | | | | | | | |
| 269 | Approved by FSA Final | 6/1/2005 | 9/30/2019 | 67.6 | | | 67.6 | | 67.6 | |
| 270 | Cancelled After Payment | 11/1/2005 | 9/30/2020 | | | | | | | 10/29/2012 |
| 271 | Approved by FSA Final | 8/1/2005 | 9/30/2019 | 20 | | | 20 | | 20 | |
| 272 | Cancelled After Payment | 12/1/2005 | 9/30/2020 | | | | | | | 11/19/2012 |

| ID | Status | Start Date | End Date | Ground- water Only Acres | Surface Water Only Acres | Comingled Acres | Total Irrigated Acres | Non- Irrigated Acres | Total Acres | Date Cancelled |
|-----|--|------------|-----------|-----------------------------------|-----------------------------------|--------------------|-----------------------------|----------------------------|----------------|-------------------|
| 273 | Approved by FSA Final | 12/1/2005 | 9/30/2020 | 135.4 | | | 135.4 | | 135.4 | |
| 274 | Approved by FSA Final | 11/1/2005 | 9/30/2020 | 258.7 | | | 258.7 | 14 | 272.7 | |
| 275 | Approved by FSA Final | 6/1/2005 | 9/30/2019 | 24.7 | | | 24.7 | | 24.7 | |
| 276 | Approved by FSA Final | 11/1/2005 | 9/30/2020 | 181 | | | 181 | | 181 | |
| 277 | Approved by FSA Final | 6/1/2005 | 9/30/2019 | 65.5 | | | 65.5 | | 65.5 | |
| 278 | Approved by FSA Final | 6/1/2005 | 9/30/2019 | 78.3 | | | 78.3 | | 78.3 | |
| 279 | Approved by FSA Final | 11/1/2005 | 9/30/2020 | 140.3 | | | 140.3 | 32.3 | 172.6 | |
| 280 | Contract Approved but Withdrawn | | | | | | | | | |
| 281 | Approved by FSA Final | 11/1/2005 | 9/30/2020 | | 44.4 | | 44.4 | | 44.4 | |
| 282 | Approved by FSA Final | 1/1/2006 | 9/30/2020 | 1.5 | | 22.6 | 24.1 | | 24.1 | |
| 283 | Approved by FSA Final | 1/1/2006 | 9/30/2020 | | | 37.5 | 37.5 | | 37.5 | |
| 284 | Approved by FSA Final | 1/1/2006 | 9/30/2020 | 3.5 | | 58.1 | 61.6 | | 61.6 | |
| 285 | Approved by FSA Final | 2/1/2006 | 9/30/2020 | | | 4.8 | 4.8 | | 4.8 | |
| 286 | Expired | 1/1/2006 | 9/30/2016 | | | | | | | |
| 288 | Approved by FSA Final | 9/1/2005 | 9/20/2019 | | 14.9 | | 14.9 | | 14.9 | |
| 289 | Expired | 10/1/2005 | 9/30/2016 | | | | | | | |
| 290 | Expired | 10/1/2005 | 9/30/2016 | | | | | | | |
| 291 | Expired | 10/1/2005 | 9/30/2016 | | | | | | | |
| 292 | Cancelled After Payment | 10/1/2005 | 9/30/2020 | | | | | | | 11/27/2012 |

| ID | Status | Start Date | End Date | Ground- water Only Acres | Surface Water Only Acres | Comingled Acres | Total Irrigated Acres | Non- Irrigated Acres | Total Acres | Date Cancelled |
|-----|--|------------|-----------|-----------------------------------|-----------------------------------|--------------------|-----------------------------|----------------------------|----------------|-------------------|
| 293 | Withdrawn | 10/1/2005 | 5/7/2010 | | | | | | | |
| 294 | Expired | 11/1/2005 | 9/30/2016 | | | | | | | |
| 295 | Expired | 10/1/2005 | 9/30/2015 | | | | | | | |
| 296 | Expired | 10/1/2005 | 9/30/2016 | | | | | | | |
| 297 | Approved by FSA Final | 10/1/2005 | 9/30/2020 | 390.6 | | | 390.6 | | 390.6 | |
| 298 | Approved by FSA Final | 11/1/2005 | 9/30/2020 | 43.9 | | | 43.9 | | 43.9 | |
| 299 | Approved by FSA Final | 11/1/2005 | 9/30/2020 | 18.9 | | | 18.9 | | 18.9 | |
| 300 | Approved by FSA Final | 9/1/2005 | 9/30/2019 | 13.8 | | | 13.8 | | 13.8 | |
| 301 | Approved by FSA Final | 8/1/2005 | 9/30/2019 | | 25.4 | | 25.4 | | 25.4 | |
| 302 | Expired | 10/1/2005 | 9/30/2015 | | | | | | | |
| 303 | Approved by FSA Final | 1/1/2006 | 9/30/2020 | 118.6 | | | 118.6 | | 118.6 | |
| 304 | Contract Approved but Withdrawn | | | | | | | | | |
| 305 | Contract Approved but Withdrawn | | | | | | | | | |
| 306 | Contract Approved but Withdrawn | | | | | | | | | |
| 307 | Approved by FSA Final | 6/1/2005 | 9/30/2019 | 79.5 | | | 79.5 | | 79.5 | |
| 308 | Approved by FSA Final | 12/1/2005 | 9/30/2020 | 82.2 | | | 82.2 | | 82.2 | |
| 309 | Contract Approved but Withdrawn | | | | | | | | | |

| ID | Status | Start Date | End Date | Ground- water Only Acres | Surface Water Only Acres | Comingled Acres | Total Irrigated Acres | Non- Irrigated Acres | Total Acres | Date Cancelled |
|-----|--|------------|-----------|-----------------------------------|-----------------------------------|--------------------|-----------------------------|----------------------------|----------------|-------------------|
| 310 | Contract Approved but Withdrawn | | | | | | | | | |
| 311 | Contract Approved but Withdrawn | | | | | | | | | |
| 312 | Contract Approved but Withdrawn | | | | | | | | | |
| 313 | Contract Approved but Withdrawn | | | | | | | | | |
| 314 | Approved by FSA Final | 12/1/2005 | 9/30/2020 | 96.9 | | | 96.9 | | 96.9 | |
| 315 | Contract Approved but Withdrawn | | | | | | | | | |
| 316 | Approved by FSA Final | 10/1/2005 | 9/30/2020 | 60.7 | | 18.6 | 79.3 | 10 | 89.3 | |
| 317 | Approved by FSA Final | 11/1/2005 | 9/30/2020 | 23.4 | | 125 | 148.4 | | 148.4 | |
| 318 | Approved by FSA Final | 1/1/2006 | 9/30/2020 | 4.5 | | 173 | 177.5 | | 177.5 | |
| 319 | Approved by FSA Final | 11/1/2005 | 9/30/2020 | 15.9 | | | 15.9 | | 15.9 | |
| 320 | Approved by FSA Final | 10/1/2005 | 9/30/2020 | | 8 | | 8 | | 8 | |
| 321 | Contract Withdrawn | | | | | | | | | |
| 322 | Approved by FSA Final | 10/1/2005 | 9/30/2020 | 33.9 | | | 33.9 | | 33.9 | |
| 323 | Approved by FSA Final | 11/1/2005 | 9/30/2020 | 121 | | | 121 | | 121 | |

| ID | Status | Start Date | End Date | Ground- water Only Acres | Surface Water Only Acres | Comingled Acres | Total Irrigated Acres | Non- Irrigated Acres | Total Acres | Date Cancelled |
|-----|--|------------|-----------|-----------------------------------|-----------------------------------|--------------------|-----------------------------|----------------------------|----------------|-------------------|
| 324 | Contract Approved but Withdrawn | | | | | | | | | |
| 325 | Contract Withdrawn | | | | | | | | | |
| 326 | Approved by FSA Final | 11/1/2005 | 9/30/2020 | 128 | | | 128 | 15 | 143 | |
| 327 | Approved by FSA Final | 10/1/2005 | 9/30/2020 | 124.5 | | | 124.5 | | 124.5 | |
| 328 | Cancelled After Payment | 10/1/2005 | 9/30/2020 | | | | | | | 5/19/2008 |
| 329 | Approved by FSA Final | 12/1/2005 | 9/30/2020 | 197 | | | 197 | | 197 | |
| 330 | Approved by FSA Final | 12/1/2005 | 9/30/2020 | 9.3 | | | 9.3 | | 9.3 | |
| 331 | Contract Approved but Withdrawn | | | | | | | | | |
| 332 | Contract Approved but Withdrawn | | | | | | | | | |
| 333 | Contract Approved but Withdrawn | | | | | | | | | |
| 334 | Approved by FSA Final | 11/1/2005 | 9/30/2020 | | 40.5 | 21 | 61.5 | | 61.5 | |
| 335 | Approved by FSA Final | 7/1/2005 | 9/30/2019 | 110.8 | | | 110.8 | | 110.8 | |
| 336 | Approved by FSA Final | 6/1/2005 | 9/30/2019 | 85.9 | | | 85.9 | | 85.9 | |
| 337 | Contract Approved but Withdrawn | | | | | | | | | |
| 338 | Approved by FSA Final | 1/1/2006 | 9/30/2020 | | 37.8 | | 37.8 | | 37.8 | |

| ID | Status | Start Date | End Date | Ground- water Only Acres | Surface Water Only Acres | Comingled Acres | Total Irrigated Acres | Non- Irrigated Acres | Total Acres | Date Cancelled |
|-----|-------------------------------|------------|-----------|-----------------------------------|-----------------------------------|--------------------|-----------------------------|----------------------------|----------------|-------------------|
| 339 | Approved by FSA Final | 1/1/2006 | 9/30/2020 | | 97 | | 97 | 6 | 103 | |
| 340 | Expired | 6/1/2005 | 9/30/2015 | | | | | | | |
| 341 | Approved by FSA Final | 11/1/2005 | 9/30/2020 | | 222.5 | | 222.5 | | 222.5 | |
| 342 | Approved by FSA Final | 3/1/2006 | 9/30/2020 | 106.7 | | | 106.7 | | 106.7 | |
| 343 | Approved by FSA Final | 7/1/2005 | 9/30/2019 | 260.6 | | | 260.6 | | 260.6 | |
| 344 | Cancelled After Payment | 1/1/2006 | 9/30/2020 | | | | | | | 3/8/2012 |
| 345 | Cancelled After Payment | 1/1/2006 | 9/30/2020 | | | | | | | 3/8/2012 |
| 346 | Cancelled After Payment | 1/1/2006 | 9/30/2020 | | | | | | | 3/8/2012 |
| 347 | Approved by FSA Final | 1/1/2006 | 9/30/2020 | 41.6 | | 20 | 61.6 | | 61.6 | |
| 348 | Approved by FSA Final | 1/1/2006 | 9/30/2020 | 104.3 | | | 104.3 | | 104.3 | |
| 349 | Approved by FSA Final | 11/1/2005 | 9/30/2020 | 25.13 | 22.57 | | 47.7 | | 47.7 | |
| 350 | Expired | 11/1/2005 | 9/30/2016 | | | | | | | |
| 351 | Approved by FSA Final | 11/1/2005 | 9/30/2020 | | | 144.3 | 144.3 | | 144.3 | |
| 352 | Approved by FSA Final | 1/1/2006 | 9/30/2020 | | 25.4 | 154.7 | 180.1 | | 180.1 | |
| 353 | Approved by FSA Final | 1/1/2006 | 9/30/2020 | | | 62.5 | 62.5 | | 62.5 | |
| 354 | Approved by FSA Final | 1/1/2006 | 9/30/2020 | | 2.8 | 59.3 | 67.1 | | 62.1 | |
| 355 | Approved by FSA Final | 1/1/2006 | 9/30/2020 | | | 177.1 | 177.1 | | 177.1 | |
| 356 | Approved by FSA Final | 1/1/2006 | 9/30/2020 | | 67.7 | | 67.7 | | 67.7 | |

| ID | Status | Start Date | End Date | Ground- water Only Acres | Surface Water Only Acres | Comingled Acres | Total Irrigated Acres | Non- Irrigated Acres | Total Acres | Date Cancelled |
|-----|-------------------------------|------------|-----------|-----------------------------------|-----------------------------------|--------------------|-----------------------------|----------------------------|----------------|-------------------|
| 361 | Expired | 2/1/2006 | 9/30/2016 | | | | | | | |
| 362 | Expired | 1/1/2006 | 9/30/2016 | | | | | | | |
| 363 | Expired | 12/1/2005 | 9/30/2016 | | | | | | | |
| 364 | Approved by FSA Final | 11/1/2005 | 9/30/2020 | 1.52 | | 100.88 | 102.4 | | 102.4 | |
| 365 | Approved by FSA Final | 1/1/2006 | 9/30/2020 | | 221.7 | | 221.7 | | 221.7 | |
| 366 | Approved by FSA Final | 11/1/2005 | 9/30/2020 | 44.7 | | | 44.7 | | 44.7 | |
| 367 | Approved by FSA Final | 1/1/2006 | 9/30/2020 | 16.2 | | 73.2 | 89.4 | | 89.4 | |
| 368 | Approved by FSA Final | 1/1/2006 | 9/30/2020 | 255 | | | 255 | | 255 | |
| 369 | Expired | 12/1/2005 | 9/30/2016 | | | | | | | |
| 370 | Approved by FSA Final | 1/1/2006 | 9/30/2020 | | 127.8 | | 127.8 | 18.5 | 146.3 | |
| 371 | Contract Withdrawn | | | | | | | | | |
| 372 | Approved by FSA Final | 10/1/2005 | 9/30/2020 | | 56.9 | | 56.9 | | 56.9 | |
| 373 | Approved by FSA Final | 10/1/2005 | 1/30/2020 | | 37.7 | | 37.7 | | 37.7 | |
| 374 | Approved by FSA Final | 10/1/2005 | 9/30/2020 | | 18.9 | | 18.9 | | 18.9 | |
| 375 | Approved by FSA Final | 10/1/2005 | 9/30/2020 | | 42 | | 42 | | 42 | |
| 376 | Cancelled After Payment | 1/1/2006 | 9/30/2016 | | | Cancelled for I | noncomplianc | e | | 10/30/2008 |
| 377 | Cancelled After Payment | 1/1/2006 | 9/30/2016 | | | | | | | 10/30/2008 |
| 378 | Approved by FSA Final | 10/1/2005 | 9/30/2020 | 60.9 | | | 60.9 | | 60.9 | |
| 379 | Approved by FSA Final | 1/1/2006 | 9/30/2020 | | | 22.3 | 22.3 | | 22.3 | |

| ID | Status | Start Date | End Date | Ground- water Only Acres | Surface Water Only Acres | Comingled Acres | Total Irrigated Acres | Non- Irrigated Acres | Total Acres | Date Cancelled |
|-----|--|------------|-----------|-----------------------------------|-----------------------------------|--------------------|-----------------------------|----------------------------|----------------|-------------------|
| 380 | Approved by FSA Final | 11/1/2005 | 9/30/2020 | 91.4 | | | 91.4 | | 91.4 | |
| 381 | Expired | 11/1/2005 | 9/30/2016 | | | | | | | |
| 382 | Approved by FSA Final | 1/1/2006 | 9/30/2020 | | 53.9 | | 53.9 | | 53.9 | |
| 383 | Expired | 12/1/2005 | 9/30/2016 | | | | | | | |
| 384 | Approved by FSA Final | 12/1/2005 | 9/30/2020 | | | 56.8 | 56.8 | | 56.8 | |
| 385 | Approved by FSA Final | 12/1/2005 | 9/30/2020 | | 134.9 | | 134.9 | | 134.9 | |
| 395 | Approved by FSA Final | 6/1/2005 | 9/30/2019 | 54.3 | | | 54.3 | | 54.3 | |
| 396 | Contract Approved but Withdrawn | | | | | | | | | |
| 397 | Approved by FSA Final | 8/1/2005 | 9/30/2019 | | 58.8 | | 58.8 | | 58.8 | |
| 398 | Approved by FSA Final | 3/1/2006 | 9/30/2020 | | 14 | | 14 | | 14 | |
| 399 | Approved by FSA Final | 6/1/2005 | 9/30/2019 | 134.7 | | | 134.7 | | 134.7 | |
| 400 | Expired | 12/1/2005 | 9/30/2016 | | | | | | | |
| 401 | Expired | 1/1/2006 | 9/30/2016 | | | | | | | |
| 402 | Approved by FSA Final | 11/1/2005 | 9/30/2020 | 49.7 | | | 49.7 | | 49.7 | |
| 403 | Contract Withdrawn | | | | | | | | | |
| 404 | Expired | 1/1/2006 | 9/30/2016 | | | | | | | |
| 405 | Expired | 11/1/2005 | 9/30/2016 | | | | | | | |
| 406 | Expired | 1/1/2006 | 9/30/2016 | | | | | | | |
| 407 | Cancelled After Payment | 11/1/2005 | 9/30/2020 | | | | | | | 10/8/2008 |

| ID | Status | Start Date | End Date | Ground- water Only Acres | Surface Water Only Acres | Comingled Acres | Total Irrigated Acres | Non- Irrigated Acres | Total Acres | Date Cancelled |
|-----|--|------------|-----------|-----------------------------------|-----------------------------------|--------------------|-----------------------------|----------------------------|----------------|-------------------|
| 408 | Approved by FSA Final | 11/1/2005 | 9/30/2020 | | 0.7 | 43 | 43.7 | | 43.7 | |
| 409 | Approved by FSA Final | 12/1/2005 | 9/30/2020 | 315.6 | | | 315.6 | 25.1 | 340.7 | |
| 410 | Approved by FSA Final | 11/1/2005 | 9/30/2019 | 112.8 | | | 112.8 | | 112.8 | |
| 411 | Approved by FSA Final | 12/1/2005 | 9/30/2020 | 46.4 | | | 46.4 | | 46.4 | |
| 412 | Expired | 1/1/2006 | 9/30/2016 | | | | | | | |
| 413 | Contract Withdrawn | | | | | | | | | |
| 414 | Expired | 1/1/2006 | 9/30/2016 | | | | | | | |
| 415 | Contract Approved but Withdrawn | | | | | | | | | |
| 416 | Contract Withdrawn | | | | | | | | | |
| 417 | Expired | 1/1/2006 | 9/30/2016 | | | | | | | |
| 418 | Expired | 1/1/2006 | 9/30/2016 | | | | | | | |
| 419 | Contract Approved but Withdrawn | | | | | | | | | |
| 420 | Expired | 11/1/2005 | 9/30/2016 | | | | | | | |
| 421 | Expired | 11/1/2005 | 9/30/2016 | | | | | | | |
| 422 | Contract Withdrawn | | | | | | | | | |
| 423 | Expired | 11/1/2005 | 9/30/2016 | | | | | | | |
| 424 | Expired | 12/1/2005 | 9/30/2016 | | _ | | | | _ | |
| 425 | Expired | 1/1/2006 | 9/30/2016 | | | | | | | |
| 426 | Expired | 1/1/2006 | 9/30/2016 | | | | | | | |
| 427 | Approved by FSA Final | 1/1/2006 | 9/30/2020 | 93 | | | 93 | | 93 | |

| ID | Status | Start Date | End Date | Ground- water Only Acres | Surface Water Only Acres | Comingled Acres | Total Irrigated Acres | Non- Irrigated Acres | Total Acres | Date Cancelled |
|-----|--|------------|-----------|-----------------------------------|-----------------------------------|--------------------|-----------------------------|----------------------------|----------------|-------------------|
| 428 | Expired | 10/1/2005 | 9/30/2016 | | | | | | | |
| 429 | Approved by FSA Final | 11/1/2005 | 9/30/2020 | 60.5 | | | 60.5 | 20.6 | 81.1 | |
| 430 | Approved by FSA Final | 11/1/2005 | 9/30/2020 | 52.5 | | | 52.5 | | 52.5 | |
| 431 | Approved by FSA Final | 11/1/2005 | 9/30/2020 | 109.3 | | | 109.3 | | 109.3 | |
| 432 | Approved by FSA Final | 11/1/2005 | 9/30/2020 | 96.7 | | | 96.7 | 15.6 | 112.3 | |
| 433 | Approved by FSA Final | 11/1/2005 | 9/30/2020 | 66.7 | | | 66.7 | 2.7 | 69.4 | |
| 434 | Expired | 11/1/2005 | 9/30/2016 | | | | | | | |
| 435 | Contract Approved but Withdrawn | | | | | | | | | |
| 436 | Contract Withdrawn | | | | | | | | | |
| 437 | Approved by FSA Final | 2/1/2006 | 9/30/2020 | 5.4 | | 60.1 | 65.5 | | 65.5 | |
| 438 | Rejected | 11/1/2005 | 9/30/2020 | | | | | | | |
| 439 | Approved by FSA Final | 10/1/2005 | 9/30/2020 | 275.2 | | | 275.2 | 24.7 | 299.9 | |
| 440 | Expired | 11/1/2005 | 9/30/2016 | | | | | | | |
| 441 | Approved by FSA Final | 12/1/2005 | 9/30/2020 | 205.8 | | | 205.8 | 28.8 | 234.6 | |
| 442 | Approved by FSA Final | 12/1/2005 | 9/30/2020 | 208.9 | | | 208.9 | | 208.9 | |
| 443 | Cancelled After Payment | 1/1/2006 | 9/30/2020 | | | | | | | 4/17/2012 |
| 444 | Approved by FSA Final | 1/1/2006 | 9/30/2020 | 99.5 | | 26 | 125.5 | | 125.5 | |
| 445 | Expired | 11/1/2005 | 9/30/2016 | | | | | | | |
| 446 | Expired | 12/1/2005 | 9/30/2016 | | | | | | | |

| ID | Status | Start Date | End Date | Ground- water Only Acres | Surface Water Only Acres | Comingled Acres | Total Irrigated Acres | Non- Irrigated Acres | Total Acres | Date Cancelled |
|-----|--------------------------|------------|-----------|-----------------------------------|-----------------------------------|--------------------|-----------------------------|----------------------------|----------------|-------------------|
| 447 | Approved by FSA Final | 10/1/2005 | 9/30/2020 | 92.5 | | | 92.5 | | 92.5 | |
| 448 | Approved by FSA Final | 12/1/2005 | 9/30/2020 | | 29.7 | | 29.7 | | 29.7 | |
| 449 | Approved by FSA Final | 12/1/2005 | 9/30/2020 | | 48.1 | | 48.1 | | 48.1 | |
| 450 | Contract Withdrawn | | | | | | | | | |
| 451 | Expired | 10/1/2005 | 9/30/2015 | | | | | | | |
| 452 | Approved by FSA Final | 12/1/2005 | 9/30/2020 | 99 | | | 99 | | 99 | |
| 456 | Approved by FSA Final | 12/1/2005 | 9/30/2020 | | 15 | | 15 | | 15 | |
| 457 | Approved by FSA Final | 1/1/2006 | 9/30/2020 | 5.8 | 18.4 | 158 | 182.2 | 12.4 | 194.6 | |
| 458 | Approved by FSA Final | 11/1/2005 | 9/30/2020 | | 48.4 | | 48.4 | | 48.4 | |
| 459 | Approved by FSA Final | 12/1/2005 | 9/30/2020 | | | 137.6 | 137.6 | 9.6 | 147.2 | |
| 460 | Expired | 1/1/2006 | 9/30/2016 | | | | | | | |
| 461 | Approved by FSA Final | 11/1/2005 | 9/30/2020 | 173.8 | | | 173.8 | 55.3 | 229.1 | |
| 462 | Approved by FSA Final | 11/1/2005 | 9/30/2020 | 3.1 | | 121.6 | 124.7 | | 124.7 | |
| 463 | Approved by FSA Final | 1/1/2006 | 9/30/2020 | 20.3 | | | 20.3 | | 20.3 | |
| 464 | Expired | 6/1/2005 | 9/30/2016 | | | | | | | |
| 465 | Expired | 6/1/2005 | 9/30/2016 | | | | | | | |
| 466 | Approved by FSA Final | 6/1/2005 | 9/30/2019 | 110.4 | | | 110.4 | | 110.4 | |
| 467 | Approved by FSA Final | 1/1/2006 | 9/30/2020 | 46.9 | 21 | 23.1 | 91 | | 91 | |
| 468 | Expired | 6/1/2005 | 9/30/2016 | | | | | | | |
| 469 | Expired | 12/1/2005 | 9/30/2016 | | | | | | | |
| 470 | Expired | 1/1/2006 | 9/30/2016 | | | | | | | |

| ID | Status | Start Date | End Date | Ground- water Only Acres | Surface Water Only Acres | Comingled Acres | Total Irrigated Acres | Non- Irrigated Acres | Total Acres | Date Cancelled |
|-----|--|------------|-----------|-----------------------------------|-----------------------------------|------------------------|-----------------------------|----------------------------|----------------|-------------------|
| | | | | 471-472 | Are Not CREI | ^o Contracts | | | | |
| 473 | Contract Withdrawn | | | | | | | | | |
| | | | | 474-487 | Are Not CREI | Contracts | | | | |
| 488 | Approved by FSA Final | 10/1/2005 | 9/30/2020 | | | 71.2 | 71.2 | | 71.2 | |
| | | | | 489-507 | Are Not CREI | ^o Contracts | | | | |
| 508 | Approved by FSA Final | 2/1/2006 | 9/30/2020 | 239.7 | | 41.2 | 280.9 | | 280.9 | |
| | | | | 509-522 | Are Not CREI | Contracts | | | | |
| 523 | Cancelled After Payment | 10/1/2005 | 9/30/2020 | | | | | | | 4/27/2009 |
| 524 | Cancelled After Payment | 10/1/2005 | 9/30/2020 | | | | | | | 5/24/2012 |
| | | | | 525 ls | Not a CREP | Contract | | | | |
| 526 | Approved by FSA Final | 10/1/2005 | 9/30/2020 | 84.9 | | | 84.9 | | 84.9 | |
| 527 | Contract Withdrawn | | | | | | | | | |
| | | | | 528 Is | Not a CREP | Contract | | | | |
| 529 | Contract Approved but Withdrawn | | | | | | | | | |
| 530 | Approved by FSA Final | 10/1/2005 | 9/30/2020 | 133.6 | | | 133.6 | 16.7 | 150.3 | |
| | | | | 531-534 | Are Not CREI | Contracts | | | | |
| 535 | Approved by FSA Final | 12/1/2005 | 9/30/2020 | | 108 | | 108 | | 108 | |

| ID | Status | Start Date | End Date | Ground- water Only Acres | Surface Water Only Acres | Comingled Acres | Total Irrigated Acres | Non- Irrigated Acres | Total Acres | Date Cancelled |
|-----|----------------------------|------------|-----------|-----------------------------------|-----------------------------------|------------------------|-----------------------------|----------------------------|----------------|-------------------|
| 536 | Expired | 11/1/2005 | 9/30/2016 | | | | | | | |
| 537 | Approved by FSA Final | 1/1/2006 | 9/30/2020 | | | 74.4 | 74.4 | | 74.4 | |
| | | | | 538-543 | Are Not CRE | Contracts | | | | |
| 544 | Approved by FSA Final | 1/1/2006 | 9/30/2020 | 190.13 | | | 190.13 | 8.98 | 199.11 | |
| | | | | 545-547 | Are Not CRE | Contracts | | | | |
| 548 | Approved by FSA Final | 10/1/2005 | 9/30/2020 | 126.9 | | | 126.9 | | 126.9 | |
| | | | | 549-552 | Are Not CRE | Contracts | | | | |
| 553 | Contract Withdrawn | | | | | | | | | |
| | | | | 554-561 | Are Not CRE | P Contracts | | | | |
| 562 | Approved by FSA Final | 11/1/2005 | 9/30/2020 | 167.2 | | | 167.2 | | 167.2 | |
| 563 | Approved by FSA Final | 10/1/2005 | 9/30/2020 | | | 120.1 | 120.1 | | 120.1 | |
| | | | | 564-565 | Are Not CRE | ^o Contracts | | | | |
| 566 | Approved by FSA Final | 10/1/2005 | 9/30/2020 | 35.2 | | 63.6 | 98.8 | | 98.8 | |
| | | | | 567 Is | Not a CREP | Contract | | | | |
| 568 | Approved by FSA Final | 10/1/2005 | 9/30/2020 | 78.5 | | | 78.5 | | 78.5 | |
| 569 | Approved by FSA Final | 11/1/2005 | 9/30/2020 | 94.3 | | | 94.3 | | 94.3 | |
| 570 | Approved by FSA Final | 10/1/2005 | 9/30/2020 | 60 | | | 60 | | 60 | |
| 571 | Approved by FSA Final | 1/1/2006 | 9/30/2020 | | 151.9 | | 151.9 | | 151.9 | |
| 572 | Approved by FSA Final | 1/1/2006 | 9/30/2020 | | 20.7 | | 20.7 | | 20.7 | |
| | 573 Is Not a CREP Contract | | | | | | | | | |

| ID | Status | Start Date | End Date | Ground- water Only Acres | Surface Water Only Acres | Comingled Acres | Total Irrigated Acres | Non- Irrigated Acres | Total Acres | Date Cancelled |
|-----|--|------------|-----------|-----------------------------------|-----------------------------------|--------------------|-----------------------------|----------------------------|----------------|-------------------|
| 574 | Expired | 1/1/2006 | 9/30/2016 | | | | | | | |
| 575 | Expired | 1/1/2005 | 9/30/2016 | | | | | | | |
| 576 | Contract Approved but Withdrawn | | | | | | | | | |
| 577 | Contract Approved but Withdrawn | | | | | | | | | |
| 578 | Approved by FSA Final | 10/1/2005 | 9/30/2020 | 107.8 | | | 107.8 | | 107.8 | |
| 579 | Expired | 11/1/2005 | 9/30/2016 | | | | | | | |
| | | | | 580-582 | Are Not CRE | P Contracts | | | | |
| 583 | Approved by FSA Final | 11/1/2005 | 9/30/2020 | 95.3 | | | 95.3 | | 95.3 | |
| 584 | Contract Approved but Withdrawn | | | | | | | | | |
| 585 | Expired | 11/1/2005 | 9/30/2016 | | | | | | | |
| 586 | Expired | 12/1/2005 | 9/30/2016 | | | | | | | |
| 587 | Expired | 1/1/2006 | 9/30/2016 | | | | | | | |
| 588 | Contract Approved but Withdrawn | | | | | | | | | |
| 589 | Approved by FSA Final | 10/1/2005 | 9/30/2020 | 135.2 | | | 135.2 | | 135.2 | |
| 590 | Approved by FSA Final | 11/1/2005 | 9/30/2020 | 28.6 | | | 28.6 | | 28.6 | |
| 591 | Expired | 11/1/2005 | 9/30/2016 | | | | | | | |
| 592 | Cancelled After Payment | 1/1/2006 | 9/30/2020 | | | | | | | |

| ID | Status | Start Date | End Date | Ground- water Only Acres | Surface Water Only Acres | Comingled Acres | Total Irrigated Acres | Non- Irrigated Acres | Total Acres | Date Cancelled |
|-----|--|------------|-----------|-----------------------------------|-----------------------------------|--------------------|-----------------------------|----------------------------|----------------|-------------------|
| 593 | Approved by FSA Final | 1/1/2006 | 9/30/2020 | | 103.2 | | 103.2 | | 103.2 | |
| | | | | 594 Is | Not a CREP | Contract | | | | |
| 595 | Contract Approved but Withdrawn | | | | | | | | | |
| 596 | Approved by FSA Final | 3/1/2006 | 9/30/2020 | 123.8 | | | 123.8 | 27 | 150.8 | |
| 597 | Approved by FSA Final | 11/1/2005 | 9/30/2020 | 167 | | | 167 | | 167 | |
| 598 | Approved by FSA Final | 1/1/2006 | 9/30/2020 | 45.6 | | | 45.6 | | 45.6 | |
| 599 | Expired | 12/1/2005 | 9/30/2016 | | | | | | | |
| 600 | Expired | 1/1/2006 | 9/30/2016 | | | | | | | |
| 601 | Expired | 11/1/2007 | 9/30/2016 | | | | | | | |
| 602 | Approved by FSA Final | 12/1/2005 | 9/30/2020 | 100.1 | | | 100.1 | 39.4 | 139.5 | |
| 603 | Approved by FSA Final | 1/1/2006 | 9/30/2020 | | | 78.4 | 78.4 | | 78.4 | |
| 604 | Contract Approved but Withdrawn | | | | | | | | | |
| 605 | Approved by FSA Final | 11/1/2005 | 9/30/2020 | 264.8 | | | 264.8 | 40.2 | 305 | |
| 606 | Approved by FSA Final | 11/1/2005 | 9/30/2020 | 139 | | | 139 | 7.5 | 146.5 | |
| 607 | Approved by FSA Final | 1/1/2006 | 9/30/2020 | 82.5 | | | 82.5 | | 82.5 | |
| 608 | Approved by FSA Final | 1/1/2006 | 9/30/2020 | | 28 | | 28 | | 28 | |
| 609 | Approved by FSA Final | 12/1/2005 | 9/30/2020 | 229.5 | | | 229.5 | 70.8 | 300.3 | |
| | | | | 610 ls | Not a CREP | Contract | | | | |

| ID | Status | Start Date | End Date | Ground- water Only Acres | Surface Water Only Acres | Comingled Acres | Total Irrigated Acres | Non- Irrigated Acres | Total Acres | Date Cancelled |
|-----|--|------------|-----------|-----------------------------------|-----------------------------------|--------------------|-----------------------------|----------------------------|----------------|-------------------|
| 611 | Approved by FSA Final | 11/1/2005 | 9/30/2020 | 116.5 | | | 116.5 | 6.9 | 123.4 | |
| 612 | Expired | 12/1/2005 | 9/30/2016 | | | | | | | |
| 613 | Contract Withdrawn | | | | | | | | | |
| 614 | Contract Withdrawn | | | | | | | | | |
| 615 | Expired | 10/1/2005 | 9/30/2015 | | | | | | | |
| 616 | Expired | 11/1/2005 | 9/30/2016 | | | | | | | |
| 617 | Expired | 11/1/2005 | 9/30/2016 | | | | | | | |
| 618 | Approved by FSA Final | 12/1/2005 | 9/30/2020 | 139.7 | | | 139.7 | | 139.7 | |
| 619 | Approved by FSA Final | 11/1/2005 | 9/30/2019 | 20.8 | | | 20.8 | | 20.8 | |
| 620 | Contract Withdrawn | | | | | | | | | |
| 621 | Expired | 10/1/2005 | 9/30/2016 | | | | | | | |
| | | | | 622 Is | Not a CREP | Contract | | | | |
| 623 | Approved by FSA Final | 2/1/2006 | 10/1/2020 | 98.8 | 41 | 16.2 | 156 | 2.2 | 158.2 | |
| 624 | Approved by FSA Final | 1/1/2006 | 9/30/2020 | 155.6 | | | 155.6 | 16.7 | 172.3 | |
| 625 | Contract Withdrawn | | | | | | | | | |
| 626 | Contract Approved but Withdrawn | | | | | | | | | |
| 627 | Approved by FSA Final | 2/1/2006 | 10/1/2020 | | 47 | | 47 | | 47 | |
| 628 | Approved by FSA Final | 1/1/2006 | 9/30/2020 | 252.3 | | | 252.3 | | 252.3 | |
| 629 | Approved by FSA Final | 1/1/2006 | 9/30/2020 | 126.4 | | | 126.4 | | 126.4 | |

| ID | Status | Start Date | End Date | Ground- water Only Acres | Surface Water Only Acres | Comingled Acres | Total Irrigated Acres | Non- Irrigated Acres | Total Acres | Date Cancelled |
|-----|--|------------|-----------|-----------------------------------|-----------------------------------|--------------------|-----------------------------|----------------------------|----------------|-------------------|
| 630 | Approved by FSA Final | 1/1/2006 | 9/30/2020 | | 31.5 | | 31.5 | | 31.5 | |
| 631 | Approved by FSA Final | 12/1/2005 | 9/30/2020 | 125.1 | | | 125.1 | | 125.1 | |
| 632 | Approved by FSA Final | 12/1/2005 | 9/30/2020 | 120.7 | | | 120.7 | | 120.7 | |
| 633 | Approved by FSA Final | 11/1/2005 | 9/30/2020 | 224.8 | | | 224.8 | | 224.8 | |
| 634 | Contract Approved but Withdrawn | | | | | | | | | |
| 635 | Contract Approved but Withdrawn | | | | | | | | | |
| 636 | Contract Approved but Withdrawn | 1/1/2006 | 9/30/2016 | | | | | | | |
| 637 | Approved by FSA Final | 12/1/2005 | 9/30/2020 | 126.7 | | | 126.7 | | 126.7 | |
| | | | | 638 Is | Not a CREP | Contract | | | | |
| 639 | Approved by FSA Final | 5/1/2006 | 9/30/2020 | | 78 | | 78 | | 78 | |
| 640 | Expired | 12/1/2005 | 9/30/2016 | | | | | | | |
| 641 | Approved by FSA Final | 11/1/2005 | 9/30/2020 | | 110.1 | | 110.1 | | 110.1 | |
| 642 | Contract Withdrawn | 2/1/2006 | 9/30/2016 | | | | | | | |
| 643 | Contract Approved but Withdrawn | 2/1/2006 | 9/30/2016 | | | | | | | |
| 644 | Cancelled After Payment | 12/1/2005 | 9/30/2020 | | | | | | | |

| ID | Status | Start Date | End Date | Ground- water Only Acres | Surface Water Only Acres | Comingled Acres | Total Irrigated Acres | Non- Irrigated Acres | Total Acres | Date Cancelled |
|-----|--|------------|-----------|-----------------------------------|-----------------------------------|--------------------|-----------------------------|----------------------------|----------------|-------------------|
| 645 | Contract Approved but Withdrawn | | | | | | | | | |
| 646 | Contract Approved but Withdrawn | | | | | | | | | |
| 647 | Contract Withdrawn | | | | | | | | | |
| 648 | Approved by FSA Final | 6/1/2006 | 9/30/2020 | 38.4 | | 111.4 | 149.8 | | 149.8 | |
| 649 | Cancelled After Payment | 11/1/2005 | 9/30/2020 | | | | | | | |
| 650 | Approved by FSA Final | 12/1/2005 | 9/30/2020 | 309 | | | 309 | 2.2 | 311.2 | |
| 651 | Contract Withdrawn | | | | | | | | | |
| 652 | Contract Approved but Withdrawn | 3/1/2006 | 9/30/2020 | | | | | | | |
| 653 | Contract Approved but Withdrawn | 3/1/2006 | 9/30/2020 | | | | | | | |
| 654 | Expired | 4/1/2006 | 9/30/2016 | | | | | | | |
| 655 | Approved by FSA Final | 2/1/2006 | 9/30/2020 | 209.6 | | | 209.6 | | 209.6 | |
| 656 | Approved by FSA Final | 12/1/2005 | 9/30/2020 | 126.3 | | | 126.3 | | 126.3 | |
| 657 | Approved by FSA Final | 2/1/2006 | 9/30/2020 | | 43.3 | | 43.3 | | 43.3 | |
| 658 | Approved by FSA Final | 12/1/2005 | 9/30/2020 | 121.4 | | | 121.4 | 27.1 | 148.5 | |
| 659 | Contract Approved but Withdrawn | | | | | | | | | |

| ID | Status | Start Date | End Date | Ground- water Only Acres | Surface Water Only Acres | Comingled Acres | Total Irrigated Acres | Non- Irrigated Acres | Total Acres | Date Cancelled |
|-----|--|------------|-----------|-----------------------------------|-----------------------------------|--------------------|-----------------------------|----------------------------|----------------|-------------------|
| 660 | Expired | 1/1/2006 | 9/30/2016 | | | | | | | |
| 661 | Approved by FSA Final | 1/1/2006 | 9/30/2020 | 232.7 | | | 232.7 | | 232.7 | |
| 662 | Approved by FSA Final | 11/1/2006 | 9/30/2021 | | | 61.9 | 61.9 | | 61.9 | |
| 663 | Expired | 2/1/2006 | 9/30/2016 | | | | | | | |
| 664 | Cancelled After Payment | 2/1/2006 | 9/30/2016 | | | Cancelled for | noncomplianc | e | | 4/11/2016 |
| 665 | Approved by FSA Final | 4/1/2006 | 9/30/2020 | | | 30.2 | 30.2 | 10.1 | 40.3 | |
| 666 | Approved by FSA Final | 12/1/2005 | 9/30/2020 | 90.6 | | | 90.6 | 10.5 | 101.1 | |
| 667 | Cancelled After Payment | 5/1/2006 | 9/30/2020 | | | | | | | 6/19/2018 |
| 668 | Contract Withdrawn | | | | | | | | | |
| 669 | Cancelled After Payment | 12/1/2005 | 9/30/2020 | | | | | | | 12/30/2012 |
| 670 | Contract Approved but Withdrawn | | | | | | | | | |
| 671 | Approved by FSA Final | 1/1/2006 | 9/30/2020 | | 11.1 | 34.8 | 45.9 | | 45.9 | |
| 672 | Approved by FSA Final | 1/1/2006 | 9/30/2020 | | | 119.9 | 119.9 | | 119.9 | |
| 673 | Expired | 1/1/2006 | 9/30/2016 | | _ | | | | | |
| | | | | 674 is | not a CREP | Contract | | | | |
| 675 | Approved by FSA Final | 1/1/2006 | 9/30/2020 | 455.5 | | | 455.5 | | 455.5 | |
| 676 | Cancelled After Payment | 1/1/2006 | 9/30/2020 | | | | | | | 12/27/2012 |

| ID | Status | Start Date | End Date | Ground- water Only Acres | Surface Water Only Acres | Comingled Acres | Total Irrigated Acres | Non- Irrigated Acres | Total Acres | Date Cancelled |
|-----|--|------------|-----------|-----------------------------------|-----------------------------------|--------------------|-----------------------------|----------------------------|----------------|-------------------|
| 677 | Contract Approved but Withdrawn | | | | | | | | | |
| 678 | Expired | 2/1/2006 | 9/30/2016 | | | | | | | |
| 679 | Approved by FSA Final | 2/1/2006 | 9/30/2020 | 180 | | | 180 | 19.3 | 199.3 | |
| 680 | Expired | 2/1/2006 | 9/30/2016 | | | | | | | |
| 681 | Approved by FSA Final | 1/1/2006 | 9/30/2020 | 28.1 | | | 28.1 | | 28.1 | |
| 682 | Approved by FSA Final | 2/1/2006 | 9/30/2020 | 133.2 | | | 133.2 | 14.8 | 148 | |
| 683 | Approved by FSA Final | 1/1/2006 | 9/30/2020 | 136.7 | | | 136.7 | 19.5 | 156.2 | |
| 684 | Approved by FSA Final | 4/1/2006 | 9/30/2020 | 22.8 | | | 22.8 | | 22.8 | |
| 685 | Approved by FSA Final | 3/1/2006 | 9/30/2020 | 8.9 | | | 8.9 | | 8.9 | |
| 686 | Approved by FSA Final | 3/1/2006 | 9/30/2020 | 80.1 | | | 80.1 | | 80.1 | |
| 687 | Expired | 4/1/2006 | 9/30/2016 | | | | | | | |
| 688 | Expired | 7/1/2006 | 9/30/2016 | | | | | | | |
| 689 | Cancelled | 3/1/2006 | 9/30/2020 | | | | | | | 3/24/2015 |
| 690 | Contract Approved but Withdrawn | | | | | | | | | |
| 691 | Contract Approved but Withdrawn | | | | | | | | | |
| 692 | Contract Approved but Withdrawn | | | | | | | | | |
| 693 | Expired | 3/1/2006 | 9/30/2016 | | | | | | | |

| ID | Status | Start Date | End Date | Ground- water Only Acres | Surface Water Only Acres | Comingled Acres | Total Irrigated Acres | Non- Irrigated Acres | Total Acres | Date Cancelled |
|-----|--|------------|-----------|-----------------------------------|-----------------------------------|--------------------|-----------------------------|----------------------------|----------------|-------------------|
| 694 | Approved by FSA Final | 10/1/2006 | 9/30/2021 | 133.3 | | | 133.3 | 19.7 | 153 | |
| 695 | Expired | 10/1/2006 | 9/30/2016 | | | | | | | |
| 696 | Contract Approved but Withdrawn | | | | | | | | | |
| 697 | Contract Approved but Withdrawn | | | | | | | | | |
| 698 | Approved by FSA Final | 10/1/2006 | 9/30/2021 | 4.5 | | 80.5 | 85 | | 85 | |
| 699 | Approved by FSA Final | 3/1/2006 | 9/30/2020 | 23.2 | | | 23.2 | | 23.2 | |
| 700 | Contract Withdrawn | | | | | | | | | |
| 701 | Approved by FSA Final | 4/1/2008 | 9/30/2022 | | | 23.1 | 23.1 | | 23.1 | |
| 702 | Approved by FSA Final | 4/1/2008 | 9/30/2022 | | 22.5 | | 22.5 | | 22.5 | |
| 703 | Cancelled After Payment | 4/1/2008 | 9/30/2022 | | | | | | | 7/18/2014 |
| 704 | Contract Withdrawn | | | | | | | | | |
| 705 | Contract Withdrawn | | | | | | | | | |
| 706 | Approved by FSA Final | 4/1/2008 | 9/30/2022 | | 106.8 | | 106.8 | | 106.8 | |
| 707 | Contract Withdrawn | | | | | | | | | |
| 708 | Contract Withdrawn | | | | | | | | | |
| 709 | Contract Withdrawn | | | | | | | | | |
| 710 | Contract Withdrawn | | | | | | | | | |

| ID | Status | Start Date | End Date | Ground- water Only Acres | Surface Water Only Acres | Comingled Acres | Total Irrigated Acres | Non- Irrigated Acres | Total Acres | Date Cancelled |
|-----|--|------------|-----------|-----------------------------------|-----------------------------------|--------------------|-----------------------------|----------------------------|----------------|-------------------|
| 711 | Contract Withdrawn | | | | | | | | | |
| 712 | Contract Approved but Withdrawn | | | | | | | | | |
| 713 | Approved by FSA Final | 10/1/2008 | 9/30/2023 | | 36.6 | | 36.6 | | 36.6 | |
| 714 | Approved by FSA Final | 10/1/2008 | 9/30/2018 | | 140.3 | | 140.3 | | 140.3 | |
| 715 | Contract Withdrawn | | | | | | | | | |
| 716 | Contract Withdrawn | | | | | | | | | |
| 717 | Contract Withdrawn | | | | | | | | | |
| 718 | Approved by FSA Final | 4/1/2006 | 9/30/2020 | 63.9 | | | 63.9 | | 63.9 | |
| 719 | Contract Withdrawn | | | | | | | | | |
| 720 | Approved by FSA Final | 4/1/2006 | 9/30/2020 | 40 | | | 40 | | 40 | |
| 721 | Expired | 5/1/2006 | 9/30/2016 | | | | | | | |
| 722 | Approved by FSA Final | 10/1/2006 | 9/30/2021 | 13.7 | | | 13.7 | | 13.7 | |
| 723 | Cancelled After Payment | 4/1/2006 | 9/30/2020 | 327.4 | | | 327.4 | 37.8 | 365.2 | |
| 724 | Expired | 3/1/2006 | 9/30/2016 | | | | | | | |
| 725 | Expired | 3/1/2006 | 9/30/2016 | | | | | | | |
| 726 | Expired | 8/1/2006 | 9/30/2016 | | | | | | | |
| 727 | Contract Approved but Withdrawn | | | | | | | | | |

| ID | Status | Start Date | End Date | Ground- water Only Acres | Surface Water Only Acres | Comingled Acres | Total Irrigated Acres | Non- Irrigated Acres | Total Acres | Date Cancelled |
|-----|--|------------|-----------|-----------------------------------|-----------------------------------|--------------------|-----------------------------|----------------------------|----------------|-------------------|
| 728 | Contract Approved but Withdrawn | | | | | | | | | |
| 729 | Expired | 4/1/2006 | 9/30/2016 | | | | | | | |
| 730 | Approved by FSA Final | 7/1/2006 | 9/30/2020 | 47.7 | | | 47.7 | | 47.7 | |
| 731 | Expired | 10/1/2006 | 9/30/2016 | | | | | | | |
| 732 | Expired | 6/1/2006 | 9/30/2016 | | | | | | | |
| 733 | Expired | 5/1/2006 | 9/30/2016 | | | | | | | |
| 734 | Approved by FSA Final | 1/1/2007 | 9/30/2021 | 70.8 | | | 70.8 | | 70.8 | |
| 735 | Expired | 6/1/2006 | 9/30/2016 | | | | | | | |
| 736 | Approved by FSA Final | 7/1/2006 | 9/30/2020 | | | 9.3 | 9.3 | | 9.3 | |
| 737 | Expired | 8/1/2006 | 9/30/2016 | | | | | | | |
| 738 | Approved by FSA Final | 12/1/2006 | 9/30/2020 | | | 40.98 | 40.98 | 4.92 | 45.9 | |
| 739 | Contract Approved but Withdrawn | | | | | | | | | |
| 740 | Expired | 8/1/2006 | 9/30/2016 | | | | | | | |
| 741 | Approved by FSA Final | 10/1/2006 | 9/30/2020 | 126.5 | | | 126.5 | | 126.5 | |
| 742 | Contract Withdrawn | | | | | | | | | |
| 743 | Approved by FSA Final | 10/1/2006 | 9/30/2021 | | 9.4 | | 9.4 | | 9.4 | |
| 744 | Approved by FSA Final | 7/1/2006 | 9/30/2020 | 10.7 | | | 10.7 | | 10.7 | |
| 745 | Contract Approved but Withdrawn | | | | | | | | | |

| ID | Status | Start Date | End Date | Ground- water Only Acres | Surface Water Only Acres | Comingled Acres | Total Irrigated Acres | Non- Irrigated Acres | Total Acres | Date Cancelled |
|-----|--|------------|-----------|-----------------------------------|-----------------------------------|--------------------|-----------------------------|----------------------------|----------------|-------------------|
| 746 | Approved by FSA Final | 6/1/2006 | 9/30/2020 | 13.7 | | 85.7 | 99.4 | | 99.4 | |
| 747 | Contract Withdrawn | | | | | | | | | |
| 748 | Contract Approved but Withdrawn | | | | | | | | | |
| 749 | Contract Withdrawn | | | | | | | | | |
| 750 | Cancelled After Payment | 10/1/2006 | 9/30/2021 | | | | | | | |
| 751 | Approved by FSA Final | 10/1/2006 | 9/30/2021 | 184.7 | | | 184.7 | | 184.7 | |
| 752 | Expired | 10/1/2006 | 9/30/2016 | | | | | | | |
| 753 | Expired | 10/1/2006 | 9/30/2016 | | | | | | | |
| 754 | Contract Withdrawn | | | | | | | | | |
| | | | | 755-759 | Are Not CRE | P Contracts | | | | |
| 760 | Approved by FSA Final | 7/1/2006 | 9/30/2020 | | | 7.3 | 7.3 | | 7.3 | |
| 761 | Approved by FSA Final | 10/1/2006 | 9/30/2021 | 70.9 | | 22.6 | 93.5 | | 93.5 | |
| 762 | Approved by FSA Final | 7/1/2006 | 9/30/2020 | 120.9 | | | 120.9 | | 120.9 | |
| 763 | Expired | 10/1/2006 | 9/30/2016 | | | | | | | |
| 764 | Approved by FSA Final | 12/1/2006 | 9/30/2021 | 76.6 | | | 76.6 | | 76.6 | |
| 765 | Withdrawn | 12/1/2006 | 9/30/2021 | | | | | | | |
| | | | | 766-771 | Are Not CRE | P Contracts | | | | |
| 772 | Approved by FSA Final | 10/1/2006 | 9/30/2021 | 137.9 | | | 137.9 | | 137.9 | |
| | | | | 773-777 | Are Not CRE | P Contracts | | | | |

| ID | Status | Start Date | End Date | Ground- water Only Acres | Surface Water Only Acres | Comingled Acres | Total Irrigated Acres | Non- Irrigated Acres | Total Acres | Date Cancelled |
|-----|--|------------|-----------|-----------------------------------|-----------------------------------|------------------------|-----------------------------|----------------------------|----------------|-------------------|
| 778 | Contract Withdrawn | | | | | | | | | |
| 779 | Contract Withdrawn | | | | | | | | | |
| 780 | Approved by FSA Final | 11/1/2006 | 9/30/2021 | 63.8 | | | 63.8 | 9.1 | 72.9 | |
| 781 | Approved by FSA Final | 11/1/2006 | 9/30/2021 | 63.9 | | | 63.9 | | 63.9 | |
| | | | | 782-784 | Are Not CRE | P Contracts | | | | |
| 785 | Approved by FSA Final | 10/1/2006 | 10/1/2021 | | 11 | | 11 | | 11 | |
| 786 | Approved by FSA Final | 1/1/2007 | 9/30/2021 | | | 112.7 | 112.7 | | 112.7 | |
| 787 | Approved by FSA Final | 11/1/2006 | 9/30/2021 | 84.2 | | | 84.2 | | 84.2 | |
| 788 | Contract Approved but Withdrawn | | | | | | | | | |
| 789 | Approved by FSA Final | 1/1/2007 | 9/30/2021 | | 23.1 | | 23.1 | | 23.1 | |
| | | | | 790 ls | Not a CREP | Contract | | | | |
| 791 | Approved by FSA Final | 3/1/2007 | 9/30/2021 | 73 | | | 73 | | 73 | |
| 792 | Approved by FSA Final | 2/1/2007 | 9/30/2021 | 2.3 | | 3.7 | 6 | | 6 | |
| | | | | 793-800 | Are Not CRE | ^o Contracts | | | | |
| 801 | Approved by FSA Final | 10/1/2006 | 9/30/2021 | 20.9 | | | 20.9 | | 20.9 | |
| 802 | Approved by FSA Final | 12/1/2006 | 9/30/2021 | 118.8 | | | 118.8 | 2.5 | 121.3 | |
| 803 | Contract Approved but Withdrawn | | | | | | | | | |
| | | | | 804-809 | Are Not CRE | Contracts | | | | |

| ID | Status | Start Date | End Date | Ground- water Only Acres | Surface Water Only Acres | Comingled Acres | Total Irrigated Acres | Non- Irrigated Acres | Total Acres | Date Cancelled |
|-----|--|------------|-----------|-----------------------------------|-----------------------------------|--------------------|-----------------------------|----------------------------|----------------|-------------------|
| 810 | Expired | 1/1/2007 | 9/30/2017 | | | | | | | |
| | | | | | | | | | | |
| 813 | Approved by FSA Final | 1/1/2007 | 9/30/2021 | 180.8 | | | 180.8 | | 180.8 | |
| 814 | Approved by FSA Final | 11/1/2006 | 9/30/2021 | | 50.4 | | 50.4 | | 50.4 | |
| | | | | 815 ls | Not a CREP | Contract | | | | |
| 816 | Approved by FSA Final | 11/1/2006 | 9/30/2021 | 28 | | | 28 | | 28 | |
| 817 | Contract Approved but Withdrawn | | | | | | | | | |
| 818 | Approved by FSA Final | 12/1/2006 | 9/30/2021 | 69.2 | | | 69.2 | | 69.2 | |
| 819 | Approved by FSA Final | 12/1/2006 | 9/30/2021 | 71.7 | | | 71.7 | | 71.7 | |
| 820 | Contract Approved but Withdrawn | 1/1/2007 | 9/30/2017 | | | | | | | |
| | | | | 821-837 | Are Not CRE | P Contracts | | | | |
| 838 | Approved by FSA Final | 1/1/2007 | 9/30/2021 | 130 | | | 130 | 4 | 134 | |
| 839 | Approved by FSA Final | 2/1/2007 | 9/30/2021 | 7.3 | | | 7.3 | | 7.3 | |
| 840 | Expired | 2/1/2007 | 9/30/2017 | | | | | | | |
| 841 | Withdrawn | | | | | | | | | |
| 842 | Contract Approved but Withdrawn | | | | | | | | | |

| ID | Status | Start Date | End Date | Ground- water Only Acres | Surface Water Only Acres | Comingled Acres | Total Irrigated Acres | Non- Irrigated Acres | Total Acres | Date Cancelled |
|-----|--|------------|-----------|-----------------------------------|-----------------------------------|--------------------|-----------------------------|----------------------------|----------------|-------------------|
| 843 | Contract Approved but Withdrawn | | | | | | | | | |
| 844 | Contract Approved but Withdrawn | | | | | | | | | |
| 845 | Contract Approved but Withdrawn | | | | | | | | | |
| 846 | Contract Approved but Withdrawn | | | | | | | | | |
| 847 | Approved by FSA Final | 5/1/2007 | 9/30/2021 | 27.5 | | | 27.5 | | 27.5 | |
| 848 | Contract Withdrawn | 10/1/2006 | 9/30/2016 | | | | | | | |
| 849 | Approved by FSA Final | 11/1/2007 | 9/30/2018 | | 105.8 | | 105.8 | | 105.8 | |
| 850 | Contract Approved but Withdrawn | | | | | | | | | |
| 851 | Expired | 2/1/2007 | 9/30/2017 | | | | | | | |
| 852 | Expired | 3/1/2007 | 9/30/2017 | | | | | | | |
| 853 | Contract Approved but Withdrawn | | | | | | | | | |
| 854 | Approved by FSA Final | 3/1/2007 | 9/30/2021 | 45.1 | | | 45.1 | | 45.1 | |
| 855 | Contract Approved but Withdrawn | 3/1/2007 | 9/30/2020 | | | | | | | |

| ID | Status | Start Date | End Date | Ground- water Only Acres | Surface Water Only Acres | Comingled Acres | Total Irrigated Acres | Non- Irrigated Acres | Total Acres | Date Cancelled |
|-----|--|------------|-----------|-----------------------------------|-----------------------------------|--------------------|-----------------------------|----------------------------|----------------|-------------------|
| 856 | Approved by FSA Final | 4/1/2007 | 9/30/2021 | 16.4 | | 68 | 84.4 | | 84.4 | |
| 857 | Approved by FSA Final | 12/1/2007 | 9/30/2021 | | 14.3 | | 14.3 | | 14.3 | |
| 858 | Approved by FSA Final | 4/1/2007 | 9/30/2020 | | 9.53 | | 9.53 | | 9.53 | |
| 859 | Contract Approved but Withdrawn | 3/1/2007 | 9/30/2020 | | | | | | | |
| 860 | Expired | 10/1/2007 | 9/30/2017 | | | | | | | |
| | | | | 861 Is | Not a CREP | Contract | | | | |
| 862 | Approved by FSA Final | 10/1/2007 | 9/30/2022 | 129.6 | | | 129.6 | | 129.6 | |
| 863 | Contract Approved but Withdrawn | 6/1/2007 | 9/30/2021 | | | | | | | |
| 864 | Expired | 8/1/2007 | 9/30/2017 | | | | | | | |
| 865 | Approved by FSA Final | 3/1/2008 | 9/30/2018 | 39.8 | | | 39.8 | | 39.8 | |
| | | | | 866-868 | Are Not CRE | P Contracts | | | | |
| 869 | Contract Withdrawn | | | | | | | | | |
| 870 | Expired | 10/1/2007 | 9/30/2017 | | | | | | | |
| | | | | 871 ls | Not a CREP | Contract | | | | |
| 872 | Approved by FSA Final | 1/1/2008 | 9/30/2022 | 0.7 | | 57.3 | 58 | | 58 | |
| 873 | Approved by FSA Final | 1/1/2008 | 9/30/2022 | 102.2 | | | 102.2 | | 102.2 | |
| 874 | Approved by FSA Final | 11/1/2007 | 9/30/2020 | | 40.2 | | 40.2 | | 40.2 | |
| 875 | Approved by FSA Final | 12/1/2007 | 9/30/2022 | | 50.6 | | 50.6 | 1.6 | 52.2 | |

| ID | Status | Start Date | End Date | Ground- water Only Acres | Surface Water Only Acres | Comingled Acres | Total Irrigated Acres | Non- Irrigated Acres | Total Acres | Date Cancelled |
|-----|--|------------|-----------|-----------------------------------|-----------------------------------|--------------------|-----------------------------|----------------------------|----------------|-------------------|
| 876 | Contract Approved but Withdrawn | | | | | | | | | |
| 877 | Approved by FSA Final | 10/1/2007 | 9/30/2022 | | 50.3 | | 50.3 | | 50.3 | |
| | | | | 878 is | Not a CREP | Contract | | | | |
| 879 | Approved by FSA Final | 11/1/2007 | 9/30/2018 | 226.1 | | | 226.1 | | 226.1 | |
| | | | | 880-882 | Are Not CRE | P Contracts | | | | |
| 883 | Contract Withdrawn | | | | | | | | | |
| 884 | Contract Approved but Withdrawn | 1/1/2008 | 9/30/2020 | | | | | | | |
| 885 | Approved by FSA Final | 1/1/2008 | 9/30/2022 | 260.1 | | | 260.1 | 16.9 | 277 | |
| | | | | 886-912 | Are Not CRE | P Contracts | | | | |
| 913 | Approved by FSA Final | 1/1/2008 | 9/30/2020 | | 11 | | 11 | | 11 | |
| 914 | Contract Approved but Withdrawn | | | | | | | | | |
| 915 | Contract Withdrawn | | | | | | | | | |
| 916 | Approved by FSA Final | 11/1/2008 | 9/30/2023 | 129.3 | | | 129.3 | 23.5 | 152.8 | |
| 917 | Approved by FSA Final | 6/1/2008 | 9/30/2022 | 108.3 | | | 108.3 | | 108.3 | |
| 918 | Approved by FSA Final | 11/1/2008 | 9/30/2023 | 269.5 | | | 269.5 | 12.7 | 282.2 | |
| 919 | Approved by FSA Final | 11/1/2008 | 9/30/2023 | 16 | | | 16 | | 16 | |
| 920 | Rejected | | | | | | | | | |

| ID | Status | Start Date | End Date | Ground- water Only Acres | Surface Water Only Acres | Comingled Acres | Total Irrigated Acres | Non- Irrigated Acres | Total Acres | Date Cancelled |
|-----|-------------------------------|------------|-----------|-----------------------------------|-----------------------------------|--------------------|-----------------------------|----------------------------|----------------|-------------------|
| 921 | Approved by FSA Final | 7/1/2008 | 9/30/2020 | | 11.5 | | 11.5 | | 11.5 | |
| 922 | Approved by FSA Final | 10/1/2008 | 9/30/2023 | 118.5 | | | 118.5 | | 118.5 | |
| 923 | Approved by FSA Final | 10/1/2008 | 9/30/2018 | | 10.2 | | 10.2 | | 10.2 | |
| 924 | Approved by FSA Final | 4/1/2009 | 9/30/2019 | 7.6 | | | 7.6 | | 7.6 | |
| 925 | Approved by FSA Final | 2/1/2009 | 9/30/2023 | | 10 | | 10 | | 10 | |
| 926 | Approved by FSA Final | 2/1/2009 | 9/30/2023 | | 3.7 | | 3.7 | | 3.7 | |
| 927 | Approved by FSA Final | 1/1/2009 | 9/30/2023 | 160.2 | | | 160.2 | 1 | 161.2 | |
| 928 | Approved by FSA Final | 10/1/2009 | 9/30/2024 | | 54.7 | | 54.7 | | 54.7 | |
| 929 | Approved by FSA Final | 10/1/2009 | 9/30/2024 | | 27.2 | | 27.2 | | 27.2 | |
| 930 | Cancelled After Payment | 4/1/2009 | 9/30/2023 | | | | | | | 12/16/2015 |
| 931 | Approved by FSA Final | 11/1/2009 | 9/30/2020 | 2.6 | | | 2.6 | | 2.6 | |
| 932 | Approved by FSA Final | 10/1/2009 | 9/30/2024 | 78.8 | | | 78.8 | | 78.8 | |
| 933 | Approved by FSA Final | 4/1/2010 | 9/30/2020 | | 11.7 | | 11.7 | | 11.7 | |
| 934 | Approved by FSA Final | 5/1/2010 | 9/30/2024 | 8.2 | | | 8.2 | | 8.2 | |
| 935 | Approved by FSA Final | 4/1/2010 | 9/30/2024 | 77.1 | | | 77.1 | | 77.1 | |
| 936 | Approved by FSA Final | 10/1/2010 | 9/30/2020 | | 2.2 | | 2.2 | | 2.2 | |
| 937 | Approved by FSA Final | 10/1/2010 | 9/30/2020 | | 1.5 | | 1.5 | | 1.5 | |
| 938 | Rejected | 7/1/2010 | 9/30/2024 | | | | | | | |
| 939 | Approved by FSA Final | 2/1/2011 | 9/30/2021 | | 62.73 | 137.97 | 200.7 | | 200.7 | |

| ID | Status | Start Date | End Date | Ground- water Only Acres | Surface Water Only Acres | Comingled Acres | Total Irrigated Acres | Non- Irrigated Acres | Total Acres | Date Cancelled |
|-----|--|------------|-----------|-----------------------------------|-----------------------------------|--------------------|-----------------------------|----------------------------|----------------|-------------------|
| 940 | Approved by FSA Final | 12/1/2010 | 9/30/2025 | 60 | | | 60 | | 60 | |
| 941 | Approved by FSA Final | 6/1/2011 | 9/30/2025 | | 17.4 | | 17.4 | | 17.4 | |
| 942 | Approved by FSA Final | 10/1/2011 | 9/30/2026 | | 35.3 | | 35.3 | | 35.3 | |
| 943 | Approved by FSA Final | 2/1/2012 | 9/30/2022 | 40.8 | | | 40.8 | 0.7 | 41.5 | |
| 944 | Rejected | | | | | | | | | |
| 945 | Contract Approved but Withdrawn | | | | | | | | | |
| 946 | Approved by FSA Final | 10/1/2013 | 9/30/2027 | 130.1 | | | 130.1 | | 130.1 | |
| 947 | Approved by FSA Final | 10/1/2013 | 9/30/2027 | 128.5 | | | 128.5 | 9.2 | 137.7 | |
| 948 | Approved by FSA Final | 10/1/2013 | 9/30/2023 | | 5.7 | | 5.7 | | 5.7 | |
| 949 | Approved by FSA Final | 10/1/2013 | 9/30/2023 | | 4.6 | | 4.6 | | 4.6 | |
| 950 | Approved by FSA Final | 10/1/2013 | 9/30/2028 | | 2.8 | | 2.8 | | 2.8 | |
| 951 | Approved by FSA Final | 10/1/2013 | 9/30/2028 | | | 22 | 22 | | 22 | |
| 952 | Approved by FSA Final | 10/1/2013 | 9/30/2023 | 14.6 | | | 14.6 | | 14.6 | |
| 953 | Approved by FSA Final | 10/1/2014 | 9/30/2024 | | 11.01 | | 11.01 | | 11.01 | |
| 954 | Approved by FSA Final | 10/1/2015 | 9/30/2030 | | 22.71 | | 22.71 | | 22.71 | |
| 955 | Approved by FSA Final | 2/1/2016 | 9/30/2030 | | 9.59 | | 9.59 | | 9.59 | |
| 956 | Approved by FSA Final | 6/1/2016 | 9/30/2026 | | 42.2 | | 42.2 | | 42.2 | |
| 957 | Approved by FSA Final | 10/1/2016 | 9/30/2031 | | 28 | | 28 | | 28 | |
| 958 | Approved by FSA Final | 10/1/2016 | 9/30/2026 | | 13.35 | | 13.35 | | 13.35 | |

| ID | Status | Start Date | End Date | Ground- water Only Acres | Surface Water Only Acres | Comingled Acres | Total Irrigated Acres | Non- Irrigated Acres | Total Acres | Date Cancelled |
|-----|--------------------------|------------|-----------|-----------------------------------|-----------------------------------|--------------------|-----------------------------|----------------------------|----------------|-------------------|
| 959 | Renewal | 10/1/2026 | 9/30/2026 | | | 70 | 70 | 9.1 | 79.1 | |
| 960 | Renewal | 10/1/2016 | 9/30/2026 | 30.24 | | | 30.24 | | 30.24 | |
| 961 | Approved by FSA Final | 10/1/2016 | 9/30/2031 | 40.68 | | | 40.68 | | 40.68 | |
| 962 | Renewal | 10/1/2016 | 9/30/2026 | 3.6 | | 126.76 | 130.36 | | 130.36 | |
| 963 | Renewal | 10/1/2016 | 9/30/2030 | 16.12 | | | 16.12 | | 16.12 | |
| 964 | Renewal | 10/1/2016 | 9/30/2026 | 34.77 | | | 34.77 | | 34.77 | |
| 965 | Renewal | 10/1/2016 | 9/30/2031 | 87.16 | | | 87.16 | | 87.16 | |
| 966 | Renewal | 10/1/2016 | 9/30/2028 | 133.2 | | | 133.2 | 4.6 | 137.8 | |
| 967 | Renewal | 10/1/2016 | 9/30/2026 | 38.7 | | | 38.7 | | 38.7 | |
| 968 | Renewal | 10/1/2016 | 9/30/2026 | 232.22 | | | 232.22 | | 232.22 | |
| 969 | Renewal | 10/1/2016 | 9/30/2026 | 138.65 | | | 138.65 | | 138.65 | |
| 970 | Renewal | 10/1/2016 | 9/30/2026 | 88.29 | | | 88.29 | | 88.29 | |
| 971 | Contract Withdrawn | | | | | | | | | |
| 972 | Renewal | 10/1/2016 | 9/30/2026 | 62.21 | | | 62.21 | | 62.21 | |
| 973 | Renewal | 10/1/2016 | 9/30/2031 | 93.1 | | | 93.1 | | 93.1 | |
| 974 | Approved by FSA Final | 10/1/2016 | 9/30/2026 | 19.56 | | | 19.56 | | 19.56 | |
| 975 | Renewal | 10/1/2016 | 9/30/2031 | 25.98 | | | 25.98 | | 25.98 | |
| 976 | Renewal | 10/1/2016 | 9/30/2026 | 35.92 | | | 35.92 | | 35.92 | |
| 977 | Renewal | 10/1/2016 | 9/30/2026 | | | 172.26 | 172.26 | | 172.26 | |
| 978 | Renewal | 10/1/2016 | 9/30/2031 | 73.6 | | | 73.6 | _ | 73.6 | |
| 979 | Renewal | 10/1/2016 | 9/30/2026 | 12.35 | | 150.46 | 162.81 | _ | 162.81 | |
| 980 | Renewal | 10/1/2016 | 9/30/2026 | 21.16 | | | 21.16 | | 21.16 | |
| 981 | Renewal | 10/1/2016 | 9/30/2026 | 64.15 | 27.48 | | 91.63 | 10.55 | 102.18 | |
| 982 | Renewal | 10/1/2016 | 9/30/2026 | 62.61 | | | 62.61 | _ | 62.61 | |

| ID | Status | Start Date | End Date | Ground- water Only Acres | Surface Water Only Acres | Comingled Acres | Total Irrigated Acres | Non- Irrigated Acres | Total Acres | Date Cancelled |
|------|--------------------------|------------|------------|-----------------------------------|-----------------------------------|--------------------|-----------------------------|----------------------------|----------------|-------------------|
| 983 | Renewal | 10/1/2016 | 9/30/2026 | | 18.48 | | 18.48 | | 18.48 | |
| 984 | Renewal | 10/1/2016 | 9/30/2026 | | | 52.04 | 52.04 | | 52.04 | |
| 985 | Renewal | 10/1/2016 | 9/30/2026 | 209.73 | | | 209.73 | 6.36 | 216.09 | |
| 986 | Renewal | 10/1/2016 | 9/30/2026 | 16.71 | | | 16.71 | | 16.71 | |
| 987 | Renewal | 10/1/2016 | 9/30/2026 | 124.01 | | | 124.01 | | 124.01 | |
| 988 | Renewal | 10/1/2016 | 9/30/2026 | 106.14 | | | 106.14 | | 106.14 | |
| 989 | Renewal | 10/1/2016 | 9/30/2026 | 127.95 | | | 127.95 | 5.74 | 133.69 | |
| 990 | Renewal | 10/1/2016 | 9/30/2026 | | 2 | 46.58 | 48.58 | | 48.58 | |
| 991 | Renewal | 10/1/2016 | 9/30/2026 | 115.96 | | | 115.96 | | 115.96 | |
| 992 | Renewal | 10/1/2016 | 9/30/2026 | 16.44 | | | 16.44 | | 16.44 | |
| 993 | Renewal | 10/1/2016 | 9/30/2026 | 65.5 | | | 65.5 | | 65.5 | |
| 994 | Renewal | 10/1/2016 | 9/30/2026 | | 7 | | 7 | | 7 | |
| 995 | Renewal | 10/1/2016 | 9/30/2026 | | 69.8 | | 69.8 | 2.47 | 72.27 | |
| 996 | Renewal | 10/1/2016 | 9/30/2026 | | 7.61 | | 7.61 | | 7.61 | |
| 997 | Renewal | 10/1/2016 | 9/.30/2026 | 17.26 | | | 17.26 | | 17.26 | |
| 998 | Renewal | 10/1/2016 | 9/30/2026 | 47.4 | | | 47.4 | | 47.4 | |
| 999 | Renewal | 10/1/2016 | 9/30/2026 | 79.6 | | | 79.6 | 9.91 | 89.51 | |
| 1000 | Approved by FSA Final | 12/1/2016 | 9/30/2026 | | 53.33 | | 53.33 | 5.84 | 59.17 | |
| 1001 | Renewal | 10/1/2016 | 9/30/2026 | | 124.4 | | 124.4 | 31.96 | 156.36 | |
| 1002 | Renewal | 10/1/2016 | 9/30/2026 | | | 71.37 | 71.37 | | 71.37 | |
| 1003 | Approved by FSA Final | 10/1/2016 | 9/30/2026 | 20.25 | | | 20.25 | | 20.25 | |
| 1004 | Renewal | 10/1/2016 | 9/30/2026 | 172.2 | | | 172.2 | | 177.4 | |
| 1005 | Renewal | 10/1/2016 | 9/30/2031 | | 54.01 | | 54.01 | | 54.01 | |
| 1006 | Renewal | 10/1/2016 | 9/30/2026 | 30.1 | | 84.6 | 114.7 | | 114.7 | |

| ID | Status | Start Date | End Date | Ground- water Only Acres | Surface Water Only Acres | Comingled Acres | Total Irrigated Acres | Non- Irrigated Acres | Total Acres | Date Cancelled |
|------|--------------------------|------------|-----------|-----------------------------------|-----------------------------------|--------------------|-----------------------------|----------------------------|----------------|-------------------|
| 1007 | Renewal | 10/1/2016 | 9/30/2026 | | 40.1 | | 40.1 | | 40.1 | |
| 1008 | Approved by FSA Final | 12/1/2016 | 9/30/2027 | 135.8 | | | 135.8 | 23.75 | 159.55 | |
| 1009 | Approved by FSA Final | 12/1/2016 | 9/30/2027 | 118.17 | | | 115.17 | 18.41 | 136.58 | |
| 1010 | Renewal | 10/1/2016 | 9/30/2026 | 2.48 | | 37.6 | 40.08 | | 40.08 | |
| 1011 | Renewal | 10/1/2016 | 9/30/2026 | 14.91 | 51.4 | 25.09 | 91.4 | | 91.4 | |
| 1012 | Rejected | | | | | | | | | |
| 1013 | Renewal | 10/1/2016 | 9/30/2026 | | 102.63 | | 102.63 | | 102.63 | |
| 1014 | Renewal | 10/1/2016 | 9/30/2026 | 5.2 | | | 5.2 | | 5.2 | |
| 1015 | Renewal | 10/1/2016 | 9/30/2026 | 22.29 | | | 22.29 | | 22.29 | |
| 1016 | Renewal | 10/1/2016 | 9/30/2026 | 26.2 | | | 26.2 | | 26.2 | |
| 1017 | Renewal | 10/1/2016 | 9/30/2026 | 19.25 | | | 19.25 | | 19.25 | |
| 1018 | Renewal | 10/1/2016 | 9/30/2026 | | 23.61 | | 23.61 | | 23.61 | |
| 1019 | Renewal | 10/1/2016 | 9/30/2026 | 37.72 | | | 37.72 | | 37.72 | |
| 1020 | Renewal | 10/1/2016 | 9/30/2026 | | 19.3 | 87.5 | 106.8 | | 106.8 | |
| 1021 | Renewal | 10/1/2016 | 9/30/2026 | 58.91 | | | 58.91 | | 58.91 | |
| 1022 | Renewal | 10/1/2016 | 9/30/2026 | 1.83 | | | 1.83 | | 1.83 | |
| 1023 | Approved by FSA Final | 12/1/2016 | 9/30/2027 | 50.31 | | | 50.31 | | 50.31 | |
| 1024 | Approved by FSA Final | 10/1/2016 | 9/30/2026 | 38.48 | | | 38.48 | | 38.48 | |
| 1025 | Renewal | 10/1/2016 | 9/30/2026 | 55.2 | | | 55.2 | | 55.2 | |
| 1026 | Renewal | 10/1/2016 | 9/30/2026 | 114.78 | | | 114.78 | 28.98 | 143.76 | |
| 1027 | Rejected | | | | | | | | | |
| 1028 | Renewal | 10/1/2016 | 9/30/2026 | | 7184 | | 71.84 | | 71.84 | |
| 1029 | Renewal | 10/1/2016 | 9/30/2026 | 144.31 | | | 144.31 | 13.02 | 157.33 | |

| ID | Status | Start Date | End Date | Ground- water Only Acres | Surface Water Only Acres | Comingled Acres | Total Irrigated Acres | Non- Irrigated Acres | Total Acres | Date Cancelled |
|------|------------------------------|------------|-----------|-----------------------------------|-----------------------------------|--------------------|-----------------------------|----------------------------|----------------|-------------------|
| 1030 | Renewal | 10/1/2016 | 9/30/2026 | 8.68 | | | 8.68 | | 8.68 | |
| 1031 | Renewal | 10/1/2016 | 9/30/2031 | | 58.91 | | 58.91 | | 58.91 | |
| 1032 | Approved by FSA Final | 2/11/2017 | 9/30/2028 | 45.89 | | | 45.89 | | 45.89 | |
| 1033 | Approved but Withdrawn | 10/1/2017 | 9/30/2032 | | | | | | | |
| | | | • | 1034-1040 A | RE NOT CRE | P CONTRACT: | S | | | |
| 1041 | Approved by FSA Final | 4/1/2017 | 9/30/2031 | 237.3 | | | 237.3 | 38.97 | 276.27 | |
| 1042 | Approved by FSA Final | 5/1/2017 | 9/30/2031 | 15.8 | | | 15.8 | | 15.8 | |
| 1043 | Approved by FSA Final | 5/1/2017 | 9/30/2027 | 131.19 | | | 131.19 | | 131.19 | |
| 1044 | Approved by FSA Final | 8/1/2017 | 9/30/2027 | | 41.11 | | 41.11 | | 41.11 | |
| 1045 | Approved by FSA Final | 4/1/2017 | 9/30/2027 | 73.18 | | | 73.18 | | 73.18 | |
| 1046 | Approved by FSA Final | 5/1/2017 | 9/30/2031 | 5.9 | | | 5.9 | | 5.9 | |
| 1047 | Approved by FSA Final | 10/1/2017 | 9/30/2032 | | 7.5 | | 7.5 | | 7.5 | |
| 1048 | Approved by FSA Final | 10/1/2017 | 9/30/2032 | 126.5 | | | 126.5 | 30.23 | 156.73 | |
| 1049 | Approved by FSA Final | 10/1/2017 | 9/30/2027 | 134.1 | | | 134.1 | 12.83 | 146.93 | |
| 1050 | Withdrawn | 7/1/2017 | 9/30/2028 | | | | | | | |
| 1051 | Approved by FSA Final | 9/1/2017 | 9/30/2027 | 7.62 | | | 7.62 | | 7.62 | |
| 1052 | Renewal | 10/1/2017 | 9/30/2027 | 79.43 | | | 79.43 | | 79.43 | |
| 1053 | Approved by FSA Final | 10/1/2017 | 9/30/2032 | 46.4 | | | 46.4 | 12.13 | 58.53 | |
| 1054 | Approved by FSA Final | 10/1/2017 | 9/30/2032 | 16.21 | | | 16.21 | | 16.21 | |
| 1055 | Approved by FSA Final | 10/1/2017 | 9/30/2032 | | 37.74 | | 37.74 | | 37.74 | |

| ID | Status | Start Date | End Date | Ground- water Only Acres | Surface Water Only Acres | Comingled Acres | Total Irrigated Acres | Non- Irrigated Acres | Total Acres | Date Cancelled |
|------|--------------------------------|------------|-----------|-----------------------------------|-----------------------------------|--------------------|-----------------------------|----------------------------|----------------|-------------------|
| 1056 | Approved by FSA Final | 10/1/2017 | 9/30/2027 | | | 15.5 | 15.5 | | 15.5 | |
| 1057 | Approved by FSA Final | 10/1/2017 | 9/30/2027 | 90 | | | 90 | | 90 | |
| 1058 | Renewal | 10/1/2017 | 9/30/2027 | 7.45 | | | 7.45 | | 7.45 | |
| 1059 | Renewal | 10/1/2017 | 9/30/2027 | 5.04 | | | 5.04 | | 5.04 | |
| 1060 | Renewal | 10/1/2017 | 9/30/2027 | 16.62 | | | 16.62 | | 16.62 | |
| 1061 | Approved by FSA Final | 10/1/2017 | 9/30/2032 | | 125.66 | | 125.66 | | 125.66 | |
| 1062 | Renewal | 12/1/2017 | 9/30/2027 | 68.5 | | | 68.5 | 2.6 | 71.1 | |
| 1063 | Approved by FSA Final | 10/1/2017 | 9/30/2027 | 104.88 | | | 104.88 | | 104.88 | |
| 1064 | Renewal | 10/1/2017 | 9/30/2027 | 127.4 | | | 127.4 | 19.75 | 147.15 | |
| 1065 | Approved by FSA Final | 10/1/2017 | 9/30/2027 | 61.52 | | | 61.52 | 17.86 | 79.38 | |
| 1066 | Approved by FSA Final | 11/1/2017 | 9/30/2032 | | 7.51 | | 7.51 | | 7.51 | |
| 1067 | Withdrawn after Approval | | | | | | | | | |
| 1068 | Approved by FSA Final | 3/1/2018 | 9/30/2032 | | 70.06 | | 70.06 | | 70.06 | |
| 1069 | Approved by FSA Final | 5/1/2018 | 9/30/2028 | 74.94 | | | 74.94 | | 74.94 | |
| 1070 | Approved by FSA Final | 4/1/2018 | 9/30/2032 | | 38.99 | | 38.99 | | 38.99 | |
| 1071 | Approved by FSA Final | 5/1/2018 | 9/30/2032 | | 100.8 | | 100.8 | | 100.8 | |
| 1072 | Approved by FSA Final | 5/1/2018 | 9/30/2032 | 71.96 | | | 71.96 | | 71.96 | |
| 1073 | Approved by FSA Final | 5/1/2018 | 9/30/2032 | | 7.4 | | 7.4 | | 7.4 | |
| 1074 | Approved by FSA Final | 5/1/2018 | 9/30/2032 | | 21.7 | | 21.7 | | 21.7 | |

| ID | Status | Start Date | End Date | Ground- water Only Acres | Surface Water Only Acres | Comingled Acres | Total Irrigated Acres | Non- Irrigated Acres | Total Acres | Date Cancelled |
|------|--------------------------|------------|-----------|-----------------------------------|-----------------------------------|--------------------|-----------------------------|----------------------------|----------------|-------------------|
| 1075 | Approved by FSA Final | 5/1/2018 | 9/30/2028 | | 35.18 | | 35.18 | | 35.18 | |
| | | | | 1076-1083 | 3 Are Not CRI | EP Contracts | | | | |
| 1084 | Approved by DNR | | | | | | | | | |
| | | | | 1085-1089 | Are Not CRI | EP Contracts | | | | |
| 1090 | Approved by FSA Final | 10/1/2018 | 9/30/2028 | | 60.69 | | 60.69 | | 60.69 | |
| 1091 | Renewal | 10/1/2018 | 9/30/2028 | | 105.83 | | 105.83 | | 105.83 | |
| 1092 | Approved by FSA Final | 10/1/2018 | 9/30/2028 | 62.58 | | | 6.58 | 6.95 | 69.53 | |
| 1093 | Approved by FSA Final | 10/1/2018 | 9/30/2028 | 130.86 | | | 130.86 | 15.9 | 146.76 | |
| 1094 | Approved by DNR | | | | | | | | | |
| 1095 | Approved by FSA Final | 10/1/2018 | 9/30/2028 | 110.39 | | | 110.39 | | 110.39 | |
| 1096 | Approved by FSA Final | 10/1/2018 | 9/30/2028 | 61 | | | 61 | 14.45 | 75.45 | |
| | | | | 1097-1112 | 2 Are Not CRI | EP Contracts | | | | |
| 1113 | Approved by FSA Final | 10/1/2018 | 9/30/2033 | 64.27 | | | 64.27 | 11.7 | 75.97 | |
| 1114 | Approved by DNR | | | | | | | | | |
| 1115 | Review in Progress | | | | | | | | | |
| 1116 | Approved by FSA | 10/1/2018 | 9/30/2033 | 226.09 | | | 226.09 | | 226.09 | |
| 1117 | Review in Progress | | | | | | | | | |
| | | | | 1118 | s Not CREP | Contract | | | | |
| 1119 | Approved by DNR | | | | | | | | | |

| ID | Status | Start Date | End Date | Ground- water Only Acres | Surface Water Only Acres | Comingled Acres | Total Irrigated Acres | Non- Irrigated Acres | Total Acres | Date Cancelled |
|------|--------------------------|------------|-----------|-----------------------------------|-----------------------------------|--------------------|-----------------------------|----------------------------|----------------|-------------------|
| 1120 | Approved by DNR | | | | | | | | | |
| 1121 | Approved by FSA Final | 12/1/2018 | 9/30/2030 | 38.08 | 9.22 | | 47.3 | | 47.3 | |
| 1122 | Approved by FSA Final | 10/1/2018 | 9/30/2033 | | 22.15 | | 22.15 | | 22.15 | |
| 1123 | Approved by FSA Final | 12/1/2018 | 9/30/2033 | | 27.22 | | 27.22 | | 27.22 | |
| 1124 | Approved by FSA Final | 10/1/2018 | 9/30/2028 | | 9.51 | | 9.51 | | 9.51 | |
| 1125 | Approved by FSA Final | 10/1/2018 | 9/30/2028 | | 6.23 | | 6.23 | | 6.23 | |
| 1126 | Approved by FSA Final | 11/1/2018 | 9/30/2033 | | 6.83 | | 6.83 | | 6.83 | |

CREP CONTRACTS SUBJECT TO EXPIRATION ON SEPTEMBER 30, 2018

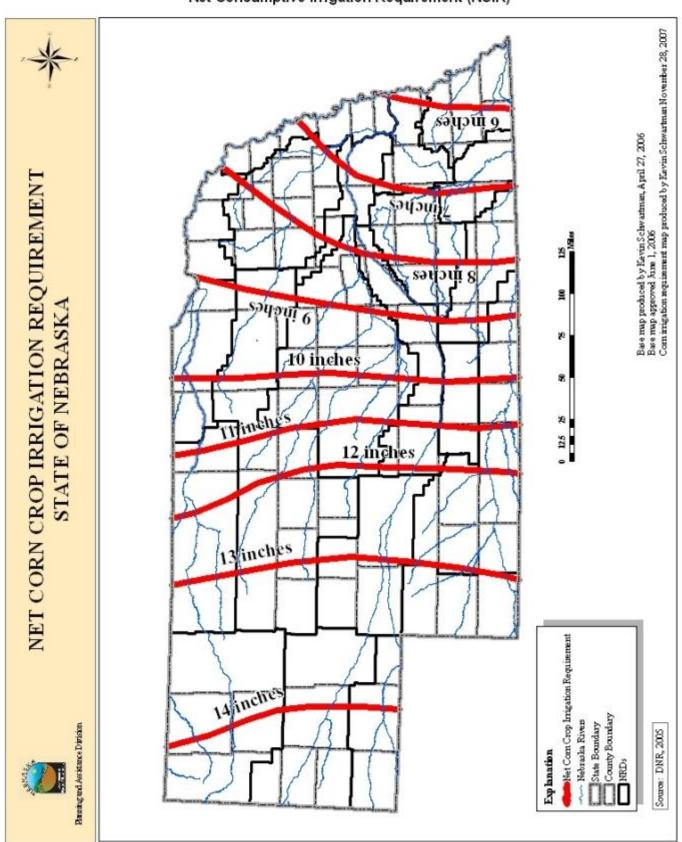
| ID | COUNTY | IRRIGA- TION DISTRICT | NATURAL RESOURCES DISTRICT | GROUND- WATER ONLY ACRES | SURFACE WATER ONLY ACRES | COMMINGLED ACRES | TOTAL IRRIGATED ACRES | NON IRRIGATED ACRES | TOTAL ACRES |
|------|-----------------|-----------------------------|----------------------------------|-----------------------------------|-----------------------------------|---------------------|-----------------------------|---------------------------|----------------|
| 714 | Morrill | | North Platte | | 140.3 | | 140.3 | | 140.3 |
| 849 | Red Willow | | Middle Republican | | 105.8 | | 105.8 | | 105.8 |
| 865 | Dawson | | Central Platte | 39.8 | | | 39.8 | | 39.8 |
| 879 | Chase | | Upper Republican | 452.2 | | | 452.2 | | 452.2 |
| 923 | Morrill | | North Platte | | 10.2 | | 10.2 | | 10.2 |
| 1122 | Scotts Bluff | | North Platte | | 22.15 | | 22.15 | | 22.15 |
| | | | | 492 | 278.45 | | 770.45 | | 770.45 |

CREP CONTRACT FINAL RE-ENROLLMENTS AS OF SEPTEMBER 30, 2018

| Status | Water Use Contract Number | Start Date | End Date | Ground- water Only Acres | Surface Water Only Acres | Comingled Acres | Total Irrigated Acres | Non Irrigated Acres | Total Acres |
|-----------------------|------------------------------------|------------|-----------|-----------------------------------|-----------------------------------|--------------------|-----------------------------|---------------------------|----------------|
| Approved by FSA Final | 1091(879) | 10/1/2018 | 9/30/2028 | 226.09 | | | 226.09 | | 226.09 |
| Approved by FSA Final | 1116 (879) | 10/1/2018 | 9/30/2033 | | 105.83 | | 105.83 | | 105.83 |
| | | | | 226.09 | 105.83 | | 331.92 | | 331.92 |

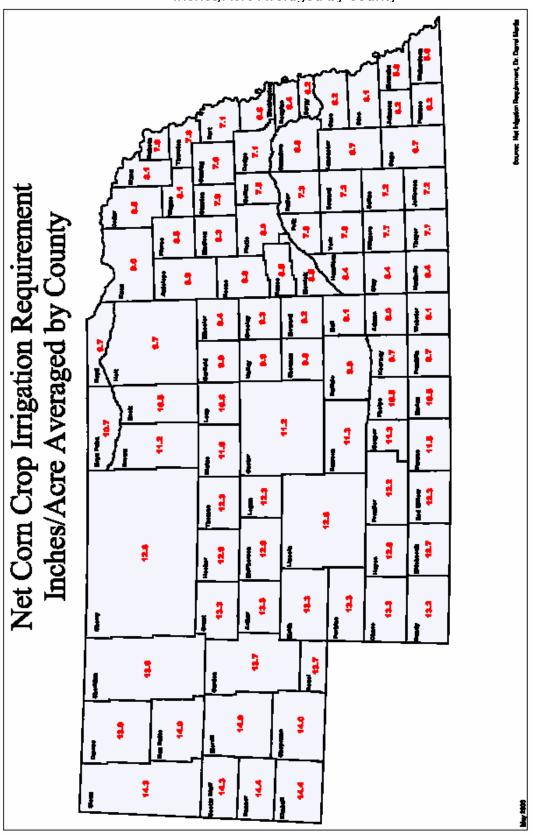
APPENDIX C

Net Consumptive Irrigation Requirement (NCIR)



APPENDIX D

Net Corn Crop Irrigation Requirement Inches/Acre Averaged by County



APPENDIX E

CREP Steering Committee Members

FSA State Committee:

Farm Service Agency (FSA):

- -Doug Klein
- -Lavaine Moore

Natural Resources Conservation Service (NRCS):

-Ritch Nelson

Nebraska Department of Natural Resources (NDNR):

-Jeff Fassett -Susan France -Mike Thompson -LeRoy Sievers

Nebraska Department of Environmental Quality (NDEQ):

-Elbert Traylor

Nebraska Game and Parks Commission (NGPC):

-Eric Zach -Keith Koupal

Nebraska Department of Agriculture (NDA):

-Craig Romary

Agriculture Groups:

- -Jordan Dux (Farm Bureau)
- -Kelsi Wehrman (Pheasants Forever)

Local Governments:

-Jack Russell (MRNRD) -Glen Bowers (TPNRD) -John Berge (NPNRD) -Jesse Mintken (CPNRD) -John Thorburn (TBNRD) -Jasper Fanning (URNRD)

-Todd Siel (LRNRD) -Rod Horn (SPNRD)

-Dustin Wilcox (NARD)

Irrigation and Power:

-Marcia Trompke (CNPPID) -Randy Zach (NPPD)

-Brad Edgerton (FCID)

-Dennis Strauch (Pathfinder) -Tracy Smith (Bostwick)

Congress / Senate:

-Jessica Clowser (Fischer) -Jena Hoehne or Todd Crawford (Smith)

-Ginger Wilson (Sasse)

Governor (Non Voting):

-Cheryl Wolff

Chairman of the State Technical Committee (Non Voting):

-Craig Derickson

OPERATING BY-LAWS

FOR

THE NEBRASKA PLATTE-REPUBLICAN CONSERVATION RESERVE ENHANCEMENT PROGRAM (CREP) STEERING COMMITTEE

NOVEMBER 2009

PURPOSE

The Nebraska Platte-Republican Conservation Reserve Enhancement Program (CREP) Steering Committee (Committee) is formed to meet the requirements of the Memorandum of Agreement (MOA) between the State of Nebraska and the United States Department of Agriculture (USDA, Commodity Credit Corporation (CCC) to implement the Nebraska Platte-Republican Conservation Reserve Enhancement Program. The Steering Committee is to advise the Nebraska Governor's office on the implementation of this CREP.

STRUCTURE AND COMPOSITION OF THE COMMITTEE

The MOA currently states that the Steering Committee "will include representatives from the State technical Committee, FSA, Nebraska Department of Natural Resources, Nebraska Game and Parks Commission, Nebraska Department of Agriculture, NRCS, agriculture and conservation groups and local governments." The following organizations shall be recognized as voting members of the Committee:

| FSA: | 4 Members |
|---|------------|
| Nebraska Department of Natural Resources: | 4 Members |
| Natural Resources Conservation Service: | 2 Members |
| Nebraska Game and Parks Commission: | 2 Members |
| Nebraska Department of Agriculture: | 1 Member |
| Nebraska Department of Environmental Quality | 1 Member |
| Agriculture Groups | |
| (Includes Irrigation And Power Groups): | 5 Members |
| Conservation Groups: | 1 Member |
| Local Governments: | 9 Members |
| | |
| TOTAL | 29 Members |

in addition, starr or Nebraska's congressional and senatorial representatives, the Chairman of the State Technical Committee, and the Governor's Policy Research Office shall be invited to each meeting, but shall be a non-voting member.

A staff member of the Department of Natural Resources and a staff member of the U.S.D.A. Farm Service Agency shall co-chair the committee. If both are unable to attend a scheduled meeting, they shall appoint an acting chair. A staff member of the Department of Natural Resources shall act as the Secretary.

Alternates may be appointed from any representative group. To be able to participate in a vote, the alternate shall present to a Co-Chair a letter from his/her organization saying they are to represent their organization at a specific meeting or the organization can file a letter with the Committee stating who their alternate(s) will be at future meetings.

RESPONSIBILITIES AND ROLES OF INDIVIDUAL COMMITTEE MEMBERS

Each member of the Steering Committee is expected to:

- (a) Regularly attend and prepare for work sessions;
- (b) Keep the other members of his or her group informed of what is being discussed by the Committee and solicit their input on these issues
- (c) Clearly articulate and represent the interests of his/her group;
- (d) Listen to other points of view and try to understand the interests of others;
- (e) Openly discuss issues and participate in cooperative problem solving procedure to resolve differences;
- (f) Be responsible for meeting expenses (travel, per diem) per your entities reimbursement policies and procedures.

RESPONSIBILITIES OF COMMITTEE AS A WHOLE

The Committee as a whole will make recommendations to the Governor regarding:

- (a) Changes needed to the MOA, and
- (b) Changes needed to the Farm Bill.

The Committee as a whole will review and/or make recommendations to the Department of Natural Resources regarding:

- (a) Changes to the Water Use Contract,
- (b) Opportunities for enhancing the program,
- (c) Public Information

MEETINGS

The Committee shall meet at least twice a year, with one meeting possibly being a videoconferencing meeting. The Co-Chairs may schedule additional meetings at any time that there are issues that need to be discussed. Committee members or the public may request of the Co-Chairs that additional meetings be held. Through electronic mail, the Secretary shall make a good

faith effort to arrange a mutually agreeable date, time and place for all meetings.

NOTICE OF MEETINGS

Official notice of meetings shall be provided electronically to all Committee members through electronic mail at least two weeks prior to the meeting. Notice shall be provided to the public by notice on the Department of Natural Resources' website at least two weeks prior to the meeting. A copy of the proposed agenda shall be included with the Notice, but as allowed under the Open Meetings Act, the agenda can change up until 24 hours before the meeting. Copies of documents that are proposed to be reviewed for action shall also be available on the website and distributed to Committee members through electronic mail at the time of notice. This does not mean that additional documents used for informational purposes cannot be distributed at the meeting. Amended documents being reviewed for action can also be distributed as long as they were available on the website 24 hours before the meeting.

DECISION MAKING

The purpose of the Committee is to advise the Governor, and thus the Department of Natural Resources, the agency that works directly for the Governor to implement the program. There may at times be differing opinions because of the wide range of interests represented on the Committee.

The Committee must operate under the Open Meetings Act (Neb. Rev. Stat. Chapter 84, Article 14). In order for the Committee to convene, there must be a quorum present. For purposes of this Committee, a quorum shall mean that there are more than 50 percent of the members present (15 members must be present.) Members who are monitoring through telephonic means shall not be counted as present and shall not be allowed to vote.

Roll call votes shall be taken and recorded on all matters. The minutes shall reflect how each member voted or whether they abstained. Prior to any vote, sufficient discussion shall be held to allow all members to understand the issues. Approval or disapproval of any motion shall be by simple majority.

PUBLIC PARTICIPATION

All meetings shall be open to the public. There shall be a place on the agenda for public comment. Other public participation throughout the meeting will be at the discretion of the Committee.

MINUTES OF MEETINGS

Draft minutes of the meeting shall be available on the Department of Natural Resources' website and sent through electronic mail to all Committee members within 10 days of the meeting or prior to the next convened meeting, whichever occurs earlier. Following final approval of the minutes, the CREP Coordinator(s) shall maintain the minutes in the CREP files, have it posted

Page 3 of 6

on the Department of Natural Resources' website, and send a copy by electronic mail to the Committee members.

POWERS AND AUTHORITIES OF THE COMMITTEE

The Committee shall have the authority to:

- (a) Form subcommittees
- (b) Enact rules that will further describe the procedures to be used by the Committee and subcommittees as long as such rules are not in conflict with existing local, state, or federal rules and regulations and the Operating By-Laws.

AMENDMENTS TO OPERATING BY-LAWS

Amendments to these Operating By-Laws can only be made upon the agreement and signature of two thirds of those present at a meeting.

Signed by all current members:

U.S. DEPARTMENT OF AGRICULTURE FARM SERVICE AGENCY

U.S. DEPARTMENT OF AGRICULTURE FARM SERVICE AGENCY

DAN STEINKRUGER

U.S. DEPARTMENT OF AGRICULTURE FARM SERVICE AGENCY

U.S. DEPARTMENT OF AGRICULTURE FARM SERVICE AGENCY

NEBRASKA DEPARTMENT OF NATURAL

LAVAINE MOORE

(POSITION OPEN)

NEBRASKA DEPARTMENT OF NATURAL RESOURCES

RESOURCES

([m

RESOURCES

NEBRASKA DEPARTMENT OF NATURAL RESOURCES

NEBRASKA DEPARTMENT OF NATURAL RESOURCES

MICHAEL THOMPSON

Page 4 of 6

JORDAN DUX

| NATURAL RESOURCES CONSERVATION SERVICE | NATURAL RESOURCES CONSERVATION SERVICE |
|--|---|
| Michael Oklica | + Allhan |
| MICHAEL KUCERA | RITCH NELSON |
| NEBRASKA GAME AND PARKS COMMISSION | NEBRASKA GAME AND PARKS COMMISSION |
| The | |
| TIM McCOY | KEITH KOUPAL |
| NEBRASKA DEPARTMENT OF AGRICULTURE | NEBRASKA DEPARTMENT OF ENVIRONMENTAL QUALITY |
| BOBBIE KRIZWICKHAM | ELBERT TRAYLOR JON |
| CENTRAL NEBRASKA PUBLIC POWER AND IRRIGATION DISTRICT | BOSTWICK IRRIGATION DISTRICT |
| | Mike Delke |
| MARCIA TROMPKE | MIKE DELKA |
| NEBRASKA PUBLIC POWER DISTRICT | PATHFINDER IRRIGATION DISTRICT |
| | Venis Straul |
| RANDY ZACH | DENNIS STRAUCH |
| NEBRASKA FARM BUREAU | PHEASANTS FOREVER, INC |
| | |

PETE BERTHELSEN

CENTRAL PLATTE NATURAL
RESOURCES DISTRICT

MILT MORAVEK

MIDDLE REPUBLICAN NATURAL RESOURCES DISTRICT

DANIEL L. SMITH

TRI-BASIN NATURAL RESOURCES DISTRICT

JOHN THORBURN

SOUTH PLATTE NATURAL RESOURCES DISTRICT

ROD L. HORN

NEBRASKA ASSOCIATION OF RESOURCES DISTRICTS

PAT O'BRIEN

LOWER REPUBLICAN NATURAL RESOURCES DISTRICT

MIKE CLEMENTS

NORTH PLATTE NATURAL RESOURCES DISTRICT

RON CACEK

TWIN PLATTE NATURAL RESOURCES DISTRICT

GLEN BOWERS

UPPER REPUBLICAN NATURAL RESOURCES DISTRICT

JASPER FANNING

Page 6 of 6

CENTRAL PLATIE NATURAL RESOURCES DISTRICT

MILT MORAVEK

MIDDLE REPUBLICAN NATURAL RESOURCES DISTRICT

DANIEL L. SMITH

TRI-BASIN NATURAL RESOURCES DISTRICT

JOHN THORBURN

SOUTH PLATTE NATURAL RESOURCES DISTRICT

ROD L. HORN

NEBRASKA ASSOCIATION OF RESOURCES DISTRICTS

PAT O'BRIEN

LOWER REPOBLICAN NATURAL RESOURCES DISTRICT

MIKE CLEMENTS

NORTH PLATTE NATURAL RESOURCES DISTRICT

RON CACEK

TWIN PLATTE NATURAL RESOURCES DISTRICT

GLEN BOWERS

UPPER REPUBLICAN NATURAL RESOURCES DISTRICT

TAMPEN FANNING

CENTRAL PLATTE NATURAL LOWER REPUBLICAN NATURAL RESOURCES DISTRICT RESOURCES DISTRICT MILT MORAVEK MIDDLE REPUBLICAN NATURAL NORTH PLATTE NATURAL RESOURCES DISTRICT RESOURCES DISTRICT DANIEL L. SMITH TRI-BASIN NATURAL TWIN PLATTE NATURAL RESOURCES DISTRICT RESOURCES DISTRICT GLEN BOWERS UPPER REPUBLICAN NATURAL SOUTH PLATTE NATURAL RESOURCES DISTRICT RESOURCES DISTRICT

NEBRASKA ASSOCIATION OF RESOURCES DISTRICTS

PAT O'BRIEN

RECE

AUG 3

NATURAL RI

JASPER FANNING

| U.S. DEPARTMENT OF AGRICULTURE NATURAL RESOURCES CONSERVATION SERVICE | U.S. DEPARTMENT OF AGRICULTURE NATURAL RESOURCES CONSERVATION SERVICE |
|---|---|
| MICHAEL KUCERA | RITCH NELSON |
| NEBRASKA GAME AND PARKS COMMISSION | NEBRASKA GAME AND PARKS COMMISSION |
| TIM McCOY | Keth Koupal |
| NEBRASKA DEPARTMENT OF AGRICULTURE | NEBRASKA DEPARTMENT OF ENVIRONMENTAL QUALITY |
| BOBBIE KRIZWICKHAM | ELBERT TRAYLOR |
| CENTRAL NEBRASKA PUBLIC POWER AND IRRIGATION DISTRICT | BOSTWICK IRRIGATION DISTRICT |
| MARCIA TROMPKE | Mike Delka MIKE DELKA |
| NEBRASKA PUBLIC POWER DISTRICT | PATHFINDER IRRIGATION DISTRICT |
| RANDY ZACH | DENNIS STRAUCH |
| NEBRASKA FARM BUREAU | PHEASANTS FOREVER, INC |
| JORDAN DUX | PETE BERTHELSEN |

RECEIVED

AUG 1 3 2010

NATURAL RESOURCES

Page 5 of 6

U.S. DEPARTMENT OF AGRICULTURE U.S. DEPARTMENT OF AGRICULTURE NATURAL RESOURCES CONSERVATION NATURAL RESOURCES CONSERVATION SERVICE SERVICE MICHAEL KUCERA RITCH NE NEBRASKA GAME AND PARKS NEBRASKA GAME AND PARKS COMMISSION COMMISSION TIM McCOY KEITH KOUPAL NEBRASKA DEPARTMENT OF NEBRASKA DEPARTMENT OF AGRICULTURE ENVIRONMENTAL QUALITY BOSTWICK IRRIGATION DISTRICT CENTRAL NEBRASKA PUBLIC POWER AND IRRIGATION DISTRICT MARCIA TROMPKE PATHFINDER IRRIGATION DISTRICT NEBRASKA PUBLIC POWER DISTRICT RANDY ZACH NEBRASKA FARM BUREAU PHEASANTS FOREVER, JORDAN DUX

Page 5 of 6

RECEIVED

SEP 0721

DEPARTMENT NATURAL RESOU

on the Department of Natural Resources' website, and send a copy by electronic mail to the Committee members.

1074

POWERS AND AUTHORITIES OF THE COMMITTEE

The Committee shall have the authority to:

- (a) Form subcommittees
- (b) Enact rules that will further describe the procedures to be used by the Committee and subcommittees as long as such rules are not in conflict with existing local, state, or federal rules and regulations and the Operating By-Laws.

AMENDMENTS TO OPERATING BY-LAWS

Amendments to these Operating By-Laws can only be made upon the agreement and signature of two thirds of those present at a meeting.

Signed by all current members:

U.S. DEPARTMENT OF AGRICULTURE FARM SERVICE AGENCY

DAN STEINKRUGER

U.S. DEPARTMENT OF AGRICULTURE FARM SERVICE AGENCY

NEBRASKA DÉPARTMENT OF NATURAL

1 MM DI

NEBRASKA DEPARTMENT OF NATURAL

RESOURCES

SUSAN ANN

RESOURCES

U.S. DEPARTMENT OF AGRICULTURE FARM SERVICE AGENCY

U.S. DEPARTMENT OF AGRICULTURE FARM SERVICE AGENCY

(POSITION OPEN)

NEBRASKA DEPARTMENT OF NATURAL RESOURCES

NEBRASKA DEPARTMENT OF NATURAL RESOURCES

Mirkagh

MICHAEL THOMPSON

RECEIVED

SFP 0 1 2010

NATURAL RESOURCES

| U.S. DEPARTMENT OF AGRICULTURE NATURAL RESOURCES CONSERVATION SERVICE | U.S. DEPARTMENT OF AGRICULTURE NATURAL RESOURCES CONSERVATION SERVICE |
|---|---|
| MICHAEL KUCERA | RITCH NELSON |
| NEBRASKA GAME AND PARKS COMMISSION | NEBRASKA GAME AND PARKS COMMISSION |
| TIM McCOY | KEITH KOUPAL |
| NEBRASKA DEPARTMENT OF AGRICULTURE | NEBRASKA DEPARTMENT OF ENVIRONMENTAL QUALITY |
| BOBBIE KRIZWICKHAM | ELBERT TRAYLOR JOS |
| CENTRAL NEBRASKA PUBLIC POWER AND IRRIGATION DISTRICT | BOSTWICK IRRIGATION DISTRICT |
| MARCIA TROMPKE | Mike Delka |
| NEBRASKA PUBLIC POWER DISTRICT | PATHFINDER IRRIGATION DISTRICT |
| RANDY ZACH | DENNIS STRAUCH |
| NEBRASKA FARM BUREAU | PHEASANTS FOREVER, INC |
| FROM DUX | PETE BERTHELSEN |

| December 2010 | |
|--|--|
| U.S. DEPARTMENT OF AGRICULTURE NATURAL RESOURCES CONSERVATION SERVICE MICHAEL KUCERA | U.S. DEPARTMENT OF AGRICULTURE NATURAL RESOURCES CONSERVATION SERVICE RITCH NELSON |
| NEBRASKA GAME AND PARKS COMMISSION | NEBRASKA GAME AND PARKS COMMISSION |
| TIM McCOY NEBRASKA DEPARTMENT OF | KEITH KOUPAL NEBRASKA DEPARTMENT OF |
| AGRICULTURE | ENVIRONMENTAL QUALITY |
| Entral Nebraska Public POWER and IRRIGATION DISTRICT | ELBERT TRAYLOR BOSTWICK IRRIGATION DISTRICT |
| MARCIA TROMPKE | Mike Delka |
| NEBRASKA PUBLIC POWER DISTRICT BURNL BRIAN L. BARELS | PATHFINDER IRRIGATION DISTRICT Amis frauch DENNIS STRAUCH |
| NEBRASKA FARM BUREAU | PHEASANTS FOREVER, INC |
| JORDAN DUX | PETE BERTHELSEN |

RECEIVED

AUG 16 2010

WATURAL RESOURCES

Page 5 of 6

JORDAN DUX

| U.S. DEPARTMENT OF AGRICULTURE NATURAL RESOURCES CONSERVATION SERVICE | U.S. DEPARTMENT OF AGRICULTURE NATURAL RESOURCES CONSERVATION SERVICE |
|---|---|
| MICHAEL KUCERA | RITCH NELSON |
| NEBRASKA GAME AND PARKS COMMISSION | NEBRASKA GAME AND PARKS COMMISSION |
| TIM MCCOY | KEITH KOUPAL |
| NEBRASKA DEPARTMENT OF AGRICULTURE | NEBRASKA DEPARTMENT OF ENVIRONMENTAL QUALITY |
| BOBBIE KRIZNICKHAM | ELBERT TRAYLOR |
| CENTRAL NEBRASKA PUBLIC POWER AND IRRIGATION DISTRICT | BOSTWICK IRRIGATION DISTRICT |
| Marcia Trompke | Mike Delka |
| NEBRASKA PUBLIC POWER DISTRICT | PATHFINDER IRRIGATION DISTRICT |
| RANDY ZACH | Jennis Strauch |
| NEBRASKA FARM BUREAU | PHEASANTS FOREVER, INC |
| | |

Page 5 of 6

PETE BERTHELSEN

APPENDIX F

SUMMARY OF ACRES APPROVED BY COUNTY AS OF SEPTEMBER 30, 2018

| COUNTY | COUNT OF CONTRACTS | GROUND- WATER ONLY ACRES | SURFACE WATER ONLY ACRES | COMINGLED ACRES | TOTAL IRRIGATED ACRES | TOTAL NON IRRIGATED ACRES | TOTAL ACRES |
|----------------|--------------------|-----------------------------------|-----------------------------------|-----------------|-----------------------------|------------------------------------|-------------|
| Banner | 2 | 258.6 | | | 258.6 | 9.2 | 267.8 |
| Chase | 39 | 5,077.43 | | 108.6 | 5,186.03 | 270.4 | 5,456.43 |
| Cheyenne | 1 | 126.5 | | | 126.5 | 30.23 | 156.73 |
| Dawson | 21 | 870.61 | 73.81 | 134.5 | 1,078.92 | | 1,078.92 |
| Deuel | 1 | 15.8 | | | 15.8 | | 15.8 |
| Dundy | 26 | 4,542.43 | | 41.2 | 4,583.63 | 246.68 | 4,830.31 |
| Franklin | 28 | 1,511.59 | 257.55 | 447.7 | 2,216.84 | 65.1 | 2,281.94 |
| Frontier | 28 | 2,898.6 | 31.5 | 112.7 | 3,042.8 | 125.5 | 3,168.3 |
| Furnas | 41 | 2,890.78 | 318.34 | 47 | 3,256.12 | 249.64 | 3,505.76 |
| Garden | 16 | 475.81 | 213.31 | 27 | 716.12 | | 716.12 |
| Gosper | 19 | 1,699.59 | | | 1,699.59 | 67.56 | 1,767.15 |
| Harlan | 18 | 1,409.15 | | 136.36 | 1,545.51 | 60.85 | 1,606.36 |
| Hayes | 17 | 1,480.3 | 18.4 | 180.3 | 1,679 | 37.52 | 1,716.52 |
| Hitchcock | 52 | 2,180.43 | 1,075.43 | 1,362.61 | 4,618.47 | 53.48 | 4,671.95 |
| Keith | 4 | 316.48 | | | 316.48 | | 316.48 |
| Lincoln | 17 | 1,237.9 | 244.63 | 326.57 | 1,809.1 | 40.6 | 1,849.7 |
| Morrill | 38 | 1,098.33 | 777.67 | 108.7 | 1,984.7 | 9.9 | 1,994.6 |
| Nuckolls | 1 | | 11 | | 11 | | 11 |
| Red Willow | 59 | 980.92 | 1,966.9 | 1,581.15 | 4,528.97 | 157.65 | 4,686.62 |
| Scotts Bluff | 35 | 262 | 2,130.94 | 139.2 | 2,532.14 | | 2,532.14 |
| Sioux | 6 | | 236.49 | | 236.49 | | 236.49 |
| Webster | 12 | 259.8 | 354.5 | 134.4 | 748.7 | 21.95 | 770.65 |
| Grand Total | 481 | 29,593.05 | 7,710.47 | 4,887.99 | 42,191.51 | 1,446.26 | 43,637.77 |

SUMMARY OF BANNER COUNTY CREP CONTRACTS AS OF SEPTEMBER 30, 2018

| WATER USE CONTRACT NUMBER | START DATE | END DATE | GROUNDWATER ONLY ACRES | SURFACE WATER ONLY ACRES | COMMINGLED ACRES | TOTAL IRRIGATED ACRES | TOTAL NON IRRIGATED ACRES | TOTAL ACRES |
|---------------------------------|------------|-----------|---------------------------|--------------------------------|---------------------|-----------------------------|---------------------------------|----------------|
| 946 | 10/1/2013 | 9/30/2027 | 130.1 | | | 130.1 | | 130.1 |
| 947 | 10/1/2013 | 9/30/2027 | 128.5 | | | 128.5 | 9.2 | 137.7 |
| | | | 258.6 | | | 258.6 | 9.2 | 267.8 |

SUMMARY OF CHASE COUNTY CREP CONTRACTS AS OF SEPTEMBER 30, 2018

| WATER USE CONTRACT NUMBER | START DATE | END DATE | GROUNDWATER ONLY ACRES | SURFACE WATER ONLY ACRES | COMMINGLED ACRES | TOTAL IRRIGATED ACRES | TOTAL NON IRRIGATED ACRES | TOTAL ACRES |
|---------------------------------|---------------|-----------|---------------------------|-----------------------------------|---------------------|-----------------------------|---------------------------------|----------------|
| 86 | 10/1/2005 | 9/30/2020 | 164 | | | 164 | 9.5 | 173.5 |
| 89 | 11/1/2005 | 9/30/2020 | 69 | | | 69 | 11.1 | 80.1 |
| 90 | 11/1/2005 | 9/30/2020 | 128.5 | | | 128.5 | 0.8 | 129.3 |
| 91 | 11/1/2005 | 9/30/2020 | 146 | | | 146 | 6 | 152 |
| 92 | 12/1/2005 | 9/30/2020 | 145.5 | | | 145.5 | | 145.5 |
| 93 | 12/1/2005 | 9/30/2020 | 127.3 | | | 127.3 | 13.7 | 141 |
| 94 | 12/1/2005 | 9/30/2020 | 132.7 | | | 132.7 | 27.3 | 160 |
| 96 | 12/1/2005 | 9/30/2020 | 465.9 | | | 465.9 | | 465.9 |
| 97 | 6/1/2005 | 9/30/2019 | 89.1 | | | 89.1 | | 89.1 |
| 98 | 12/1/2005 | 9/30/2020 | 113.6 | | | 113.6 | | 113.6 |
| 99 | 12/1/2005 | 9/30/2020 | 253.2 | | | 253.2 | | 253.2 |
| 100 | 12/1/2005 | 9/30/2020 | 297 | | | 297 | 2.4 | 299.4 |
| 261 | 10/1/2005 | 9/30/2020 | 336.5 | | | 336.5 | | 336.5 |
| 262 | 12/1/2005 | 9/30/2020 | 120 | | | 120 | 12.4 | 132.4 |
| 264 | 10/1/2005 | 9/30/2020 | 70.7 | | | 70.7 | 2.1 | 72.8 |
| 265 | 12/1/2005 | 9/30/2020 | 125.4 | | | 125.4 | 7.8 | 133.2 |
| 322 | 10/1/2005 | 9/30/2020 | 33.9 | | | 33.9 | | 33.9 |
| 570 | 10/1/2005 | 9/30/2020 | 60 | | | 60 | | 60 |
| 589 | 10/1/2005 | 9/30/2020 | 135.2 | | | 135.2 | | 135.2 |
| 602 | 12/1/2005 | 9/30/2020 | 100.1 | | | 100.1 | 39.4 | 139.5 |
| 603 | 1/1/2006 | 9/30/2020 | | | 78.4 | 78.4 | | 78.4 |
| 609 | 12/1/2005 | 9/30/2020 | 229.5 | | | 229.5 | 70.8 | 300.3 |
| 624 | 1/1/2006 | 9/30/2020 | 155.6 | | | 155.6 | 16.7 | 172.3 |
| 628 | 1/1/2006 | 9/30/2020 | 252.3 | | | 252.3 | | 252.3 |
| 629 | 1/1/2006 | 9/30/2020 | 126.4 | | | 126.4 | | 126.4 |
| 650 | 12/1/2005 | 9/30/2020 | 309 | | | 309 | 2.2 | 311.2 |
| 665 | 4/1/2006 | 9/30/2020 | | | 30.2 | 30.2 | 10.1 | 40.3 |

| WATER USE CONTRACT NUMBER | START DATE | END DATE | GROUNDWATER ONLY ACRES | SURFACE WATER ONLY ACRES | COMMINGLED ACRES | TOTAL IRRIGATED ACRES | TOTAL NON IRRIGATED ACRES | TOTAL ACRES |
|---------------------------------|---------------|-----------|---------------------------|-----------------------------------|---------------------|-----------------------------|---------------------------------|----------------|
| 666 | 12/1/2005 | 9/30/2020 | 90.6 | | | 90.6 | 10.5 | 101.1 |
| 780 | 11/1/2006 | 9/30/2021 | 63.8 | | | 63.8 | 9.1 | 72.9 |
| 781 | 11/1/2006 | 9/30/2021 | 63.9 | | | 63.9 | 12 | 75.9 |
| 802 | 12/1/2006 | 9/30/2021 | 118.8 | | | 118.8 | 2.5 | 121.3 |
| 838 | 1/1/2007 | 9/30/2021 | 130 | | | 130 | 4 | 134 |
| 879 | 11/1/2007 | 9/30/2018 | 226.1 | | | 226.1 | | 226.1 |
| 972 | 10/1/2016 | 9/30/2026 | 62.21 | | | 62.21 | | 62.21 |
| 974 | 10/1/2016 | 9/30/2026 | 19.56 | | | 19.56 | | 19.56 |
| 975 | 10/1/2016 | 9/30/2031 | 25.98 | | | 25.98 | | 25.98 |
| 976 | 10/1/2016 | 9/30/2026 | 35.92 | | | 35.92 | | 35.92 |
| 992 | 10/1/2016 | 9/30/2026 | 16.44 | | | 16.44 | | 16.44 |
| 1019 | 10/1/2016 | 9/30/2031 | 37.72 | | | 37.72 | | 37.72 |
| | | | 5,077.43 | | 108.6 | 5,186.03 | 270.4 | 5,456.43 |

SUMMARY OF CHEYENNE COUNTY CREP CONTRACTS AS OF SEPTEMBER 30, 2018

| WATER USE CONTRACT NUMBER | START DATE | END DATE | GROUNDWATER ONLY ACRES | SURFACE WATER ONLY ACRES | COMMINGLED ACRES | TOTAL IRRIGATED ACRES | TOTAL NON IRRIGATED ACRES | TOTAL ACRES |
|---------------------------------|------------|-----------|---------------------------|--------------------------------|---------------------|-----------------------------|---------------------------------|----------------|
| 1048 | 10/1/2017 | 9/30/2032 | 126.5 | | | 126.5 | 30.23 | 156.73 |
| | | | 126.5 | | | 126.5 | 30.23 | 156.73 |

SUMMARY OF DAWSON COUNTY CREP CONTRACTS AS OF SEPTEMBER 30, 2018

| WATER USE CONTRACT NUMBER | START DATE | END DATE | GROUNDWATER ONLY ACRES | SURFACE WATER ONLY ACRES | COMMINGLED ACRES | TOTAL IRRIGATED ACRES | TOTAL NON IRRIGATED ACRES | TOTAL ACRES |
|---------------------------------|---------------|-----------|---------------------------|-----------------------------------|---------------------|-----------------------------|------------------------------------|----------------|
| 307 | 6/1/2005 | 9/30/2019 | 79.5 | | | 79.5 | | 79.5 |
| 466 | 6/1/2005 | 9/30/2019 | 110.4 | | | 110.4 | | 110.4 |
| 467 | 1/1/2006 | 9/30/2020 | 46.9 | 21 | 23.1 | 91 | | 91 |
| 648 | 6/1/2006 | 9/30/2020 | 38.4 | | 111.4 | 149.8 | | 149.8 |
| 684 | 4/1/2006 | 9/30/2020 | 22.8 | | | 22.8 | | 22.8 |
| 685 | 3/1/2006 | 9/30/2020 | 8.9 | | | 8.9 | | 8.9 |
| 686 | 3/1/2006 | 9/30/2020 | 80.1 | | | 80.1 | | 80.1 |
| 720 | 4/1/2006 | 9/30/2020 | 40 | | | 40 | | 40 |
| 734 | 1/1/2007 | 9/30/2021 | 70.8 | | | 70.8 | | 70.8 |
| 865 | 3/1/2008 | 9/30/2018 | 39.8 | | | 39.8 | | 39.8 |
| 924 | 4/1/2009 | 9/30/2019 | 7.6 | | | 7.6 | | 7.6 |
| 933 | 4/1/2010 | 9/30/2020 | | 11.7 | | 11.7 | | 11.7 |
| 960 | 10/1/2016 | 9/30/2026 | 30.24 | | | 30.24 | | 30.24 |
| 986 | 10/1/2016 | 9/30/2026 | 16.71 | | | 16.71 | | 16.71 |
| 988 | 10/1/2016 | 9/30/2026 | 106.14 | | | 106.14 | | 106.14 |
| 1017 | 10/1/2016 | 9/30/2026 | 19.25 | | | 19.25 | | 19.25 |
| 1030 | 10/1/2016 | 9/30/2026 | 8.68 | | | 8.68 | | 8.68 |
| 1043 | 5/1/2017 | 9/30/2027 | 131.9 | | | 131.9 | | 131.9 |
| 1044 | 8/1/2017 | 9/30/2027 | | 41.11 | | 41.11 | | 41.11 |
| 1058 | 10/1/2017 | 9/30/2027 | 7.45 | | | 7.45 | | 7.45 |
| 1059 | 10/1/2017 | 9/30/2027 | 5.04 | | | 5.04 | | 5.04 |
| | | | 870.61 | 73.81 | 134.5 | 1.078.92 | | 1.078.92 |

SUMMARY OF DEUEL COUNTY CREP CONTRACTS AS OF SEPTEMBER 30, 2018

| WATER USE CONTRACT NUMBER | START DATE | END DATE | GROUNDWATER ONLY ACRES | SURFACE WATER ONLY ACRES | COMMINGLED ACRES | TOTAL IRRIGATED ACRES | TOTAL NON IRRIGATED ACRES | TOTAL ACRES |
|---------------------------------|---------------|-----------|---------------------------|-----------------------------------|---------------------|-----------------------------|------------------------------------|----------------|
| 1042 | 5/1/2017 | 9/30/2031 | 15.8 | | | 15.8 | | 15.8 |
| | | | 15.8 | | | 15.8 | | 15.8 |

SUMMARY OF DUNDY COUNTY CREP CONTRACTS AS OF SEPTEMBER 30, 2018

| WATER USE CONTRACT NUMBER | START DATE | END DATE | GROUNDWATER ONLY ACRES | SURFACE WATER ONLY ACRES | COMMINGLED ACRES | TOTAL IRRIGATED ACRES | TOTAL NON IRRIGATED ACRES | TOTAL ACRES |
|---------------------------------|---------------|-----------|---------------------------|-----------------------------------|---------------------|-----------------------------|------------------------------------|----------------|
| 9 | 12/1/2005 | 9/30/2020 | 794.8 | | | 794.8 | | 794.8 |
| 10 | 6/1/2005 | 9/30/2019 | 55.4 | | | 55.4 | 3.2 | 58.6 |
| 11 | 11/1/2005 | 9/30/2020 | 136.3 | | | 136.3 | | 136.3 |
| 12 | 6/1/2005 | 9/30/2019 | 97.2 | | | 97.2 | | 97.2 |
| 13 | 6/1/2005 | 9/30/2019 | 125.9 | | | 125.9 | 8.4 | 134.3 |
| 14 | 10/1/2005 | 9/20/2020 | 123.9 | | | 123.9 | | 123.9 |
| 16 | 11/1/2005 | 9/30/2020 | 130.1 | | | 130.1 | 30 | 160.1 |
| 18 | 10/1/2005 | 9/30/2020 | 85.9 | | | 85.9 | | 85.9 |
| 34 | 10/1/2005 | 9/30/2020 | 164.7 | | | 164.7 | 33.3 | 198 |
| 75 | 10/1/2006 | 9/30/2021 | 237.4 | | | 237.4 | 54.2 | 291.6 |
| 79 | 11/1/2005 | 9/30/2020 | 259.7 | | | 259.7 | | 259.7 |
| 327 | 10/1/2005 | 9/30/2020 | 124.5 | | | 124.5 | | 124.5 |
| 378 | 10/1/2005 | 9/30/2020 | 60.9 | | | 60.9 | | 60.9 |
| 439 | 10/1/2005 | 9/30/2020 | 275.2 | | | 275.2 | 24.7 | 299.9 |
| 508 | 2/1/2006 | 9/30/2020 | 239.7 | | 41.2 | 280.9 | | 280.9 |
| 544 | 1/1/2006 | 9/30/2020 | 190.13 | | | 190.13 | 8.98 | 199.11 |
| 578 | 10/1/2005 | 9/30/2020 | 107.8 | | | 107.8 | | 107.8 |
| 605 | 11/1/2005 | 9/30/2020 | 264.8 | | | 264.8 | 40.2 | 305 |
| 606 | 11/1/2005 | 9/30/2020 | 139 | | | 139 | 7.5 | 146.5 |
| 618 | 12/1/2005 | 9/30/2020 | 139.7 | | | 139.7 | | 139.7 |
| 741 | 10/1/2006 | 9/30/2020 | 126.5 | | | 126.5 | | 126.5 |
| 862 | 10/1/2007 | 9/30/2022 | 129.6 | | | 129.6 | | 129.6 |
| 916 | 11/1/2008 | 9/30/2023 | 129.3 | | | 129.3 | 23.5 | 152.8 |
| 918 | 11/1/2008 | 9/30/2023 | 269.5 | | | 269.5 | 12.7 | 282.2 |
| 919 | 11/1/2008 | 9/30/2023 | 16 | | | 16 | | 16 |
| 922 | 10/1/2008 | 9/30/2023 | 118.5 | | | 118.5 | | 118.5 |
| | | | 4,542.43 | | 41.2 | 4,583.63 | 246.68 | 4,830.31 |

SUMMARY OF FRANKLIN COUNTY CREP CONTRACTS AS OF SEPTEMBER 30, 2018

| WATER USE CONTRACT NUMBER | START DATE | END DATE | GROUNDWATER ONLY ACRES | SURFACE WATER ONLY ACRES | COMMINGLED ACRES | TOTAL IRRIGATED ACRES | TOTAL NON IRRIGATED ACRES | TOTAL ACRES |
|---------------------------------|---------------|-----------|---------------------------|-----------------------------------|---------------------|-----------------------------|------------------------------------|----------------|
| 25 | 10/1/2005 | 9/30/2020 | 93.9 | | | 93.9 | | 93.9 |
| 29 | 1/1/2006 | 9/30/2020 | | | 85.7 | 85.7 | | 85.7 |
| 30 | 10/1/2005 | 9/30/2020 | 109 | | | 109 | | 109 |
| 31 | 1/1/2006 | 9/30/2020 | | 77 | | 77 | | 77 |
| 223 | 10/1/2005 | 9/30/2020 | 95.7 | | | 95.7 | | 95.7 |
| 224 | 10/1/2005 | 9/30/2020 | 169 | | | 169 | 19.1 | 188.1 |
| 256 | 1/1/2006 | 9/30/2020 | 1.6 | | 41.7 | 43.3 | | 43.3 |
| 257 | 11/1/2005 | 9/30/2020 | 7.6 | | | 7.6 | | 7.6 |
| 258 | 10/1/2005 | 9/30/2020 | 7 | | | 7 | | 7 |
| 288 | 9/1/2005 | 9/20/2019 | | 14.9 | | 14.9 | | 14.9 |
| 316 | 10/1/2005 | 9/30/2020 | 60.7 | | 18.6 | 79.3 | 10 | 89.3 |
| 317 | 11/1/2005 | 9/30/2020 | 23.4 | | 125 | 148.4 | | 148.4 |
| 318 | 1/1/2006 | 9/30/2020 | 4.5 | | 173 | 177.5 | | 177.5 |
| 411 | 12/1/2005 | 9/30/2020 | 46.4 | | | 46.4 | | 46.4 |
| 530 | 10/1/2005 | 9/30/2020 | 133.6 | | | 133.6 | 16.7 | 150.3 |
| 548 | 10/1/2005 | 9/30/2020 | 126.9 | | | 126.9 | | 126.9 |
| 562 | 11/1/2005 | 9/30/2020 | 167.2 | | | 167.2 | | 167.2 |
| 568 | 10/1/2005 | 9/30/2020 | 78.5 | | | 78.5 | | 78.5 |
| 569 | 11/1/2005 | 9/30/2020 | 94.3 | | | 94.3 | | 94.3 |
| 607 | 1/1/2006 | 9/30/2020 | 82.5 | | | 82.5 | | 82.5 |
| 608 | 1/1/2006 | 9/30/2020 | | 28 | | 28 | | 28 |
| 679 | 2/1/2006 | 9/30/2020 | 180 | | | 180 | 19.3 | 199.3 |
| 792 | 2/1/2007 | 9/30/2021 | 2.3 | | 3.7 | 6 | | 6 |
| 956 | 6/1/2016 | 9/30/2026 | | 42.2 | | 42.2 | | 42.2 |
| 1014 | 10/1/2016 | 9/30/2026 | 5.2 | | | 5.2 | | 5.2 |
| 1015 | 10/1/2016 | 9/30/2026 | 22.29 | | | 22.29 | | 22.29 |
| 1018 | 10/1/2016 | 9/30/2026 | | 23.61 | | 23.61 | | 23.61 |
| 1028 | 10/1/2016 | 9/30/2026 | | 71.84 | | 71.84 | | 71.84 |
| | | | 1,511.59 | 257.55 | 447.7 | 2,216.84 | 65.1 | 2,281.94 |

SUMMARY OF FRONTIER COUNTY CREP CONTRACTS AS OF SEPTEMBER 30, 2018

| WATER USE CONTRACT NUMBER | START DATE | END DATE | GROUNDWATER ONLY ACRES | SURFACE WATER ONLY ACRES | COMMINGLED ACRES | TOTAL IRRIGATED ACRES | TOTAL NON IRRIGATED ACRES | TOTAL ACRES |
|---------------------------------|---------------|-----------|---------------------------|-----------------------------------|---------------------|-----------------------------|------------------------------------|----------------|
| 267 | 12/1/2005 | 9/30/2020 | 224.7 | | | 224.7 | | 224.7 |
| 269 | 6/1/2005 | 9/30/2019 | 67.6 | | | 67.6 | | 67.6 |
| 271 | 8/1/2005 | 9/30/2019 | 20 | | | 20 | | 20 |
| 273 | 12/1/2005 | 9/30/2020 | 135.4 | | | 135.4 | | 135.4 |
| 275 | 6/1/2005 | 9/30/2019 | 24.7 | | | 24.7 | | 24.7 |
| 277 | 6/1/2005 | 9/30/2019 | 65.5 | | | 65.5 | | 65.5 |
| 278 | 6/1/2005 | 9/30/2019 | 78.3 | | | 78.3 | | 78.3 |
| 279 | 11/1/2005 | 9/30/2020 | 140.3 | | | 140.3 | 32.3 | 172.6 |
| 308 | 12/1/2005 | 9/30/2020 | 82.2 | | | 82.2 | | 82.2 |
| 441 | 12/1/2005 | 9/30/2020 | 205.8 | | | 205.8 | 28.8 | 234.6 |
| 442 | 12/1/2005 | 9/30/2020 | 208.9 | | | 208.9 | | 208.9 |
| 447 | 10/1/2005 | 9/30/2020 | 92.5 | | | 92.5 | | 92.5 |
| 452 | 12/1/2005 | 9/30/2020 | 99 | | | 99 | | 99 |
| 596 | 3/1/2006 | 9/30/2020 | 123.8 | | | 123.8 | 27 | 150.8 |
| 597 | 11/1/2005 | 9/30/2020 | 167 | | | 167 | | 167 |
| 598 | 1/1/2006 | 9/30/2020 | 45.6 | | | 45.6 | | 45.6 |
| 630 | 1/1/2006 | 9/30/2020 | | 31.5 | | 31.5 | | 31.5 |
| 655 | 2/1/2006 | 9/30/2020 | 209.6 | | | 209.6 | | 209.6 |
| 681 | 1/1/2006 | 9/30/2020 | 28.1 | | | 28.1 | | 28.1 |
| 683 | 1/1/2006 | 9/30/2020 | 136.7 | | | 136.7 | 19.5 | 156.2 |
| 786 | 1/1/2007 | 9/30/2021 | | | 112.7 | 112.7 | | 112.7 |
| 818 | 12/1/2006 | 9/30/2021 | 69.2 | | | 69.2 | | 69.2 |
| 819 | 12/1/2006 | 9/30/2021 | 71.7 | | | 71.7 | | 71.7 |
| 885 | 1/1/2008 | 9/30/2022 | 260.1 | | | 260.1 | 16.9 | 277 |
| 927 | 1/1/2009 | 9/30/2023 | 160.2 | | | 160.2 | 1 | 161.2 |
| 993 | 10/1/2016 | 9/30/2026 | 65.5 | | | 65.5 | | 65.5 |
| 1016 | 10/1/2016 | 9/30/2026 | 26.2 | | | 26.2 | | 26.2 |
| 1057 | 10/1/2017 | 9/30/2027 | 90 | | | 90 | | 90 |
| | | | 2,898.6 | 31.5 | 112.7 | 3,042.8 | 125.5 | 3,168.3 |

2018 CREP Performance Report December 2018

SUMMARY OF FURNAS COUNTY CREP CONTRACTS AS OF SEPTEMBER 30, 2018

| WATER USE CONTRACT NUMBER | START DATE | END DATE | GROUNDWATER ONLY ACRES | SURFACE WATER ONLY ACRES | COMMINGLED ACRES | TOTAL IRRIGATED ACRES | TOTAL NON IRRIGATED ACRES | TOTAL ACRES |
|---------------------------------|---------------|-----------|---------------------------|-----------------------------------|---------------------|-----------------------------|---------------------------------|----------------|
| 20 | 11/1/2005 | 9/30/2020 | 68.1 | | | 68.1 | 13.1 | 81.2 |
| 21 | 11/1/2005 | 9/30/2020 | 74.4 | | | 74.4 | 0 | 74.4 |
| 22 | 11/1/2005 | 9/30/2020 | 73.9 | | | 73.9 | 0 | 73.9 |
| 23 | 11/1/2005 | 9/30/2020 | 206.4 | | | 206.4 | 14.6 | 221 |
| 58 | 10/1/2005 | 9/30/2020 | 29.4 | | | 29.4 | | 29.4 |
| 59 | 11/1/2005 | 9/30/2020 | 31.5 | | | 31.5 | | 31.5 |
| 60 | 11/1/2005 | 9/30/2020 | | 251.5 | | 251.5 | | 251.5 |
| 76 | 11/1/2005 | 9/30/2020 | 64.4 | | | 64.4 | | 64.4 |
| 85 | 11/1/2005 | 9/30/2020 | 61.5 | | | 61.5 | | 61.5 |
| 101 | 12/1/2005 | 9/30/2020 | 5.7 | | 47 | 52.7 | 6.2 | 58.9 |
| 102 | 11/1/2005 | 9/30/2020 | 56.4 | | | 56.4 | 13.6 | 70 |
| 103 | 11/1/2005 | 9/30/2020 | 57.5 | | | 57.5 | 12.3 | 69.8 |
| 104 | 11/1/2005 | 9/30/2020 | 130.6 | | | 130.6 | 26.5 | 157.1 |
| 220 | 11/1/2005 | 9/20/2020 | 21.1 | | | 21.1 | | 21.1 |
| 221 | 11/1/2005 | 9/30/2020 | 28 | | | 28 | | 28 |
| 298 | 11/1/2005 | 9/30/2020 | 43.9 | | | 43.9 | | 43.9 |
| 299 | 11/1/2005 | 9/30/2020 | 18.9 | | | 18.9 | | 18.9 |
| 319 | 11/1/2005 | 9/30/2020 | 15.9 | | | 15.9 | | 15.9 |
| 323 | 11/1/2005 | 9/30/2020 | 121 | | | 121 | | 121 |
| 326 | 11/1/2005 | 9/30/2020 | 128 | | | 128 | 15 | 143 |
| 410 | 11/1/2005 | 9/30/2019 | 112.8 | | | 112.8 | | 112.8 |
| 429 | 11/1/2005 | 9/30/2020 | 60.5 | | | 60.5 | 20.6 | 81.1 |
| 430 | 11/1/2005 | 9/30/2020 | 52.5 | | | 52.5 | | 52.5 |
| 431 | 11/1/2005 | 9/30/2020 | 109.3 | | | 109.3 | | 109.3 |
| 432 | 11/1/2005 | 9/30/2020 | 96.7 | | | 96.7 | 15.6 | 112.3 |
| 433 | 11/1/2005 | 9/30/2020 | 66.7 | | | 66.7 | 2.7 | 69.4 |
| 619 | 11/1/2005 | 9/30/2019 | 20.8 | | | 20.8 | | 20.8 |
| 631 | 12/1/2005 | 9/30/2020 | 125.1 | | | 125.1 | | 125.1 |
| 637 | 12/1/2005 | 9/30/2020 | 126.7 | | | 126.7 | | 126.7 |
| 658 | 12/1/2005 | 9/30/2020 | 121.4 | | | 121.4 | 27.1 | 148.5 |
| 718 | 4/1/2006 | 9/30/2020 | 63.9 | | | 63.9 | | 63.9 |
| 917 | 6/1/2008 | 9/30/2022 | 108.3 | | | 108.3 | | 108.3 |
| 1009 | 12/1/2016 | 9/30/2027 | 118.17 | | | 118.17 | 18.41 | 136.58 |
| 1032 | 2/1/2017 | 9/30/2028 | 45.89 | | | 45.89 | | 45.89 |
| 1041 | 4/1/2017 | 9/30/2031 | 237.3 | | | 237.3 | 38.97 | 276.27 |
| 1051 | 9/1/2017 | 9/30/2027 | 7.62 | | | 7.62 | | 7.62 |
| 1053 | 10/1/2017 | 9/30/2032 | 46.4 | | | 46.4 | 12.13 | 58.53 |
| 1055 | 10/1/2017 | 9/30/2032 | | 37.74 | | 37.74 | | 37.74 |
| 1073 | 5/1/2018 | 9/30/2032 | | 7.4 | | 7.4 | | 7.4 |
| 1074 | 5/1/2018 | 9/30/2032 | | 21.7 | | 21.7 | | 21.7 |
| | | | 2,890.78 | 318.34 | 47 | 3,256.12 | 249.64 | 3,505.76 |

2018 CREP Performance Report December 2018

SUMMARY OF GARDEN COUNTY CREP CONTRACTS AS OF SEPTEMBER 30, 2018

| WATER USE CONTRACT NUMBER | START DATE | END DATE | GROUNDWATER ONLY ACRES | SURFACE WATER ONLY ACRES | COMMINGLED ACRES | TOTAL IRRIGATED ACRES | TOTAL NON IRRIGATED ACRES | TOTAL ACRES |
|------------------------------------|---------------|-----------|---------------------------|-----------------------------------|---------------------|-----------------------------|------------------------------------|----------------|
| 80 | 2/1/2006 | 9/30/2020 | 5 | | 27 | 32 | | 32 |
| 260 | 9/1/2005 | 9/30/2019 | 75.5 | | | 75.5 | | 75.5 |
| 300 | 9/1/2005 | 9/30/2019 | 13.8 | | | 13.8 | | 13.8 |
| 301 | 8/1/2005 | 9/30/2019 | | 25.4 | | 25.4 | | 25.4 |
| 303 | 1/1/2006 | 9/30/2020 | 118.6 | | | 118.6 | | 118.6 |
| 320 | 10/1/2005 | 9/30/2020 | | 8 | | 8 | | 8 |
| 372 | 10/1/2005 | 9/30/2020 | | 56.9 | | 56.9 | | 56.9 |
| 373 | 10/1/2005 | 1/30/2020 | | 37.7 | | 37.7 | | 37.7 |
| 374 | 10/1/2005 | 9/30/2020 | | 18.9 | | 18.9 | | 18.9 |
| 526 | 10/1/2005 | 9/30/2020 | 84.9 | | | 84.9 | | 84.9 |
| 932 | 10/1/2009 | 9/30/2024 | 78.8 | | | 78.8 | | 78.8 |
| 935 | 4/1/2010 | 9/30/2024 | 77.1 | | | 77.1 | | 77.1 |
| 1031 | 10/1/2016 | 9/30/2031 | | 58.91 | | 58.91 | | 58.91 |
| 1046 | 5/1/2017 | 9/30/2031 | 5.9 | | | 5.9 | | 5.9 |
| 1047 | 10/1/2017 | 9/30/2032 | | 7.5 | | 7.5 | | 7.5 |
| 1054 | 10/1/2017 | 9/30/2032 | 16.21 | | | 16.21 | | 16.21 |
| | | | 475.81 | 213.31 | 27 | 716.12 | | 716.12 |

SUMMARY OF GOSPER COUNTY CREP CONTRACTS AS OF SEPTEMBER 30, 2018

| WATER USE CONTRACT NUMBER | START DATE | END DATE | GROUNDWATER ONLY ACRES | SURFACE WATER ONLY ACRES | COMMINGLED ACRES | TOTAL IRRIGATED ACRES | TOTAL NON IRRIGATED ACRES | TOTAL ACRES |
|---------------------------|---------------|-----------|---------------------------|-----------------------------------|---------------------|-----------------------------|------------------------------------|----------------|
| 65 | 12/1/2005 | 9/30/2020 | 63.7 | | | 63.7 | | 63.7 |
| 67 | 11/1/2005 | 9/30/2020 | 269.4 | | | 269.4 | 10.8 | 280.2 |
| 274 | 11/1/2005 | 9/30/2020 | 258.7 | | | 258.7 | 14 | 272.7 |
| 276 | 11/1/2005 | 9/30/2020 | 181 | | | 181 | | 181 |
| 314 | 12/1/2005 | 9/30/2020 | 96.9 | | | 96.9 | | 96.9 |
| 330 | 12/1/2005 | 9/30/2020 | 9.3 | | | 9.3 | | 9.3 |
| 694 | 10/1/2006 | 9/30/2021 | 133.3 | | | 133.3 | 19.7 | 153 |
| 772 | 10/1/2006 | 9/30/2021 | 137.9 | | | 137.9 | | 137.9 |
| 839 | 2/1/2007 | 9/30/2021 | 7.3 | | | 7.3 | | 7.3 |
| 847 | 5/1/2007 | 9/30/2021 | 27.5 | | | 27.5 | | 27.5 |
| 931 | 11/1/2009 | 9/30/2020 | 2.6 | | | 2.6 | | 2.6 |
| 1003 | 10/1/2016 | 9/30/2026 | 20.25 | | | 20.25 | | 20.25 |
| 1004 | 10/1/2016 | 9/30/2026 | 172.2 | | | 172.2 | 5.2 | 177.4 |
| 1023 | 12/1/2016 | 9/30/2027 | 50.31 | | | 50.31 | | 50.31 |
| 1024 | 10/1/2016 | 9/30/2026 | 38.48 | | | 38.48 | | 38.48 |
| 1045 | 4/1/2017 | 9/30/2027 | 73.18 | | | 73.18 | | 73.18 |
| 1052 | 10/1/2017 | 9/30/2027 | 79.43 | | | 79.43 | | 79.43 |
| 1060 | 10/1/2017 | 9/30/2027 | 16.62 | | _ | 16.62 | | 16.62 |
| 1065 | 10/1/2017 | 9/30/2027 | 61.52 | | | 61.52 | 17.86 | 79.38 |
| | | | 1,699.59 | | | 1,699.59 | 67.56 | 1,767.15 |

2018 CREP Performance Report December 2018

SUMMARY OF HARLAN COUNTY CREP CONTRACTS AS OF SEPTEMBER 30, 2018

| WATER USE CONTRACT NUMBER | START DATE | END DATE | GROUNDWATER ONLY ACRES | SURFACE WATER ONLY ACRES | COMMINGLED ACRES | TOTAL IRRIGATED ACRES | TOTAL NON IRRIGATED ACRES | TOTAL ACRES |
|---------------------------------|---------------|-----------|---------------------------|-----------------------------------|---------------------|-----------------------------|------------------------------------|----------------|
| 27 | 10/1/2005 | 9/30/2020 | 172.3 | | | 172.3 | 13.7 | 186 |
| 61 | 10/1/2005 | 9/30/2020 | 15.9 | | | 15.9 | | 15.9 |
| 62 | 11/1/2005 | 9/30/2020 | 124.5 | | | 124.5 | | 124.5 |
| 63 | 10/1/2005 | 9/30/2020 | 164.3 | | | 164.3 | 12.9 | 177.2 |
| 69 | 6/1/2005 | 9/30/2019 | 156 | | | 156 | 10.5 | 166.5 |
| 70 | 6/1/2005 | 9/30/2019 | 9.2 | | | 9.2 | | 9.2 |
| 74 | 10/1/2005 | 9/30/2020 | 89.4 | | | 89.4 | | 89.4 |
| 106 | 12/1/2005 | 9/30/2020 | 1.4 | | 4.8 | 6.2 | | 6.2 |
| 222 | 11/1/2005 | 9/30/2020 | 137 | | | 137 | | 137 |
| 285 | 2/1/2006 | 9/30/2020 | | | 4.8 | 4.8 | | 4.8 |
| 583 | 11/1/2005 | 9/30/2020 | 95.3 | | | 95.3 | | 95.3 |
| 632 | 12/1/2005 | 9/30/2020 | 120.7 | | | 120.7 | | 120.7 |
| 699 | 3/1/2006 | 9/30/2020 | 23.2 | | | 23.2 | | 23.2 |
| 801 | 10/1/2006 | 9/30/2021 | 20.9 | | | 20.9 | | 20.9 |
| 962 | 10/1/2016 | 9/30/2026 | 3.6 | | 126.76 | 130.36 | | 130.36 |
| 964 | 10/1/2016 | 9/30/2026 | 34.77 | | | 34.77 | | 34.77 |
| 1008 | 12/1/2016 | 9/30/2027 | 135.8 | | | 135.8 | 23.75 | 159.55 |
| 1063 | 10/1/2017 | 9/30/2027 | 104.88 | | | 104.88 | | 104.88 |
| | | | 1,409.15 | | 136.36 | 1,545.51 | 60.85 | 1,606.36 |

2018 CREP Performance Report December 2018

SUMMARY OF HAYES COUNTY CREP CONTRACTS AS OF SEPTEMBER 30, 2018

| WATER USE CONTRACT NUMBER | START DATE | END DATE | GROUNDWATER ONLY ACRES | SURFACE WATER ONLY ACRES | COMMINGLED ACRES | TOTAL IRRIGATED ACRES | TOTAL NON IRRIGATED ACRES | TOTAL ACRES |
|---------------------------------|---------------|-----------|---------------------------|-----------------------------------|---------------------|-----------------------------|------------------------------------|----------------|
| 348 | 1/1/2006 | 9/30/2020 | 104.3 | | | 104.3 | | 104.3 |
| 379 | 1/1/2006 | 9/30/2020 | | | 22.3 | 22.3 | | 22.3 |
| 380 | 11/1/2005 | 9/30/2020 | 91.4 | | | 91.4 | | 91.4 |
| 427 | 1/1/2006 | 9/30/2020 | 93 | | | 93 | | 93 |
| 457 | 1/1/2006 | 9/30/2020 | 5.8 | 18.4 | 158 | 182.2 | 12.4 | 194.6 |
| 463 | 1/1/2006 | 9/30/2020 | 20.3 | | | 20.3 | | 20.3 |
| 661 | 1/1/2006 | 9/30/2020 | 232.7 | | | 232.7 | | 232.7 |
| 751 | 10/1/2006 | 9/30/2021 | 184.7 | | | 184.7 | | 184.7 |
| 854 | 3/1/2007 | 9/30/2021 | 45.1 | | | 45.1 | | 45.1 |
| 934 | 5/1/2010 | 9/30/2024 | 8.2 | | | 8.2 | | 8.2 |
| 940 | 12/1/2010 | 9/30/2025 | 60 | | | 60 | | 60 |
| 967 | 10/1/2016 | 9/30/2026 | 38.7 | | | 38.7 | | 38.7 |
| 985 | 10/1/2016 | 9/30/2026 | 209.73 | | | 209.73 | 6.36 | 216.09 |
| 989 | 10/1/2016 | 9/30/2026 | 127.95 | | | 127.95 | 5.74 | 133.69 |
| 1021 | 10/1/2016 | 9/30/2026 | 58.91 | | | 58.91 | | 58.91 |
| 1025 | 10/1/2016 | 9/30/2026 | 55.2 | | | 55.2 | | 55.2 |
| 1029 | 10/1/2016 | 9/30/2026 | 144.31 | | | 144.31 | 13.02 | 157.33 |
| | | | 1,480.3 | 18.4 | 180.3 | 1679 | 37.52 | 1,716.52 |

SUMMARY OF HITCHCOCK COUNTY CREP CONTRACTS AS OF SEPTEMBER 30, 2018

| | SUMINIARY OF HITCHCOCK COUNTY CREP CONTRACTS AS OF SEPTEMBER 30, 2016 | | | | | | | |
|------------------------------------|---|-----------|---------------------------|-----------------------------------|---------------------|-----------------------------|------------------------------------|----------------|
| WATER USE CONTRACT NUMBER | START DATE | END DATE | GROUNDWATER ONLY ACRES | SURFACE WATER ONLY ACRES | COMMINGLED ACRES | TOTAL IRRIGATED ACRES | TOTAL NON IRRIGATED ACRES | TOTAL ACRES |
| 253 | 10/1/2005 | 9/30/2020 | | | 24 | 24 | | 24 |
| 334 | 11/1/2005 | 9/30/2020 | | 40.5 | 21 | 61.5 | | 61.5 |
| 335 | 7/1/2005 | 9/30/2019 | 110.8 | | | 110.8 | | 110.8 |
| 336 | 6/1/2005 | 9/30/2019 | 85.9 | | | 85.9 | | 85.9 |
| 338 | 1/1/2006 | 9/30/2020 | | 37.8 | | 37.8 | | 37.8 |
| 339 | 1/1/2006 | 9/30/2020 | | 97 | | 97 | 6 | 103 |
| 341 | 11/1/2005 | 9/30/2020 | | 222.5 | | 222.5 | | 222.5 |
| 342 | 3/1/2006 | 9/30/2020 | 106.7 | | | 106.7 | | 106.7 |
| 343 | 7/1/2005 | 9/30/2019 | 260.6 | | | 260.6 | | 260.6 |
| 347 | 1/1/2006 | 9/30/2020 | 41.6 | | 20 | 61.6 | | 61.6 |
| 349 | 11/1/2005 | 9/30/2020 | 25.13 | 22.57 | | 47.7 | | 47.7 |
| 355 | 1/1/2006 | 9/30/2020 | | | 177.1 | 177.1 | | 177.1 |
| 356 | 1/1/2006 | 9/30/2020 | | 67.7 | | 67.7 | | 67.7 |
| 364 | 11/1/2005 | 9/30/2020 | 1.52 | | 100.88 | 102.4 | | 102.4 |
| 367 | 1/1/2006 | 9/30/2020 | 16.2 | | 73.2 | 89.4 | | 89.4 |
| 368 | 1/1/2006 | 9/30/2020 | 255 | | | 255 | | 255 |
| 370 | 1/1/2006 | 9/30/2020 | | 127.8 | | 127.8 | 18.5 | 146.3 |
| 382 | 1/1/2006 | 9/30/2020 | | 53.9 | | 53.9 | | 53.9 |
| 384 | 12/1/2005 | 9/30/2020 | | | 56.8 | 56.8 | | 56.8 |
| 437 | 2/1/2006 | 9/30/2020 | 5.4 | | 60.1 | 65.5 | | 65.5 |
| 444 | 1/1/2006 | 9/30/2020 | 99.5 | | 26 | 125.5 | | 125.5 |
| 462 | 11/1/2005 | 9/30/2020 | 3.1 | | 121.6 | 124.7 | | 124.7 |
| 488 | 10/1/2005 | 9/30/2020 | | | 71.2 | 71.2 | | 71.2 |
| 535 | 12/1/2005 | 9/30/2020 | | 108 | | 108 | | 108 |
| 639 | 5/1/2006 | 9/30/2020 | | 78 | | 78 | | 78 |
| 671 | 1/1/2006 | 9/30/2020 | | 11.1 | 34.8 | 45.9 | | 45.9 |
| 672 | 1/1/2006 | 9/30/2020 | | | 119.9 | 119.9 | | 119.9 |
| 698 | 10/1/2006 | 9/30/2021 | 4.5 | | 80.5 | 85 | | 85 |
| 730 | 7/1/2006 | 9/30/2020 | 47.7 | | | 47.7 | | 47.7 |
| 744 | 7/1/2006 | 9/30/2020 | 10.7 | | | 10.7 | | 10.7 |
| 760 | 7/1/2006 | 9/30/2020 | | | 7.3 | 7.3 | | 7.3 |
| 761 | 10/1/2006 | 9/30/2021 | 70.9 | | 22.6 | 93.5 | | 93.5 |
| 762 | 7/1/2006 | 9/30/2020 | 120.9 | | | 120.9 | | 120.9 |
| 764 | 12/1/2006 | 9/30/2021 | 76.6 | | | 76.6 | | 76.6 |
| 787 | 11/1/2006 | 9/30/2021 | 84.2 | | | 84.2 | | 84.2 |
| 813 | 1/1/2007 | 9/30/2021 | 180.8 | | | 180.8 | | 180.8 |
| 814 | 11/1/2006 | 9/30/2021 | | 50.4 | | 50.4 | | 50.4 |

2018 CREP Performance Report December 2018

SUMMARY OF HITCHCOCK COUNTY CREP CONTRACTS AS OF SEPTEMBER 30, 2018

| WATER USE CONTRACT NUMBER | START DATE | END DATE | GROUNDWATER ONLY ACRES | SURFACE WATER ONLY ACRES | COMMINGLED ACRES | TOTAL IRRIGATED ACRES | TOTAL NON IRRIGATED ACRES | TOTAL ACRES |
|------------------------------------|---------------|-----------|---------------------------|-----------------------------------|---------------------|-----------------------------|------------------------------------|----------------|
| 816 | 11/1/2006 | 9/30/2021 | 28 | | | 28 | | 28 |
| 856 | 4/1/2007 | 9/30/2021 | 16.4 | | 68 | 84.4 | | 84.4 |
| 872 | 1/1/2008 | 9/30/2022 | 0.7 | | 57.3 | 58 | | 58 |
| 873 | 1/1/2008 | 9/30/2022 | 102.2 | | | 102.2 | | 102.2 |
| 877 | 10/1/2007 | 9/30/2022 | | 50.3 | | 50.3 | | 50.3 |
| 936 | 10/1/2010 | 9/30/2020 | | 2.2 | | 2.2 | | 2.2 |
| 937 | 10/1/2010 | 9/30/2020 | | 1.5 | | 1.5 | | 1.5 |
| 973 | 10/1/2016 | 9/30/2031 | 93.1 | | | 93.1 | | 93.1 |
| 979 | 10/1/2016 | 9/30/2026 | 12.35 | | 150.46 | 162.81 | | 162.81 |
| 991 | 10/1/2016 | 9/30/2026 | 115.96 | | | 115.96 | | 115.96 |
| 997 | 10/1/2016 | 9/30/2026 | 17.26 | | | 17.26 | | 17.26 |
| 1002 | 10/1/2016 | 9/30/2026 | | | 71.37 | 71.37 | | 71.37 |
| 1013 | 10/1/2016 | 9/30/2026 | | 102.63 | | 102.36 | | 102.63 |
| 1026 | 10/1/2016 | 9/30/2026 | 114.78 | | | 114.78 | 28.98 | 143.76 |
| 1072 | 5/1/2018 | 9/30/2018 | 71.96 | | | 71.96 | | 71.96 |
| | | | 2,180.43 | 1,075.43 | 1,362.61 | 4,618.47 | 53.48 | 4,671.95 |

SUMMARY OF KEITH COUNTY CREP CONTRACTS AS OF SEPTEMBER 30, 2018

| WATER USE CONTRACT NUMBER | START DATE | END DATE | GROUNDWATER ONLY ACRES | SURFACE WATER ONLY ACRES | COMMINGLED ACRES | TOTAL IRRIGATED ACRES | TOTAL NON IRRIGATED ACRES | TOTAL ACRES |
|------------------------------------|---------------|-----------|---------------------------|-----------------------------------|---------------------|-----------------------------|------------------------------------|----------------|
| 952 | 10/1/2013 | 9/30/2023 | 14.6 | | | 14.6 | | 14.6 |
| 969 | 10/1/2016 | 9/30/2026 | 138.65 | | | 138.65 | | 138.65 |
| 970 | 10/1/2016 | 9/30/2026 | 88.29 | | | 88.29 | | 88.29 |
| 1069 | 5/1/2018 | 9/30/2028 | 74.94 | | | 74.94 | | 74.94 |
| | | | 316.48 | | | 316.48 | | 316.48 |

2018 CREP Performance Report December 2018

SUMMARY OF LINCOLN COUNTY CREP CONTRACTS AS OF SEPTEMBER 30, 2018

| WATER USE CONTRACT NUMBER | START DATE | END DATE | GROUNDWATER ONLY ACRES | SURFACE WATER ONLY ACRES | COMMINGLED ACRES | TOTAL IRRIGATED ACRES | TOTAL NON IRRIGATED ACRES | TOTAL ACRES |
|---------------------------|---------------|-----------|---------------------------|-----------------------------------|---------------------|-----------------------------|------------------------------------|----------------|
| 375 | 10/1/2005 | 9/30/2020 | | 42 | | 42 | | 42 |
| 395 | 6/1/2005 | 9/30/2019 | 54.3 | | | 54.3 | | 54.3 |
| 397 | 8/1/2005 | 9/30/2019 | | 58.8 | | 58.8 | | 58.8 |
| 398 | 3/1/2006 | 9/30/2020 | | 14 | | 14 | | 14 |
| 408 | 11/1/2005 | 9/30/2020 | | 0.7 | 43 | 43.7 | | 43.7 |
| 409 | 12/1/2005 | 9/30/2020 | 315.6 | | | 315.6 | 25.1 | 340.7 |
| 537 | 1/1/2006 | 9/30/2020 | | | 74.4 | 74.4 | | 74.4 |
| 633 | 11/1/2005 | 9/30/2020 | 224.8 | | | 224.8 | | 224.8 |
| 657 | 2/1/2006 | 9/30/2020 | | 43.3 | | 43.3 | | 43.3 |
| 662 | 11/1/2006 | 9/30/2021 | | | 61.9 | 61.9 | | 61.9 |
| 675 | 1/1/2006 | 9/30/2020 | 455.5 | | | 455.5 | | 455.5 |
| 682 | 2/1/2006 | 9/30/2020 | 133.2 | | | 133.2 | 14.8 | 148 |
| 722 | 10/1/2006 | 9/30/2021 | 13.7 | | | 13.7 | | 13.7 |
| 736 | 7/1/2006 | 9/30/2020 | | | 9.3 | 9.3 | | 9.3 |
| 789 | 1/1/2007 | 9/30/2021 | | 23.1 | | 23.1 | | 23.1 |
| 939 | 2/1/2011 | 9/30/2021 | | 62.73 | 137.97 | 200.7 | | 200.7 |
| 943 | 2/1/2012 | 9/30/2022 | 40.8 | | | 40.8 | 0.7 | 41.5 |
| | | | 1,237.9 | 244.63 | 326.57 | 1,809.1 | 40.6 | 1,849.7 |

2018 CREP Performance Report December 2018

SUMMARY OF MORRILL COUNTY CREP CONTRACTS AS OF SEPTEMBER 30, 2018

| WATER USE CONTRACT NUMBER | START DATE | END DATE | GROUNDWATER ONLY ACRES | SURFACE WATER ONLY ACRES | COMMINGLED ACRES | TOTAL IRRIGATED ACRES | TOTAL NON IRRIGATED ACRES | TOTAL ACRES |
|---------------------------------|---------------|-----------|---------------------------|-----------------------------------|---------------------|-----------------------------|------------------------------------|----------------|
| 41 | 10/1/2005 | 9/30/2020 | | 14.8 | | 14.8 | 2.1 | 16.9 |
| 42 | 10/1/2005 | 9/30/2020 | | 48.6 | | 48.6 | | 48.6 |
| 44 | 7/1/2005 | 9/30/2020 | | 4.6 | | 4.6 | | 4.6 |
| 46 | 7/1/2005 | 9/30/2019 | | 11.4 | | 11.4 | | 11.4 |
| 47 | 7/1/2005 | 9/30/2019 | | 58 | | 58 | | 58 |
| 48 | 10/1/2005 | 9/30/2020 | | 27.4 | | 27.4 | 3.2 | 30.6 |
| 49 | 1/1/2006 | 9/30/2020 | | 29.52 | | 29.52 | | 29.52 |
| 51 | 11/1/2005 | 9/30/2020 | | 8.3 | | 8.3 | | 8.3 |
| 52 | 10/1/2005 | 9/30/2020 | | 26.5 | | 26.5 | | 26.5 |
| 56 | 10/1/2005 | 9/30/2020 | | 29.1 | | 29.1 | | 29.1 |
| 297 | 10/1/2005 | 9/30/2020 | 390.6 | | | 390.6 | | 390.6 |
| 566 | 10/1/2005 | 9/30/2020 | 35.2 | | 63.6 | 98.8 | | 98.8 |
| 656 | 12/1/2005 | 9/30/2020 | 126.3 | | | 126.3 | | 126.3 |
| 701 | 4/1/2008 | 9/30/2022 | | | 23.1 | 23.1 | | 23.1 |
| 702 | 4/1/2008 | 9/30/2022 | | 22.5 | | 22.5 | | 22.5 |
| 706 | 4/1/2008 | 9/30/2022 | | 106.8 | | 106.8 | | 106.8 |
| 713 | 10/1/2008 | 9/30/2023 | | 36.6 | | 36.6 | | 36.6 |
| 714 | 10/1/2008 | 9/30/2018 | | 140.3 | | 140.3 | | 140.3 |
| 921 | 7/1/2008 | 9/30/2020 | | 11.5 | | 11.5 | | 11.5 |
| 923 | 10/1/2008 | 9/30/2018 | | 10.2 | | 10.2 | | 10.2 |
| 925 | 2/1/2009 | 9/30/2023 | | 10 | | 10 | | 10 |
| 926 | 2/1/2009 | 9/30/2023 | | 3.7 | | 3.7 | | 3.7 |
| 928 | 10/1/2009 | 9/30/2024 | | 54.7 | | 54.7 | | 54.7 |
| 929 | 10/1/2009 | 9/30/2024 | | 27.2 | | 27.2 | | 27.2 |
| 941 | 6/1/2011 | 9/30/2025 | | 17.4 | | 17.4 | | 17.4 |
| 942 | 10/1/2011 | 9/30/2026 | | 35.3 | | 35.3 | | 35.3 |
| 948 | 10/1/2013 | 9/30/2023 | | 5.7 | | 5.7 | | 5.7 |
| 949 | 10/1/2013 | 9/30/2023 | | 4.6 | | 4.6 | | 4.6 |
| 950 | 10/1/2013 | 9/30/2028 | | 2.8 | | 2.8 | | 2.8 |
| 951 | 10/1/2013 | 9/30/2028 | | | 22 | 22 | | 22 |
| 955 | 2/1/2016 | 9/30/2030 | | 9.59 | | 9.59 | | 9.59 |
| 958 | 10/1/2016 | 9/30/2026 | | 13.35 | | 13.35 | | 13.35 |
| 961 | 10/1/2016 | 9/30/2031 | 40.68 | | | 40.68 | | 40.68 |
| 963 | 10/1/2016 | 9/30/2030 | 16.12 | | | 16.12 | | 16.12 |
| 966 | 10/1/2016 | 9/30/2028 | 133.2 | | | 133.2 | 4.6 | 137.8 |
| 968 | 10/1/2016 | 9/30/2026 | 232.22 | | | 232.22 | | 232.22 |
| 987 | 10/1/2016 | 9/30/2026 | 124.01 | | | 124.01 | | 124.01 |
| 1066 | 11/1/2017 | 9/30/2032 | | 7.51 | | 7.51 | | 7.51 |
| | | | 1,098.33 | 777.67 | 108.7 | 1,984.7 | 9.9 | 1,994.6 |

2018 CREP Performance Report December 2018

SUMMARY OF NUCKOLLS COUNTY CREP CONTRACTS AS OF SEPTEMBER 30, 2018

| WATER USE CONTRACT NUMBER | START DATE | END DATE | GROUNDWATER ONLY ACRES | SURFACE WATER ONLY ACRES | COMMINGLED ACRES | TOTAL IRRIGATED ACRES | TOTAL NON IRRIGATED ACRES | TOTAL ACRES |
|---------------------------------|---------------|-----------|---------------------------|-----------------------------------|---------------------|-----------------------------|------------------------------------|----------------|
| 785 | 10/1/2006 | 10/1/2021 | | 11 | | 11 | | 11 |
| | | | | 11 | | 11 | | 11 |

SUMMARY OF RED WILLOW COUNTY CREP CONTRACTS AS OF SEPTEMBER 30, 2018

| WATER USE CONTRACT NUMBER | START DATE | END DATE | GROUNDWATER ONLY ACRES | SURFACE WATER ONLY ACRES | COMMINGLED ACRES | TOTAL IRRIGATED ACRES | TOTAL NON IRRIGATED ACRES | TOTAL ACRES |
|------------------------------------|---------------|-----------|---------------------------|-----------------------------------|---------------------|-----------------------------|------------------------------------|----------------|
| 230 | 1/1/2006 | 9/30/2020 | | | 134.9 | 134.9 | | 134.9 |
| 232 | 1/1/2006 | 9/30/2020 | | 56 | | 56 | | 56 |
| 234 | 11/1/2005 | 9/30/2020 | | 181.4 | | 181.4 | | 181.4 |
| 235 | 12/1/2005 | 9/30/2020 | 46.1 | | | 46.1 | | 46.1 |
| 242 | 10/1/2005 | 9/30/2020 | | 26.6 | | 26.6 | | 26.6 |
| 243 | 10/1/2005 | 9/30/2020 | | 37.9 | | 37.9 | | 37.9 |
| 248 | 11/1/2005 | 9/30/2020 | 73.8 | 10.1 | 49.9 | 133.8 | 6.9 | 140.7 |
| 249 | 11/1/2005 | 9/30/2020 | | 22.9 | | 22.9 | | 22.9 |
| 351 | 11/1/2005 | 9/30/2020 | | | 144.3 | 144.3 | | 144.3 |
| 352 | 1/1/2006 | 9/30/2020 | | 25.4 | 154.7 | 180.1 | | 180.1 |
| 353 | 1/1/2006 | 9/30/2020 | | | 62.5 | 62.5 | | 62.5 |
| 354 | 1/1/2006 | 9/30/2020 | | 2.8 | 59.3 | 62.1 | | 62.1 |
| 365 | 1/1/2006 | 9/30/2020 | | 221.7 | | 221.7 | | 221.7 |
| 366 | 11/1/2005 | 9/30/2020 | 44.7 | | | 44.7 | | 44.7 |
| 402 | 11/1/2005 | 9/30/2020 | 49.7 | | | 49.7 | | 49.7 |
| 456 | 12/1/2005 | 9/30/2020 | | 15 | | 15 | | 15 |
| 458 | 11/1/2005 | 9/30/2020 | | 48.4 | | 48.4 | | 48.4 |
| 459 | 12/1/2005 | 9/30/2020 | | | 137.6 | 137.6 | 9.6 | 147.2 |
| 461 | 11/1/2005 | 9/30/2020 | 173.8 | | | 173.8 | 55.3 | 229.1 |
| 563 | 10/1/2005 | 9/30/2020 | | | 120.1 | 120.1 | | 120.1 |
| 571 | 1/1/2006 | 9/30/2020 | | 151.9 | | 151.9 | | 151.9 |
| 572 | 1/1/2006 | 9/30/2020 | | 20.7 | | 20.7 | | 20.7 |
| 593 | 1/1/2006 | 9/30/2020 | | 103.2 | | 103.2 | | 103.2 |
| 611 | 11/1/2005 | 9/30/2020 | 116.5 | | | 116.5 | 6.9 | 123.4 |
| 641 | 11/1/2005 | 9/30/2020 | | 110.1 | | 110.1 | | 110.1 |
| 738 | 12/1/2006 | 9/30/2020 | | | 40.98 | 40.98 | 4.92 | 45.9 |
| 746 | 6/1/2006 | 9/30/2020 | 13.7 | | 85.7 | 99.4 | | 99.4 |
| 849 | 11/1/2007 | 9/30/2018 | | 105.8 | | 105.8 | | 105.8 |
| 857 | 12/1/2007 | 9/30/2021 | | 14.3 | | 14.3 | | 14.3 |

2018 CREP Performance Report December 2018

SUMMARY OF RED WILLOW COUNTY CREP CONTRACTS AS OF SEPTEMBER 30, 2018

| WATER USE CONTRACT NUMBER | START DATE | END DATE | GROUNDWATER ONLY ACRES | SURFACE WATER ONLY ACRES | COMMINGLED ACRES | TOTAL IRRIGATED ACRES | TOTAL NON IRRIGATED ACRES | TOTAL ACRES |
|------------------------------------|---------------|-----------|---------------------------|-----------------------------------|---------------------|-----------------------------|------------------------------------|----------------|
| 858 | 4/1/2007 | 9/30/2020 | | 9.53 | | 9.53 | | 9.53 |
| 874 | 11/1/2007 | 9/30/2020 | | 40.2 | | 40.2 | | 40.2 |
| 875 | 12/1/2007 | 9/30/2022 | | 50.6 | | 50.6 | 1.6 | 52.2 |
| 913 | 1/1/2008 | 9/30/2020 | | 11 | | 11 | | 11 |
| 959 | 10/1/2016 | 9/30/2026 | | | 70 | 70 | 9.1 | 79.1 |
| 977 | 10/1/2016 | 9/30/2026 | | | 172.26 | 172.26 | | 172.26 |
| 978 | 10/1/2016 | 9/30/2031 | 73.6 | | | 73.6 | | 73.6 |
| 980 | 10/1/2016 | 9/30/2026 | 19.27 | | | 19.27 | | 19.27 |
| 981 | 10/1/2016 | 9/30/2026 | 64.15 | 27.48 | | 91.63 | 10.55 | 102.18 |
| 982 | 10/1/2016 | 9/30/2026 | 62.61 | | | 62.61 | | 62.61 |
| 983 | 10/1/2016 | 9/30/2026 | | 18.48 | | 18.48 | | 18.48 |
| 984 | 10/1/2016 | 9/30/2026 | | | 52.04 | 52.04 | | 52.04 |
| 990 | 10/1/2016 | 9/30/2026 | | 2 | 46.58 | 48.58 | | 48.58 |
| 994 | 10/1/2016 | 9/30/2026 | | 7 | | 7 | | 7 |
| 995 | 10/1/2016 | 9/30/2026 | | 69.8 | | 69.8 | 2.47 | 72.27 |
| 996 | 10/1/2016 | 9/30/2026 | | 7.61 | | 7.61 | | 7.61 |
| 998 | 10/1/2016 | 9/30/2026 | 47.4 | | | 47.4 | | 47.4 |
| 999 | 10/1/2016 | 9/30/2026 | 79.6 | | | 49.6 | 9.91 | 89.51 |
| 1000 | 12/1/2016 | 9/30/2026 | | 53.33 | | 53.33 | 5.84 | 59.17 |
| 1001 | 10/1/2016 | 9/30/2026 | | 124.4 | | 124.4 | 31.96 | 156.36 |
| 1005 | 10/1/2016 | 9/30/2031 | | 54.01 | | 54.01 | | 54.01 |
| 1006 | 10/1/2016 | 9/30/2026 | 30.1 | | 84.6 | 114.7 | | 114.7 |
| 1007 | 10/1/2016 | 9/30/2026 | | 40.1 | | 40.1 | | 40.1 |
| 1010 | 10/1/2016 | 9/30/2026 | 2.48 | | 37.6 | 40.08 | | 40.08 |
| 1011 | 10/1/2016 | 9/30/2026 | 14.91 | 51.4 | 25.09 | 91.4 | | 91.4 |
| 1020 | 10/1/2016 | 9/30/2026 | | 19.3 | 87.5 | 106.8 | | 106.8 |
| 1056 | 10/1/2017 | 9/30/2027 | | | 15.5 | 15.5 | | 15.5 |
| 1061 | 10/1/2017 | 9/30/2032 | | 125.66 | | 125.66 | | 125.66 |
| 1062 | 12/1/2017 | 9/30/2027 | 68.5 | | | 68.5 | 2.6 | 71.1 |
| 1071 | 5/1/2018 | 9/30/2032 | | 100.8 | | 100.8 | | 100.8 |
| | | | 980.92 | 1.966.9 | 1.581.15 | 4.528.97 | 157.65 | 4,686.62 |

2018 CREP Performance Report December 2018

SUMMARY OF SCOTTS BLUFF COUNTY CREP CONTRACTS AS OF SEPTEMBER 30, 2018

| WATER USE CONTRACT NUMBER | START DATE | END DATE | GROUNDWATER ONLY ACRES | SURFACE WATER ONLY ACRES | COMMINGLED ACRES | TOTAL IRRIGATED ACRES | TOTAL NON IRRIGATED ACRES | TOTAL ACRES |
|---------------------------------|---------------|-----------|---------------------------|-----------------------------------|---------------------|-----------------------------|------------------------------------|----------------|
| 109 | 10/1/2005 | 9/30/2020 | | | 54 | 54 | | 54 |
| 111 | 10/1/2005 | 9/30/2020 | 39.3 | 70.5 | | 109.8 | | 109.8 |
| 114 | 10/1/2005 | 9/30/2020 | | 22.2 | | 22.2 | | 22.2 |
| 115 | 10/1/2005 | 9/30/2020 | | 103.4 | | 103.4 | | 103.4 |
| 117 | 10/1/2005 | 9/30/2020 | | 50.4 | | 50.4 | | 50.4 |
| 126 | 1/1/2006 | 9/30/2020 | 147.7 | | | 147.7 | | 147.7 |
| 127 | 10/1/2006 | 9/30/2020 | 2 | 264.8 | 10.5 | 277.3 | | 277.3 |
| 150 | 10/1/2005 | 9/30/2020 | | 132.5 | | 132.5 | | 132.5 |
| 151 | 8/1/2005 | 9/30/2019 | | 71.4 | | 71.4 | | 71.4 |
| 154 | 10/1/2005 | 9/30/2019 | | 17.6 | | 17.6 | | 17.6 |
| 157 | 10/1/2005 | 9/30/2020 | | 39.12 | | 39.12 | | 39.12 |
| 158 | 10/1/2005 | 9/30/2020 | | 125.9 | | 125.9 | | 125.9 |
| 159 | 10/1/2005 | 9/30/2020 | | 8.5 | | 8.5 | | 8.5 |
| 160 | 10/1/2005 | 9/30/2020 | | 20.2 | | 20.2 | | 20.2 |
| 161 | 10/1/2005 | 9/30/2020 | | 141.5 | | 141.5 | | 141.5 |
| 167 | 10/1/2005 | 9/30/2020 | | 39.5 | | 39.5 | | 39.5 |
| 194 | 8/1/2005 | 9/30/2019 | | 24.2 | | 24.2 | | 24.2 |
| 195 | 10/1/2005 | 9/30/2020 | | 24.1 | | 24.1 | | 24.1 |
| 196 | 10/1/2005 | 9/30/2020 | | 86.6 | | 86.6 | | 86.6 |
| 197 | 10/1/2005 | 9/30/2020 | | 158.2 | | 158.2 | | 158.2 |
| 200 | 10/1/2005 | 9/30/2020 | | 69.6 | | 69.6 | | 69.6 |
| 201 | 10/1/2005 | 9/30/2020 | | 103.6 | | 103.6 | | 103.6 |
| 204 | 10/1/2005 | 9/30/2020 | | 40.06 | | 40.06 | | 40.06 |
| 205 | 10/1/2005 | 9/30/2020 | | 13.6 | | 13.6 | | 13.6 |
| 213 | 10/1/2005 | 9/30/2020 | | 7.7 | | 7.7 | | 7.7 |
| 214 | 10/1/2005 | 9/30/2020 | | 198.6 | | 198.6 | | 198.6 |
| 215 | 10/1/2005 | 9/30/2020 | | | 74.7 | 74.7 | | 74.7 |
| 216 | 10/1/2005 | 9/30/2020 | | 64.9 | | 64.9 | | 64.9 |
| 218 | 10/1/2005 | 9/30/2020 | | 65.3 | | 65.3 | | 65.3 |
| 791 | 3/1/2007 | 9/30/2021 | 73 | | | 73 | | 73 |
| 953 | 10/1/2014 | 9/30/2024 | | 11.01 | | 11.01 | | 11.01 |
| 954 | 10/1/2015 | 9/30/2030 | | 22.71 | | 22.71 | | 22.71 |
| 957 | 10/1/2016 | 9/30/2031 | | 28 | | 28 | | 28 |
| 1068 | 3/1/2018 | 9/30/2032 | | 70.06 | | 70.06 | | 70.06 |
| 1075 | 5/1/2018 | 9/30/2028 | | 35.18 | | 35.18 | | 35.18 |
| | | | 262 | 2,130.94 | 139.2 | 2,532.14 | | 2,532.14 |

2018 CREP Performance Report December 2018

SUMMARY OF SIOUX COUNTY CREP CONTRACTS AS OF SEPTEMBER 30, 2018

| WATER USE CONTRACT NUMBER | START DATE | END DATE | GROUNDWATER ONLY ACRES | SURFACE WATER ONLY ACRES | COMMINGLED ACRES | TOTAL IRRIGATED ACRES | TOTAL NON IRRIGATED ACRES | TOTAL ACRES |
|---------------------------------|---------------|-----------|---------------------------|-----------------------------------|---------------------|-----------------------------|------------------------------------|----------------|
| 162 | 10/1/2005 | 9/30/2020 | | 18.4 | | 18.4 | | 18.4 |
| 163 | 10/1/2005 | 9/30/2020 | | 6 | | 6 | | 6 |
| 164 | 10/1/2005 | 9/30/2020 | | 18.6 | | 18.6 | | 18.6 |
| 168 | 10/1/2005 | 9/30/2020 | | 30.9 | | 30.9 | | 30.9 |
| 169 | 1/1/2006 | 9/30/2020 | | 123.6 | | 123.6 | | 123.6 |
| 1070 | 4/1/2018 | 9/30/2032 | | 38.99 | | 38.99 | | 38.99 |
| | | | | 236.49 | | 236.49 | | 236.49 |

SUMMARY OF WEBSTER COUNTY CREP CONTRACTS AS OF SEPTEMBER 30, 2018

| WATER USE CONTRACT NUMBER | START DATE | END DATE | GROUNDWATER ONLY ACRES | SURFACE WATER ONLY ACRES | COMMINGLED ACRES | TOTAL IRRIGATED ACRES | TOTAL NON IRRIGATED ACRES | TOTAL ACRES |
|------------------------------------|---------------|-----------|---------------------------|-----------------------------------|---------------------|-----------------------------|------------------------------------|----------------|
| 281 | 11/1/2005 | 9/30/2020 | | 44.4 | | 44.4 | | 44.4 |
| 282 | 1/1/2006 | 9/30/2020 | 1.5 | | 22.6 | 24.1 | | 24.1 |
| 283 | 1/1/2006 | 9/30/2020 | | | 37.5 | 37.5 | | 37.5 |
| 284 | 1/1/2006 | 9/30/2020 | 3.5 | | 58.1 | 61.6 | | 61.6 |
| 385 | 12/1/2005 | 9/30/2020 | | 134.9 | | 134.9 | | 134.9 |
| 448 | 12/1/2005 | 9/30/2020 | | 29.7 | | 29.7 | | 29.7 |
| 449 | 12/1/2005 | 9/30/2020 | | 48.1 | | 48.1 | | 48.1 |
| 590 | 11/1/2005 | 9/30/2020 | 28.6 | | | 28.6 | | 28.6 |
| 623 | 2/1/2006 | 10/1/2020 | 98.8 | 41 | 16.2 | 156 | 2.2 | 158.2 |
| 627 | 2/1/2006 | 10/1/2020 | | 47 | | 47 | | 47 |
| 743 | 10/1/2006 | 9/30/2021 | | 9.4 | | 9.4 | | 9.4 |
| 852 | 3/1/2007 | 9/30/2017 | 127.4 | | | 127.4 | 19.75 | 147.15 |
| | | | 259.8 | 354.5 | 134.4 | 748.7 | 21.95 | 770.65 |

APPENDIX G

SUMMARY OF ACRES APPROVED BY NRD AS OF SEPTEMBER 30, 2018

| NATURAL RESOURCES DISTRICTS | COUNT OF CONTRACTS | GROUNDWATER ONLY ACRES | SURFACE WATER ONLY ACRES | COMINGLED ACRES | TOTAL IRRIGATED ACRES | TOTAL NON- IRRIGATED ACRES | TOTAL ACRES |
|--------------------------------|--------------------|---------------------------|--------------------------------|-----------------|-----------------------------|-------------------------------------|----------------|
| Central Platte | 21 | 870.61 | 73.81 | 134.5 | 1,078.92 | | 1,078.92 |
| Lower Republican | 98 | 5,823.62 | 941.39 | 765.46 | 7,530.47 | 397.54 | 7,928.01 |
| Middle Republican | 163 | 8,918.35 | 3,092.23 | 3,236.76 | 15,247.34 | 414.05 | 15,661.39 |
| North Platte | 97 | 2,094.74 | 3,358.41 | 274.9 | 5,728.05 | 19.1 | 5,747.15 |
| South Platte | 2 | 142.3 | | | 142.3 | 30.23 | 172.53 |
| Tri-Basin (Platte) | 1 | 2.6 | | | 2.6 | | 2.6 |
| Tri-Basin (Republican) | 19 | 1,763.69 | | | 1,763.69 | 67.56 | 1,831.25 |
| Twin Platte | 15 | 357.28 | 244.63 | 326.57 | 928.48 | 0.7 | 929.18 |
| Upper Republican | 65 | 9,619.86 | | 149.8 | 9,769.66 | 517.08 | 10,286.74 |
| GRAND TOTAL | 481 | 29,593.05 | 7,710.47 | 4,887.99 | 42,191.51 | 1,446.26 | 43,637.77 |

NATURAL RESOURCES DISTRICTS IN PLATTE BASIN

CREP CONTRACTS IN CENTRAL PLATTE NATURAL RESOURCES DISTRICT

| WATER USE CONTRACT NUMBER | START DATE | END DATE | GROUND- WATER ONLY ACRES | SURFACE WATER ONLY ACRES | COMINGLED ACRES | TOTAL IRRIGATED ACRES | TOTAL NON- IRRIGATED ACRES | TOTAL ACRES |
|---------------------------------|------------|-----------|-----------------------------------|-----------------------------------|-----------------|-----------------------------|-------------------------------------|----------------|
| 307 | 6/1/2005 | 9/30/2019 | 79.5 | | | 79.5 | | 79.5 |
| 466 | 6/1/2005 | 9/30/2019 | 110.4 | | | 110.4 | | 110.4 |
| 467 | 1/1/2006 | 9/30/2020 | 46.9 | 21 | 23.1 | 91 | | 91 |
| 648 | 6/1/2006 | 9/30/2020 | 38.4 | | 111.4 | 149.8 | | 149.8 |
| 684 | 4/1/2006 | 9/30/2020 | 22.8 | | | 22.8 | | 22.8 |
| 685 | 3/1/2006 | 9/30/2020 | 8.9 | | | 8.9 | | 8.9 |
| 686 | 3/1/2006 | 9/30/2020 | 80.1 | | | 80.1 | | 80.1 |
| 720 | 4/1/2006 | 9/30/2020 | 40 | | | 40 | | 40 |
| 734 | 1/1/2007 | 9/30/2021 | 70.8 | | | 70.8 | | 70.8 |
| 865 | 3/1/2008 | 9/30/2018 | 39.8 | | | 39.8 | | 39.8 |
| 924 | 4/1/2009 | 9/30/2019 | 7.6 | | | 7.6 | | 7.6 |
| 933 | 4/1/2010 | 9/30/2020 | | 11.7 | | 11.7 | | 11.7 |
| 960 | 10/1/2016 | 9/30/2026 | 30.24 | | | 30.24 | | 30.24 |
| 986 | 10/1/2016 | 9/30/2026 | 16.71 | | | 16.71 | | 16.71 |
| 988 | 10/1/2016 | 9/30/2026 | 106.14 | | | 106.14 | | 16.14 |
| 1017 | 10/1/2016 | 9/30/2026 | 19.25 | | | 19.25 | | 19.25 |
| 1030 | 10/1/2016 | 9/30/2026 | 8.68 | | | 8.68 | | 8.68 |
| 1043 | 5/1/2017 | 9/30/2027 | 131.9 | | | 131.9 | | 131.9 |
| 1044 | 8/1/2017 | 9/30/2027 | _ | 41.11 | _ | 41.11 | | 41.11 |
| 1058 | 10/1/2017 | 9/30/2027 | 7.45 | | | 7.45 | | 7.45 |
| 1059 | 10/1/2017 | 9/30/2027 | 5.04 | | | 5.04 | | 5.04 |
| GRAND TOTAL | | | 870.61 | 73.81 | 134.5 | 1,078.92 | | 1,078.92 |

CREP CONTRACTS IN NORTH PLATTE NATURAL RESOURCES DISTRICT

| WATER USE CONTRACT | | MINACIOIN | GROUND- WATER ONLY | SURFACE WATER ONLY | COMINGLED | TOTAL IRRIGATED | TOTAL NON- IRRIGATED | TOTAL |
|-----------------------|------------|-----------|--------------------------|--------------------------|-----------|--------------------|----------------------------|-------|
| NUMBER | START DATE | END DATE | ACRES | ACRES | ACRES | ACRES | ACRES | ACRES |
| 41 | 10/1/2005 | 9/30/2020 | | 14.8 | | 14.8 | 2.1 | 16.9 |
| 42 | 10/1/2005 | 9/30/2020 | | 48.6 | | 48.6 | | 48.6 |
| 44 | 7/1/2005 | 9/30/2020 | | 4.6 | | 4.6 | | 4.6 |
| 46 | 7/1/2005 | 9/30/2019 | | 11.4 | | 11.4 | | 11.4 |
| 47 | 7/1/2005 | 9/30/2019 | | 58 | | 58 | | 58 |
| 48 | 10/1/2005 | 9/30/2020 | | 27.4 | | 27.4 | 3.2 | 30.6 |
| 49 | 1/1/2006 | 9/30/2020 | | 29.52 | | 29.52 | | 29.52 |
| 51 | 11/1/2005 | 9/30/2020 | | 8.3 | | 8.3 | | 8.3 |
| 52 | 10/1/2005 | 9/30/2020 | | 26.5 | | 26.5 | | 26.5 |
| 56 | 10/1/2005 | 9/30/2020 | | 29.1 | | 29.1 | | 29.1 |
| 80 | 2/1/2006 | 9/30/2020 | 5 | | 27 | 32 | | 32 |
| 109 | 10/1/2005 | 9/30/2020 | | | 54 | 54 | | 54 |
| 111 | 10/1/2005 | 9/30/2020 | 39.3 | 70.5 | | 109.8 | | 109.8 |
| 114 | 10/1/2005 | 9/30/2020 | | 22.2 | | 22.2 | | 22.2 |
| 115 | 10/1/2005 | 9/30/2020 | | 103.4 | | 103.4 | | 103.4 |
| 117 | 10/1/2005 | 9/30/2020 | | 50.4 | | 50.4 | | 50.4 |
| 126 | 1/1/2006 | 9/30/2020 | 147.7 | | | 147.7 | | 147.7 |
| 127 | 10/1/2006 | 9/30/2020 | 2 | 264.8 | 10.5 | 277.3 | | 277.3 |
| 150 | 10/1/2005 | 9/30/2020 | | 132.5 | | 132.5 | | 132.5 |
| 151 | 8/1/2005 | 9/30/2019 | | 71.4 | | 71.4 | | 71.4 |
| 154 | 10/1/2005 | 9/30/2019 | | 17.6 | | 17.6 | | 17.6 |
| 157 | 10/1/2005 | 9/30/2020 | | 39.12 | | 39.12 | | 39.12 |
| 158 | 10/1/2005 | 9/30/2020 | | 125.9 | | 125.9 | | 125.9 |
| 159 | 10/1/2005 | 9/30/2020 | | 8.5 | | 8.5 | | 8.5 |
| 160 | 10/1/2005 | 9/30/2020 | | 20.2 | | 20.2 | | 20.2 |
| 161 | 10/1/2005 | 9/30/2020 | | 141.5 | | 141.5 | | 141.5 |
| 162 | 10/1/2005 | 9/30/2020 | | 18.4 | | 18.4 | | 18.4 |
| 163 | 10/1/2005 | 9/30/2020 | | 6 | | 6 | | 6 |
| 164 | 10/1/2005 | 9/30/2020 | | 18.6 | | 18.6 | | 18.6 |
| 167 | 10/1/2005 | 9/30/2020 | | 39.5 | | 39.5 | | 39.5 |
| 168 | 10/1/2005 | 9/30/2020 | | 30.9 | | 30.9 | | 30.9 |
| 169 | 1/1/2006 | 9/30/2020 | | 123.6 | | 123.6 | | 123.6 |
| 194 | 8/1/2005 | 9/30/2019 | | 24.2 | | 24.2 | | 24.2 |
| 195 | 10/1/2005 | 9/30/2020 | | 24.1 | | 24.1 | | 24.1 |
| 196 | 10/1/2005 | 9/30/2020 | | 86.6 | | 86.6 | | 86.6 |
| 197 | 10/1/2005 | 9/30/2020 | | 158.2 | _ | 158.2 | | 158.2 |

CREP CONTRACTS IN NORTH PLATTE NATURAL RESOURCES DISTRICT

| | OKEI OC | MIRACISIN | | | TORAL REG | OOKOLO DI | | |
|---------------------------------|------------|-----------|-----------------------------------|-----------------------------------|-----------------|-----------------------------|-------------------------------------|----------------|
| WATER USE CONTRACT NUMBER | START DATE | END DATE | GROUND- WATER ONLY ACRES | SURFACE WATER ONLY ACRES | COMINGLED ACRES | TOTAL IRRIGATED ACRES | TOTAL NON- IRRIGATED ACRES | TOTAL ACRES |
| 200 | 10/1/2005 | 9/30/2020 | | 69.6 | | 69.6 | | 69.6 |
| 201 | 10/1/2005 | 9/30/2020 | | 103.6 | | 103.6 | | 103.6 |
| 204 | 10/1/2005 | 9/30/2020 | | 40.06 | | 40.06 | | 40.06 |
| 205 | 10/1/2005 | 9/30/2020 | | 13.6 | | 13.6 | | 13.6 |
| 213 | 10/1/2005 | 9/30/2020 | | 7.7 | | 7.7 | | 7.7 |
| 214 | 10/1/2005 | 9/30/2020 | | 198.6 | | 198.6 | | 198.6 |
| 215 | 10/1/2005 | 9/30/2020 | | | 74.7 | 74.7 | | 74.7 |
| 216 | 10/1/2005 | 9/30/2020 | | 64.9 | | 64.9 | | 64.9 |
| 218 | 10/1/2005 | 9/30/2020 | | 65.3 | | 65.3 | | 65.3 |
| 260 | 9/1/2005 | 9/30/2019 | 75.5 | | | 75.5 | 0 | 75.5 |
| 297 | 10/1/2005 | 9/30/2020 | 390.6 | | | 390.6 | | 390.6 |
| 300 | 9/1/2005 | 9/30/2019 | 13.8 | | | 13.8 | | 13.8 |
| 301 | 8/1/2005 | 9/30/2019 | | 25.4 | | 25.4 | | 25.4 |
| 303 | 1/1/2006 | 9/30/2020 | 118.6 | | | 118.6 | | 118.6 |
| 320 | 10/1/2005 | 9/30/2020 | | 8 | | 8 | | 8 |
| 372 | 10/1/2005 | 9/30/2020 | | 56.9 | | 56.9 | | 56.9 |
| 373 | 10/1/2005 | 1/30/2020 | | 37.7 | | 37.7 | | 37.7 |
| 374 | 10/1/2005 | 9/30/2020 | | 18.9 | | 18.9 | | 18.9 |
| 526 | 10/1/2005 | 9/30/2020 | 84.9 | | | 84.9 | | 84.9 |
| 566 | 10/1/2005 | 9/30/2020 | 35.2 | | 63.6 | 98.8 | | 98.8 |
| 656 | 12/1/2005 | 9/30/2020 | 126.3 | | | 126.3 | | 126.3 |
| 701 | 4/1/2008 | 9/30/2022 | | | 23.1 | 23.1 | | 23.1 |
| 702 | 4/1/2008 | 9/30/2022 | | 22.5 | | 22.5 | | 22.5 |
| 706 | 4/1/2008 | 9/30/2022 | | 106.8 | | 106.8 | | 106.8 |
| 713 | 10/1/2008 | 9/30/2023 | | 36.6 | | 36.6 | | 36.6 |
| 714 | 10/1/2008 | 9/30/2018 | | 140.3 | | 140.3 | | 140.3 |
| 791 | 3/1/2007 | 9/30/2021 | 73 | | | 73 | | 73 |
| 921 | 7/1/2008 | 9/30/2020 | | 11.5 | | 11.5 | | 11.5 |
| 923 | 10/1/2008 | 9/30/2018 | | 10.2 | | 10.2 | | 10.2 |
| 925 | 2/1/2009 | 9/30/2023 | | 10 | | 10 | | 10 |
| 926 | 2/1/2009 | 9/30/2023 | | 3.7 | | 3.7 | | 3.7 |
| 928 | 10/1/2009 | 9/30/2024 | | 54.7 | | 54.7 | | 54.7 |
| 929 | 10/1/2009 | 9/30/2024 | | 27.2 | | 27.2 | | 27.2 |
| 932 | 10/1/2009 | 9/30/2024 | 78.8 | | | 78.8 | | 78.8 |
| 935 | 4/1/2010 | 9/30/2024 | 77.1 | | | 77.1 | 0 | 77.1 |
| 941 | 6/1/2011 | 9/30/2025 | | 17.4 | | 17.4 | | 17.4 |
| 942 | 10/1/2011 | 9/30/2026 | | 35.3 | | 35.3 | | 35.3 |

CREP CONTRACTS IN NORTH PLATTE NATURAL RESOURCES DISTRICT

| WATER USE | | | GROUND- WATER | SURFACE WATER | | TOTAL | TOTAL NON- | |
|----------------|------------|-----------|------------------|------------------|--------------------|-----------|---------------|----------------|
| CONTRACT | CTART RATE | FNDDATE | ONLY | ONLY | COMINGLED ACRES | IRRIGATED | IRRIGATED | TOTAL ACRES |
| NUMBER 946 | 10/1/2013 | 9/30/2027 | 130.1 | ACRES | ACKES | 130.1 | ACRES | 130.1 |
| 947 | 10/1/2013 | 9/30/2027 | 128.5 | | | 128.5 | 9.2 | 137.7 |
| 948 | 10/1/2013 | 9/30/2027 | 120.0 | 5.4 | | 5.4 | 9.2 | 5.4 |
| 949 | 10/1/2013 | 9/30/2023 | | 4.6 | | 4.6 | | 4.6 |
| 950 | 10/1/2013 | 9/30/2028 | | 2.8 | | 2.8 | | 2.8 |
| | | | | 2.0 | | | | |
| 951 | 10/1/2013 | 9/30/2028 | | | 22 | 22 | | 22 |
| 953 | 10/1/2014 | 9/30/2024 | | 11.01 | | 11.01 | | 11.01 |
| 954 | 10/1/2015 | 9/30/2030 | | 22.71 | | 22.71 | | 22.71 |
| 955 | 2/1/2016 | 9/30/2030 | | 9.59 | | 9.59 | | 9.59 |
| 957 | 10/1/2016 | 9/30/2031 | | 28 | | 28 | 0 | 28 |
| 958 | 10/1/2016 | 9/30/2026 | | 13.35 | | 13.35 | 0 | 13.35 |
| 961 | 10/1/2016 | 9/30/2031 | 40.68 | | | 40.68 | 0 | 40.68 |
| 963 | 10/1/2016 | 9/30/2030 | 16.12 | | | 16.12 | 0 | 16.12 |
| 966 | 10/1/2016 | 9/30/2028 | 133.2 | | | 133.2 | 4.6 | 137.8 |
| 968 | 10/1/2016 | 9/30/2026 | 232.22 | | | 232.22 | 0 | 232.22 |
| 987 | 10/1/2016 | 9/30/2026 | 124.01 | | | 124.01 | 0 | 124.01 |
| 1031 | 10/1/2016 | 9/30/2031 | | 58.91 | | 58.91 | | 58.91 |
| 1046 | 5/1/2017 | 9/30/2031 | 5.9 | | | 5.9 | 0 | 5.9 |
| 1047 | 10/1/2017 | 9/30/2032 | | 7.5 | | 7.5 | | 7.5 |
| 1054 | 10/1/2017 | 9/30/2032 | 16.21 | | | 16.21 | | 16.21 |
| 1066 | 11/1/2017 | 9/30/2032 | | 7.51 | | 7.51 | | 7.51 |
| 1068 | 3/1/2018 | 9/30/2032 | | 70.06 | | 70.06 | | 70.06 |
| 1070 | 4/1/2018 | 9/30/2032 | | 38.99 | | 38.99 | | 38.99 |
| 1075 | 5/1/2018 | 9/30/2028 | | 35.18 | | 35.18 | | 35.18 |
| GRAND TOTAL | | | 2,094.74 | 3,358.41 | 274.9 | 5,728.05 | 19.1 | 5,747.15 |

CREP CONTRACTS IN SOUTH PLATTE NATURAL RESOURCES DISTRICT

| WATER USE CONTRACT NUMBER | START DATE | END DATE | GROUND- WATER ONLY ACRES | SURFACE WATER ONLY ACRES | COMINGLED ACRES | TOTAL IRRIGATED ACRES | TOTAL NON- IRRIGATED ACRES | TOTAL ACRES |
|---------------------------------|---------------|-----------|-----------------------------------|-----------------------------------|-----------------|-----------------------------|-------------------------------------|----------------|
| 1042 | 5/1/2017 | 9/30/2031 | 15.8 | | | 15.8 | | 15.8 |
| 1048 | 10/1/2017 | 9/30/2032 | 126.5 | | | 126.5 | 30.23 | 156.73 |
| GRAND TOTAL | | | 142.3 | | | 142.3 | 30.23 | 172.53 |

CREP CONTRACTS IN TWIN PLATTE NATURAL RESOURCES DISTRICT

| WATER USE CONTRACT NUMBER | START DATE | END DATE | GROUND- WATER ONLY ACRES | SURFACE WATER ONLY ACRES | COMINGLED ACRES | TOTAL IRRIGATED ACRES | TOTAL NON- IRRIGATED ACRES | TOTAL ACRES |
|---------------------------------|---------------|-----------|-----------------------------------|-----------------------------------|-----------------|-----------------------------|-------------------------------------|----------------|
| 375 | 10/1/2005 | 9/30/2020 | | 42 | | 42 | | 42 |
| 397 | 8/1/2005 | 9/30/2019 | | 58.8 | | 58.8 | | 58.8 |
| 398 | 3/1/2006 | 9/30/2020 | | 14 | | 14 | | 14 |
| 408 | 11/1/2005 | 9/30/2020 | | 0.7 | 43 | 43.7 | | 43.7 |
| 537 | 1/1/2006 | 9/30/2020 | | | 74.4 | 74.4 | | 74.4 |
| 657 | 2/1/2006 | 9/30/2020 | | 43.3 | | 43.3 | | 43.3 |
| 662 | 11/1/2006 | 9/30/2021 | | | 61.9 | 61.9 | | 61.9 |
| 736 | 7/1/2006 | 9/30/2020 | | | 9.3 | 9.3 | | 9.3 |
| 789 | 1/1/2007 | 9/30/2021 | | 23.1 | | 23.1 | | 23.1 |
| 939 | 2/1/2011 | 9/30/2021 | | 62.73 | 137.97 | 200.7 | 0 | 200.7 |
| 943 | 2/1/2012 | 9/30/2022 | 40.8 | | | 40.8 | 0.7 | 41.5 |
| 952 | 10/1/2013 | 9/30/2023 | 14.6 | | | 14.6 | 0 | 14.6 |
| 969 | 10/1/2016 | 9/30/2026 | 138.65 | | | 138.65 | 0 | 138.65 |
| 970 | 10/1/2016 | 9/30/2026 | 88.29 | | | 88.29 | 0 | 88.29 |
| 1069 | 5/1/2018 | 9/30/2028 | 74.94 | | | 74.94 | | 74.94 |
| GRAND TOTAL | | | 357.28 | 244.63 | 326.57 | 928.48 | 0.7 | 929.18 |

CREP CONTRACTS IN TRI-BASIN (PLATTE) NATURAL RESOURCES DISTRICT

| WATER USE CONTRACT NUMBER | START DATE | END DATE | GROUND- WATER ONLY ACRES | SURFACE WATER ONLY ACRES | COMINGLED ACRES | TOTAL IRRIGATED ACRES | TOTAL NON- IRRIGATED ACRES | TOTAL ACRES | |
|---------------------------------|---------------|-----------|-----------------------------------|--------------------------------|-----------------|-----------------------------|-------------------------------------|----------------|-----|
| 931 | 11/1/2009 | 9/30/2020 | 2.6 | | | 2.6 | | | 2.6 |
| GRAND TOTAL | | | 2.6 | | | 2.6 | | | 2.6 |

NATURAL RESOURCES DISTRICTS IN REPUBLICAN BASIN

| WATER USE CONTRACT NUMBER | START DATE | END DATE | GROUND- WATER ONLY ACRES | SURFACE WATER ONLY ACRES | COMINGLED ACRES | TOTAL IRRIGATED ACRES | TOTAL NON- IRRIGATED ACRES | TOTAL ACRES |
|---------------------------------|------------|-----------|-----------------------------------|-----------------------------------|--------------------|-----------------------------|-------------------------------------|----------------|
| 20 | 11/1/2005 | 9/30/2020 | 68.1 | | | 68.1 | 13.1 | 81.2 |
| 21 | 11/1/2005 | 9/30/2020 | 74.4 | | | 74.4 | 0 | 74.4 |
| 22 | 11/1/2005 | 9/30/2020 | 73.9 | | | 73.9 | 0 | 73.9 |
| 23 | 11/1/2005 | 9/30/2020 | 206.4 | | | 206.4 | 14.6 | 221 |
| 25 | 10/1/2005 | 9/30/2020 | 93.9 | | | 93.9 | | 93.9 |
| 27 | 10/1/2005 | 9/30/2020 | 172.3 | | | 172.3 | 13.7 | 186 |
| 29 | 1/1/2006 | 9/30/2020 | | | 85.7 | 85.7 | | 85.7 |
| 30 | 10/1/2005 | 9/30/2020 | 109 | | | 109 | | 109 |
| 31 | 1/1/2006 | 9/30/2020 | | 77 | | 77 | | 77 |
| 58 | 10/1/2005 | 9/30/2020 | 29.4 | | | 29.4 | | 29.4 |
| 59 | 11/1/2005 | 9/30/2020 | 31.5 | | | 31.5 | | 31.5 |
| 60 | 11/1/2005 | 9/30/2020 | | 251.5 | | 251.5 | | 251.5 |
| 61 | 10/1/2005 | 9/30/2020 | 15.9 | | | 15.9 | | 15.9 |
| 62 | 11/1/2005 | 9/30/2020 | 124.5 | | | 124.5 | | 124.5 |
| 63 | 10/1/2005 | 9/30/2020 | 164.3 | | | 164.3 | 12.9 | 177.2 |
| 69 | 6/1/2005 | 9/30/2019 | 156 | | | 156 | 10.5 | 166.5 |
| 70 | 6/1/2005 | 9/30/2019 | 9.2 | | | 9.2 | | 9.2 |
| 74 | 10/1/2005 | 9/30/2020 | 89.4 | | | 89.4 | | 89.4 |
| 76 | 11/1/2005 | 9/30/2020 | 64.4 | | | 64.4 | | 64.4 |
| 85 | 11/1/2005 | 9/30/2020 | 61.5 | | | 61.5 | | 61.5 |
| 101 | 12/1/2005 | 9/30/2020 | 5.7 | | 47 | 52.7 | 6.2 | 58.9 |
| 102 | 11/1/2005 | 9/30/2020 | 56.4 | | | 56.4 | 13.6 | 70 |
| 103 | 11/1/2005 | 9/30/2020 | 57.5 | | | 57.5 | 12.3 | 69.8 |
| 104 | 11/1/2005 | 9/30/2020 | 130.6 | | | 130.6 | 26.5 | 157.1 |
| 106 | 12/1/2005 | 9/30/2020 | 1.4 | | 4.8 | 6.2 | | 6.2 |
| 220 | 11/1/2005 | 9/20/2020 | 21.1 | | | 21.1 | | 21.1 |
| 221 | 11/1/2005 | 9/30/2020 | 28 | | | 28 | | 28 |
| 222 | 11/1/2005 | 9/30/2020 | 137 | | | 137 | | 137 |
| 223 | 10/1/2005 | 9/30/2020 | 95.7 | | | 95.7 | | 95.7 |
| 224 | 10/1/2005 | 9/30/2020 | 169 | | | 169 | 19.1 | 188.1 |
| 256 | 1/1/2006 | 9/30/2020 | 1.6 | | 41.7 | 43.3 | | 43.3 |
| 257 | 11/1/2005 | 9/30/2020 | 7.6 | | | 7.6 | | 7.6 |
| 258 | 10/1/2005 | 9/30/2020 | 7 | | | 7 | | 7 |
| 281 | 11/1/2005 | 9/30/2020 | | 44.4 | | 44.4 | | 44.4 |
| 282 | 1/1/2006 | 9/30/2020 | 1.5 | | 22.6 | 24.1 | | 24.1 |

| | CONTIN | CISIN LOV | GROUND- | SURFACE | | | TOTAL | |
|-----------------------|------------|-----------|---------|---------------|-----------|--------------------|-------------------|-------|
| WATER USE CONTRACT | | | WATER | WATER ONLY | COMINGLED | TOTAL IRRIGATED | NON- IRRIGATED | TOTAL |
| NUMBER | START DATE | END DATE | ACRES | ACRES | ACRES | ACRES | ACRES | ACRES |
| 283 | 1/1/2006 | 9/30/2020 | | | 37.5 | 37.5 | | 37.5 |
| 284 | 1/1/2006 | 9/30/2020 | 3.5 | | 58.1 | 61.6 | | 61.6 |
| 285 | 2/1/2006 | 9/30/2020 | | | 4.8 | 4.8 | | 4.8 |
| 288 | 9/1/2005 | 9/20/2019 | | 14.9 | | 14.9 | | 14.9 |
| 298 | 11/1/2005 | 9/30/2020 | 43.9 | | | 43.9 | | 43.9 |
| 299 | 11/1/2005 | 9/30/2020 | 18.9 | | | 18.9 | | 18.9 |
| 316 | 10/1/2005 | 9/30/2020 | 60.7 | | 18.6 | 79.3 | 10 | 89.3 |
| 317 | 11/1/2005 | 9/30/2020 | 23.4 | | 125 | 148.4 | | 148.4 |
| 318 | 1/1/2006 | 9/30/2020 | 4.5 | | 173 | 177.5 | | 177.5 |
| 319 | 11/1/2005 | 9/30/2020 | 15.9 | | | 15.9 | | 15.9 |
| 326 | 11/1/2005 | 9/30/2020 | 128 | | | 128 | 15 | 143 |
| 385 | 12/1/2005 | 9/30/2020 | | 134.9 | | 134.9 | | 134.9 |
| 410 | 11/1/2005 | 9/30/2019 | 112.8 | | | 112.8 | | 112.8 |
| 411 | 12/1/2005 | 9/30/2020 | 46.4 | | | 46.4 | | 46.4 |
| 429 | 11/1/2005 | 9/30/2020 | 60.5 | | | 60.5 | 20.6 | 81.1 |
| 430 | 11/1/2005 | 9/30/2020 | 52.5 | | | 52.5 | | 52.5 |
| 431 | 11/1/2005 | 9/30/2020 | 109.3 | | | 109.3 | | 109.3 |
| 432 | 11/1/2005 | 9/30/2020 | 96.7 | | | 96.7 | 15.6 | 112.3 |
| 433 | 11/1/2005 | 9/30/2020 | 66.7 | | | 66.7 | 2.7 | 69.4 |
| 448 | 12/1/2005 | 9/30/2020 | | 29.7 | | 29.7 | | 29.7 |
| 449 | 12/1/2005 | 9/30/2020 | | 48.1 | | 48.1 | | 48.1 |
| 530 | 10/1/2005 | 9/30/2020 | 133.6 | | | 133.6 | 16.7 | 150.3 |
| 548 | 10/1/2005 | 9/30/2020 | 126.9 | | | 126.9 | | 126.9 |
| 562 | 11/1/2005 | 9/30/2020 | 167.2 | | | 167.2 | | 167.2 |
| 568 | 10/1/2005 | 9/30/2020 | 78.5 | | | 78.5 | | 78.5 |
| 569 | 11/1/2005 | 9/30/2020 | 94.3 | | | 94.3 | | 94.3 |
| 583 | 11/1/2005 | 9/30/2020 | 95.3 | | | 95.3 | | 95.3 |
| 590 | 11/1/2005 | 9/30/2020 | 28.6 | | | 28.6 | | 28.6 |
| 607 | 1/1/2006 | 9/30/2020 | 82.5 | | | 82.5 | | 82.5 |
| 608 | 1/1/2006 | 9/30/2020 | | 28 | | 28 | | 28 |
| 619 | 11/1/2005 | 9/30/2019 | 20.8 | | | 20.8 | | 20.8 |
| 623 | 2/1/2006 | 10/1/2020 | 98.8 | 41 | 16.2 | 156 | 2.2 | 158.2 |
| 627 | 2/1/2006 | 10/1/2020 | | 47 | | 47 | | 47 |
| 631 | 12/1/2005 | 9/30/2020 | 125.1 | | | 125.1 | | 125.1 |
| 632 | 12/1/2005 | 9/30/2020 | 120.7 | | | 120.7 | | 120.7 |
| 658 | 12/1/2005 | 9/30/2020 | 121.4 | | | 121.4 | 27.1 | 148.5 |
| 679 | 2/1/2006 | 9/30/2020 | 180 | | | 180 | 19.3 | 199.3 |

| WATER USE CONTRACT NUMBER | START DATE | END DATE | GROUND- WATER ONLY ACRES | SURFACE WATER ONLY ACRES | COMINGLED ACRES | TOTAL IRRIGATED ACRES | TOTAL NON- IRRIGATED ACRES | TOTAL ACRES |
|---------------------------------|------------|-----------|-----------------------------------|-----------------------------------|-----------------|-----------------------------|-------------------------------------|----------------|
| 699 | 3/1/2006 | 9/30/2020 | 23.2 | | | 23.2 | | 23.2 |
| 718 | 4/1/2006 | 9/30/2020 | 63.9 | | | 63.9 | | 63.9 |
| 743 | 10/1/2006 | 9/30/2021 | | 9.4 | | 9.4 | | 9.4 |
| 785 | 10/1/2006 | 10/1/2021 | | 11 | | 11 | | 11 |
| 792 | 2/1/2007 | 9/30/2021 | 2.3 | | 3.7 | 6 | | 6 |
| 801 | 10/1/2006 | 9/30/2021 | 20.9 | | | 20.9 | | 20.9 |
| 917 | 6/1/2008 | 9/30/2022 | 108.3 | | | 108.3 | | 108.3 |
| 956 | 6/1/2016 | 9/30/2026 | | 42.2 | | 42.2 | | 42.2 |
| 962 | 10/1/2016 | 9/30/2026 | 3.6 | | 126.76 | 130.36 | 0 | 130.36 |
| 964 | 10/1/2016 | 9/30/2026 | 34.77 | | | 34.77 | 0 | 34.77 |
| 1008 | 12/1/2016 | 9/30/2027 | 135.8 | | | 135.8 | 23.75 | 159.55 |
| 1009 | 12/1/2016 | 9/30/2027 | 118.17 | | | 118.17 | 18.41 | 136.58 |
| 1014 | 10/1/2016 | 9/30/2026 | 5.2 | | | 5.2 | 0 | 5.2 |
| 1015 | 10/1/2016 | 9/30/2026 | 22.29 | | | 22.29 | 0 | 22.29 |
| 1018 | 10/1/2016 | 9/30/2026 | | 23.61 | | 23.61 | 0 | 23.61 |
| 1028 | 10/1/2016 | 9/30/2026 | | 71.84 | | 71.84 | 0 | 71.84 |
| 1032 | 2/11/2017 | 9/30/2028 | 45.89 | | | 45.89 | 0 | 45.89 |
| 1041 | 4/1/2017 | 9/30/2031 | 237.3 | | | 237.3 | 38.97 | 276.27 |
| 1049 | 10/1/2017 | 9/30/2027 | 134.1 | | | 134.1 | 12.83 | 146.93 |
| 1051 | 9/1/2017 | 9/30/2027 | 7.62 | | | 7.62 | 0 | 7.62 |
| 1053 | 10/1/2017 | 9/30/2032 | 46.4 | | | 46.4 | 12.13 | 58.53 |
| 1055 | 10/1/2017 | 9/30/2032 | | 37.74 | | 37.74 | | 37.74 |
| 1063 | 10/1/2017 | 9/30/2027 | 104.88 | | | 104.88 | | 104.88 |
| 1064 | 10/1/2017 | 9/30/2027 | 127.4 | | | 127.4 | 19.75 | 147.15 |
| 1073 | 5/1/2018 | 9/30/2032 | | 7.4 | | 7.4 | | 7.4 |
| 1074 | 5/1/2018 | 9/30/2032 | | 21.7 | | 21.7 | | 21.7 |
| Grand Total | | | 5,823.62 | 941.39 | 765.46 | 7,530.47 | 397.54 | 7,928.01 |

| WATER USE CONTRACT NUMBER | START DATE | END DATE | GROUND- WATER ONLY ACRES | SURFACE WATER ONLY ACRES | COMINGLED ACRES | TOTAL IRRIGATED ACRES | TOTAL NON- IRRIGATED ACRES | TOTAL ACRES |
|---------------------------------|------------|-----------|-----------------------------------|-----------------------------------|-----------------|-----------------------------|-------------------------------------|----------------|
| 230 | 1/1/2006 | 9/30/2020 | | | 134.9 | 134.9 | | 134.9 |
| 232 | 1/1/2006 | 9/30/2020 | | 56 | | 56 | | 56 |
| 234 | 11/1/2005 | 9/30/2020 | | 181.4 | | 181.4 | | 181.4 |
| 235 | 12/1/2005 | 9/30/2020 | 46.1 | | | 46.1 | | 46.1 |
| 242 | 10/1/2005 | 9/30/2020 | | 26.6 | | 26.6 | | 26.6 |
| 243 | 10/1/2005 | 9/30/2020 | | 37.9 | | 37.9 | | 37.9 |
| 248 | 11/1/2005 | 9/30/2020 | 73.8 | 10.1 | 49.9 | 133.8 | 6.9 | 140.7 |
| 249 | 11/1/2005 | 9/30/2020 | | 22.9 | | 22.9 | | 22.9 |
| 253 | 10/1/2005 | 9/30/2020 | | | 24 | 24 | | 24 |
| 267 | 12/1/2005 | 9/30/2020 | 224.7 | | | 224.7 | | 224.7 |
| 269 | 6/1/2005 | 9/30/2019 | 67.6 | | | 67.6 | | 67.6 |
| 271 | 8/1/2005 | 9/30/2019 | 20 | | | 20 | | 20 |
| 273 | 12/1/2005 | 9/30/2020 | 135.4 | | | 135.4 | | 135.4 |
| 275 | 6/1/2005 | 9/30/2019 | 24.7 | | | 24.7 | | 24.7 |
| 276 | 11/1/2005 | 9/30/2020 | 181 | | | 181 | | 181 |
| 277 | 6/1/2005 | 9/30/2019 | 65.5 | | | 65.5 | | 65.5 |
| 278 | 6/1/2005 | 9/30/2019 | 78.3 | | | 78.3 | | 78.3 |
| 279 | 11/1/2005 | 9/30/2020 | 140.3 | | | 140.3 | 32.3 | 172.6 |
| 308 | 12/1/2005 | 9/30/2020 | 82.2 | | | 82.2 | | 82.2 |
| 334 | 11/1/2005 | 9/30/2020 | | 40.5 | 21 | 61.5 | | 61.5 |
| 335 | 7/1/2005 | 9/30/2019 | 110.8 | | | 110.8 | | 110.8 |
| 336 | 6/1/2005 | 9/30/2019 | 85.9 | | | 85.9 | | 85.9 |
| 338 | 1/1/2006 | 9/30/2020 | | 37.8 | | 37.8 | | 37.8 |
| 339 | 1/1/2006 | 9/30/2020 | | 97 | | 97 | 6 | 103 |
| 341 | 11/1/2005 | 9/30/2020 | | 222.5 | | 222.5 | | 222.5 |
| 342 | 3/1/2006 | 9/30/2020 | 106.7 | | | 106.7 | | 106.7 |
| 343 | 7/1/2005 | 9/30/2019 | 260.6 | | | 260.6 | | 260.6 |
| 347 | 1/1/2006 | 9/30/2020 | 41.6 | | 20 | 61.6 | | 61.6 |
| 348 | 1/1/2006 | 9/30/2020 | 104.3 | | | 104.3 | | 104.3 |
| 349 | 11/1/2005 | 9/30/2020 | 25.13 | 22.57 | | 47.7 | | 47.7 |
| 351 | 11/1/2005 | 9/30/2020 | | | 144.3 | 144.3 | | 144.3 |
| 352 | 1/1/2006 | 9/30/2020 | | 25.4 | 154.7 | 180.1 | | 180.1 |
| 353 | 1/1/2006 | 9/30/2020 | | | 62.5 | 62.5 | | 62.5 |
| 354 | 1/1/2006 | 9/30/2020 | | 2.8 | 59.3 | 62.1 | | 62.1 |
| 355 | 1/1/2006 | 9/30/2020 | | | 177.1 | 177.1 | | 177.1 |

| WATER USE CONTRACT NUMBER | START DATE | END DATE | GROUND- WATER ONLY ACRES | SURFACE WATER ONLY ACRES | COMINGLED ACRES | TOTAL IRRIGATED ACRES | TOTAL NON- IRRIGATED ACRES | TOTAL ACRES |
|---------------------------------|------------|-----------|-----------------------------------|-----------------------------------|-----------------|-----------------------------|-------------------------------------|----------------|
| 356 | 1/1/2006 | 9/30/2020 | | 67.7 | | 67.7 | | 67.7 |
| 364 | 11/1/2005 | 9/30/2020 | 1.52 | | 100.88 | 102.4 | | 102.4 |
| 365 | 1/1/2006 | 9/30/2020 | | 221.7 | | 221.7 | | 221.7 |
| 366 | 11/1/2005 | 9/30/2020 | 44.7 | | | 44.7 | | 44.7 |
| 367 | 1/1/2006 | 9/30/2020 | 16.2 | | 73.2 | 89.4 | | 89.4 |
| 368 | 1/1/2006 | 9/30/2020 | 255 | | | 255 | | 255 |
| 370 | 1/1/2006 | 9/30/2020 | | 127.8 | | 127.8 | 18.5 | 146.3 |
| 379 | 1/1/2006 | 9/30/2020 | | | 22.3 | 22.3 | | 22.3 |
| 380 | 11/1/2005 | 9/30/2020 | 91.4 | | | 91.4 | | 91.4 |
| 382 | 1/1/2006 | 9/30/2020 | | 53.9 | | 53.9 | | 53.9 |
| 384 | 12/1/2005 | 9/30/2020 | | | 56.8 | 56.8 | | 56.8 |
| 395 | 6/1/2005 | 9/30/2019 | 54.3 | | | 54.3 | | 54.3 |
| 402 | 11/1/2005 | 9/30/2020 | 49.7 | | | 49.7 | | 49.7 |
| 409 | 12/1/2005 | 9/30/2020 | 315.6 | | | 315.6 | 25.1 | 340.7 |
| 427 | 1/1/2006 | 9/30/2020 | 93 | | | 93 | | 93 |
| 437 | 2/1/2006 | 9/30/2020 | 5.4 | | 60.1 | 65.5 | | 65.5 |
| 441 | 12/1/2005 | 9/30/2020 | 205.8 | | | 205.8 | 28.8 | 234.6 |
| 442 | 12/1/2005 | 9/30/2020 | 208.9 | | | 208.9 | | 208.9 |
| 444 | 1/1/2006 | 9/30/2020 | 99.5 | | 26 | 125.5 | | 125.5 |
| 447 | 10/1/2005 | 9/30/2020 | 92.5 | | | 92.5 | | 92.5 |
| 452 | 12/1/2005 | 9/30/2020 | 99 | | | 99 | | 99 |
| 456 | 12/1/2005 | 9/30/2020 | | 15 | | 15 | | 15 |
| 457 | 1/1/2006 | 9/30/2020 | 5.8 | 18.4 | 158 | 182.2 | 12.4 | 194.6 |
| 458 | 11/1/2005 | 9/30/2020 | | 48.4 | | 48.4 | | 48.4 |
| 459 | 12/1/2005 | 9/30/2020 | | | 137.6 | 137.6 | 9.6 | 147.2 |
| 461 | 11/1/2005 | 9/30/2020 | 173.8 | | | 173.8 | 55.3 | 229.1 |
| 462 | 11/1/2005 | 9/30/2020 | 3.1 | | 121.6 | 124.7 | | 124.7 |
| 463 | 1/1/2006 | 9/30/2020 | 20.3 | | | 20.3 | | 20.3 |
| 488 | 10/1/2005 | 9/30/2020 | | | 71.2 | 71.2 | | 71.2 |
| 535 | 12/1/2005 | 9/30/2020 | | 108 | | 108 | | 108 |
| 563 | 10/1/2005 | 9/30/2020 | | | 120.1 | 120.1 | | 120.1 |
| 571 | 1/1/2006 | 9/30/2020 | | 151.9 | | 151.9 | | 151.9 |
| 572 | 1/1/2006 | 9/30/2020 | | 20.7 | | 20.7 | | 20.7 |
| 593 | 1/1/2006 | 9/30/2020 | | 103.2 | | 103.2 | | 103.2 |
| 596 | 3/1/2006 | 9/30/2020 | 123.8 | | | 123.8 | 27 | 150.8 |
| 597 | 11/1/2005 | 9/30/2020 | 167 | | | 167 | | 167 |
| 598 | 1/1/2006 | 9/30/2020 | 45.6 | | | 45.6 | | 45.6 |

| WATER USE CONTRACT NUMBER | START DATE | END DATE | GROUND- WATER ONLY ACRES | SURFACE WATER ONLY ACRES | COMINGLED ACRES | TOTAL IRRIGATED ACRES | TOTAL NON- IRRIGATED ACRES | TOTAL ACRES |
|---------------------------------|------------|-----------|-----------------------------------|-----------------------------------|-----------------|-----------------------------|-------------------------------------|----------------|
| 611 | 11/1/2005 | 9/30/2020 | 116.5 | | | 116.5 | 6.9 | 123.4 |
| 630 | 1/1/2006 | 9/30/2020 | | 31.5 | | 31.5 | | 31.5 |
| 633 | 11/1/2005 | 9/30/2020 | 224.8 | | | 224.8 | | 224.8 |
| 639 | 5/1/2006 | 9/30/2020 | | 78 | | 78 | | 78 |
| 641 | 11/1/2005 | 9/30/2020 | | 110.1 | | 110.1 | | 110.1 |
| 655 | 2/1/2006 | 9/30/2020 | 209.6 | | | 209.6 | | 209.6 |
| 661 | 1/1/2006 | 9/30/2020 | 232.7 | | | 232.7 | | 232.7 |
| 671 | 1/1/2006 | 9/30/2020 | | 11.1 | 34.8 | 45.9 | | 45.9 |
| 672 | 1/1/2006 | 9/30/2020 | | | 119.9 | 119.9 | | 119.9 |
| 675 | 1/1/2006 | 9/30/2020 | 455.5 | | | 455.5 | | 455.5 |
| 681 | 1/1/2006 | 9/30/2020 | 28.1 | | | 28.1 | | 28.1 |
| 682 | 2/1/2006 | 9/30/2020 | 133.2 | | | 133.2 | 14.8 | 148 |
| 683 | 1/1/2006 | 9/30/2020 | 136.7 | | | 136.7 | 19.5 | 156.2 |
| 698 | 10/1/2006 | 9/30/2021 | 4.5 | | 80.5 | 85 | | 85 |
| 722 | 10/1/2006 | 9/30/2021 | 13.7 | | | 13.7 | | 13.7 |
| 730 | 7/1/2006 | 9/30/2020 | 47.7 | | | 47.7 | | 47.7 |
| 738 | 12/1/2006 | 9/30/2020 | | | 40.98 | 40.98 | 4.92 | 45.9 |
| 744 | 7/1/2006 | 9/30/2020 | 10.7 | | | 10.7 | | 10.7 |
| 746 | 6/1/2006 | 9/30/2020 | 13.7 | | 85.7 | 99.4 | | 99.4 |
| 751 | 10/1/2006 | 9/30/2021 | 184.7 | | | 184.7 | | 184.7 |
| 760 | 7/1/2006 | 9/30/2020 | | | 7.3 | 7.3 | | 7.3 |
| 761 | 10/1/2006 | 9/30/2021 | 70.9 | | 22.6 | 93.5 | | 93.5 |
| 762 | 7/1/2006 | 9/30/2020 | 120.9 | | | 120.9 | | 120.9 |
| 764 | 12/1/2006 | 9/30/2021 | 76.6 | | | 76.6 | | 76.6 |
| 786 | 1/1/2007 | 9/30/2021 | | | 112.7 | 112.7 | | 112.7 |
| 787 | 11/1/2006 | 9/30/2021 | 84.2 | | | 84.2 | | 84.2 |
| 813 | 1/1/2007 | 9/30/2021 | 180.8 | | | 180.8 | 0 | 180.8 |
| 814 | 11/1/2006 | 9/30/2021 | | 50.4 | | 50.4 | | 50.4 |
| 816 | 11/1/2006 | 9/30/2021 | 28 | | | 28 | | 28 |
| 818 | 12/1/2006 | 9/30/2021 | 69.2 | | | 69.2 | | 69.2 |
| 819 | 12/1/2006 | 9/30/2021 | 71.7 | | | 71.7 | | 71.7 |
| 849 | 11/1/2007 | 9/30/2018 | | 105.8 | | 105.8 | | 105.8 |
| 854 | 3/1/2007 | 9/30/2021 | 45.1 | | | 45.1 | | 45.1 |
| 856 | 4/1/2007 | 9/30/2021 | 16.4 | | 68 | 84.4 | | 84.4 |
| 857 | 12/1/2007 | 9/30/2021 | | 14.3 | | 14.3 | | 14.3 |
| 858 | 4/1/2007 | 9/30/2020 | | 9.53 | | 9.53 | 0 | 9.53 |
| 872 | 1/1/2008 | 9/30/2022 | 0.7 | | 57.3 | 58 | | 58 |

| WATER USE CONTRACT NUMBER | START DATE | END DATE | GROUND- WATER ONLY ACRES | SURFACE WATER ONLY ACRES | COMINGLED ACRES | TOTAL IRRIGATED ACRES | TOTAL NON- IRRIGATED ACRES | TOTAL ACRES |
|---------------------------------|------------|-----------|-----------------------------------|-----------------------------------|-----------------|-----------------------------|-------------------------------------|----------------|
| 873 | 1/1/2008 | 9/30/2022 | 102.2 | | | 102.2 | | 102.2 |
| 874 | 11/1/2007 | 9/30/2020 | | 40.2 | | 40.2 | | 40.2 |
| 875 | 12/1/2007 | 9/30/2022 | | 50.6 | | 50.6 | 1.6 | 52.2 |
| 877 | 10/1/2007 | 9/30/2022 | | 50.3 | | 50.3 | | 50.3 |
| 885 | 1/1/2008 | 9/30/2022 | 260.1 | | | 260.1 | 16.9 | 277 |
| 913 | 1/1/2008 | 9/30/2020 | | 11 | | 11 | | 11 |
| 927 | 1/1/2009 | 9/30/2023 | 160.2 | | | 160.2 | 1 | 161.2 |
| 934 | 5/1/2010 | 9/30/2024 | 8.2 | | | 8.2 | | 8.2 |
| 936 | 10/1/2010 | 9/30/2020 | | 2.2 | | 2.2 | 0 | 2.2 |
| 937 | 10/1/2010 | 9/30/2020 | | 1.5 | | 1.5 | | 1.5 |
| 940 | 12/1/2010 | 9/30/2025 | 60 | | | 60 | | 60 |
| 959 | 10/1/2016 | 9/30/2026 | | | 70 | 70 | 9.1 | 79.1 |
| 967 | 10/1/2016 | 9/30/2026 | 38.7 | | | 38.7 | 0 | 38.7 |
| 973 | 10/1/2016 | 9/30/2031 | 93.1 | | | 93.1 | 0 | 93.1 |
| 977 | 10/1/2016 | 9/30/2026 | | | 172.26 | 172.26 | 0 | 172.26 |
| 978 | 10/1/2016 | 9/30/2031 | 73.6 | | | 73.6 | 0 | 73.6 |
| 979 | 10/1/2016 | 9/30/2026 | 12.35 | | 150.46 | 162.81 | 0 | 162.81 |
| 980 | 10/1/2016 | 9/30/2026 | 19.27 | | | 19.27 | 0 | 19.27 |
| 981 | 10/1/2016 | 9/30/2026 | 64.15 | 27.48 | | 91.63 | 10.55 | 102.18 |
| 982 | 10/1/2016 | 9/30/2026 | 62.61 | | | 62.61 | 0 | 62.61 |
| 983 | 10/1/2016 | 9/30/2026 | | 18.48 | | 18.48 | 0 | 18.48 |
| 984 | 10/1/2016 | 9/30/2026 | | | 52.04 | 52.04 | 0 | 52.04 |
| 985 | 10/1/2016 | 9/30/2026 | 209.73 | | | 209.73 | 6.36 | 216.09 |
| 989 | 10/1/2016 | 9/30/2026 | 127.95 | | | 127.95 | 5.74 | 133.69 |
| 990 | 10/1/2016 | 9/30/2026 | | 2 | 46.58 | 48.58 | 0 | 48.58 |
| 991 | 10/1/2016 | 9/30/2026 | 115.96 | | | 115.96 | 0 | 115.96 |
| 993 | 10/1/2016 | 9/30/2026 | 65.5 | | | 65.5 | 0 | 65.5 |
| 994 | 10/1/2016 | 9/30/2026 | | 7 | | 7 | 0 | 7 |
| 995 | 10/1/2016 | 9/30/2026 | | 69.8 | | 69.8 | 2.47 | 72.27 |
| 996 | 10/1/2016 | 9/30/2026 | | 7.61 | | 7.61 | 0 | 7.61 |
| 997 | 10/1/2016 | 9/30/2026 | 17.26 | | | 17.26 | 0 | 17.26 |
| 998 | 10/1/2016 | 9/30/2026 | 47.4 | | | 47.4 | 0 | 47.4 |
| 999 | 10/1/2016 | 9/30/2026 | 79.6 | | | 79.6 | 9.91 | 89.51 |
| 1000 | 12/1/2016 | 9/30/2026 | | 53.33 | | 53.33 | 5.84 | 59.17 |
| 1001 | 10/1/2016 | 9/30/2026 | | 124.4 | | 124.4 | 31.96 | 156.36 |
| 1002 | 10/1/2016 | 9/30/2026 | | | 71.37 | 71.37 | 0 | 71.37 |
| 1005 | 10/1/2016 | 9/30/2031 | | 54.01 | | 54.01 | 0 | 54.01 |

| WATER USE CONTRACT NUMBER | START DATE | END DATE | GROUND- WATER ONLY ACRES | SURFACE WATER ONLY ACRES | COMINGLED ACRES | TOTAL IRRIGATED ACRES | TOTAL NON- IRRIGATED ACRES | TOTAL ACRES |
|---------------------------------|------------|-----------|-----------------------------------|-----------------------------------|-----------------|-----------------------------|-------------------------------------|----------------|
| 1006 | 10/1/2016 | 9/30/2026 | 30.1 | | 84.6 | 114.7 | 0 | 114.7 |
| 1007 | 10/1/2016 | 9/30/2026 | | 40.1 | | 40.1 | 0 | 40.1 |
| 1010 | 10/1/2016 | 9/30/2026 | 2.48 | | 37.6 | 40.08 | 0 | 40.08 |
| 1011 | 10/1/2016 | 9/30/2026 | 14.91 | 51.4 | 25.09 | 91.4 | 0 | 91.4 |
| 1013 | 10/1/2016 | 9/30/2026 | | 102.63 | | 102.63 | 0 | 102.63 |
| 1016 | 10/1/2016 | 9/30/2026 | 26.2 | | | 26.2 | 0 | 26.2 |
| 1020 | 10/1/2016 | 9/30/2026 | | 19.3 | 87.5 | 106.8 | 0 | 106.8 |
| 1021 | 10/1/2016 | 9/30/2026 | 58.91 | | | 58.91 | 0 | 58.91 |
| 1022 | 10/1/2016 | 9/30/2026 | 1.83 | | | 1.83 | 0 | 1.83 |
| 1025 | 10/1/2016 | 9/30/2026 | 55.2 | | | 55.2 | 0 | 55.2 |
| 1026 | 10/1/2016 | 9/30/2026 | 114.78 | | | 114.78 | 28.98 | 143.76 |
| 1029 | 10/1/2016 | 9/30/2026 | 144.31 | | | 144.31 | 13.02 | 157.33 |
| 1056 | 10/1/2017 | 9/30/2027 | | | 15.5 | 15.5 | | 15.5 |
| 1057 | 10/1/2017 | 9/30/2027 | 90 | | | 90 | | 90 |
| 1061 | 10/1/2017 | 9/30/2032 | | 125.66 | | 125.66 | | 125.66 |
| 1062 | 12/1/2017 | 9/30/2027 | 68.5 | | | 68.5 | 2.6 | 71.1 |
| 1071 | 5/1/2018 | 9/30/2032 | | 100.8 | | 100.8 | | 100.8 |
| 1072 | 5/1/2018 | 9/30/2032 | 71.96 | | | 71.96 | | 71.96 |
| GRAND TOTAL | | | 8,918.35 | 3,092.23 | 3,236.76 | 15,247.34 | 414.05 | 15,661.39 |

CREP CONTRACTS IN TRI-BASIN (REPUBLICAN) NATURAL RESOURCES DISTRICT

| WATER USE CONTRACT NUMBER | START DATE | END DATE | GROUND- WATER ONLY ACRES | SURFACE WATER ONLY ACRES | COMINGLED ACRES | TOTAL IRRIGATED ACRES | TOTAL NON- IRRIGATED ACRES | TOTAL ACRES |
|---------------------------------|---------------|-----------|-----------------------------------|-----------------------------------|-----------------|-----------------------------|-------------------------------------|----------------|
| 65 | 12/1/2005 | 9/30/2020 | 63.7 | | | 63.7 | | 63.7 |
| 67 | 11/1/2005 | 9/30/2020 | 269.4 | | | 269.4 | 10.8 | 280.2 |
| 274 | 11/1/2005 | 9/30/2020 | 258.7 | | | 258.7 | 14 | 272.7 |
| 314 | 12/1/2005 | 9/30/2020 | 96.9 | | | 96.9 | | 96.9 |
| 323 | 11/1/2005 | 9/30/2020 | 121 | | | 121 | | 121 |
| 330 | 12/1/2005 | 9/30/2020 | 9.3 | | | 9.3 | | 9.3 |
| 637 | 12/1/2005 | 9/30/2020 | 126.7 | | | 126.7 | 0 | 126.7 |
| 694 | 10/1/2006 | 9/30/2021 | 133.3 | | | 133.3 | 19.7 | 153 |
| 772 | 10/1/2006 | 9/30/2021 | 137.9 | | | 137.9 | | 137.9 |
| 839 | 2/1/2007 | 9/30/2021 | 7.3 | | | 7.3 | | 7.3 |
| 847 | 5/1/2007 | 9/30/2021 | 27.5 | | | 27.5 | | 27.5 |
| 1003 | 10/1/2016 | 9/30/2026 | 20.25 | | | 20.25 | 0 | 20.25 |
| 1004 | 10/1/2016 | 9/30/2026 | 172.2 | | | 172.2 | 5.2 | 177.4 |
| 1023 | 12/1/2016 | 9/30/2027 | 50.31 | | | 50.31 | 0 | 50.31 |
| 1024 | 10/1/2016 | 9/30/2026 | 38.48 | | | 38.48 | 0 | 38.48 |
| 1045 | 4/1/2017 | 9/30/2027 | 73.18 | | | 73.18 | 0 | 73.18 |
| 1052 | 10/1/2017 | 9/30/2027 | 79.43 | | | 79.43 | | 79.43 |
| 1060 | 10/1/2017 | 9/30/2027 | 16.62 | | | 16.62 | | 16.62 |
| 1065 | 10/1/2017 | 9/30/2027 | 61.52 | | | 61.52 | 17.86 | 79.38 |
| GRAND TOTAL | | | 1,763.69 | | | 1,763.69 | 67.56 | 1,831.25 |

| WATER USE CONTRACT NUMBER | START DATE | END DATE | GROUND- WATER ONLY ACRES | SURFACE WATER ONLY ACRES | COMINGLED ACRES | TOTAL IRRIGATED ACRES | TOTAL NON- IRRIGATED ACRES | TOTAL ACRES |
|---------------------------------|---------------|-----------|--------------------------------|-----------------------------------|-----------------|-----------------------------|-------------------------------------|----------------|
| 9 | 12/1/2005 | 9/30/2020 | 794.8 | | | 794.8 | | 794.8 |
| 10 | 6/1/2005 | 9/30/2019 | 55.4 | | | 55.4 | 3.2 | 58.6 |
| 11 | 11/1/2005 | 9/30/2020 | 136.3 | | | 136.3 | | 136.3 |
| 12 | 6/1/2005 | 9/30/2019 | 97.2 | | | 97.2 | | 97.2 |
| 13 | 6/1/2005 | 9/30/2019 | 125.9 | | | 125.9 | 8.4 | 134.3 |
| 14 | 10/1/2005 | 9/20/2020 | 123.9 | | | 123.9 | | 123.9 |
| 16 | 11/1/2005 | 9/30/2020 | 130.1 | | | 130.1 | 30 | 160.1 |
| 18 | 10/1/2005 | 9/30/2020 | 85.9 | | | 85.9 | | 85.9 |
| 34 | 10/1/2005 | 9/30/2020 | 164.7 | | | 164.7 | 33.3 | 198 |

| WATER USE CONTRACT NUMBER | START DATE | END DATE | GROUND- WATER ONLY ACRES | SURFACE WATER ONLY ACRES | COMINGLED ACRES | TOTAL IRRIGATED ACRES | TOTAL NON- IRRIGATED ACRES | TOTAL ACRES |
|---------------------------------|---------------|-----------|--------------------------------|-----------------------------------|-----------------|-----------------------------|-------------------------------------|----------------|
| 75 | 10/1/2006 | 9/30/2021 | 237.4 | | | 237.4 | 54.2 | 291.6 |
| 79 | 11/1/2005 | 9/30/2020 | 259.7 | | | 259.7 | | 259.7 |
| 86 | 10/1/2005 | 9/30/2020 | 164 | | | 164 | 9.5 | 173.5 |
| 89 | 11/1/2005 | 9/30/2020 | 69 | | | 69 | 11.1 | 80.1 |
| 90 | 11/1/2005 | 9/30/2020 | 128.5 | | | 128.5 | 0.8 | 129.3 |
| 91 | 11/1/2005 | 9/30/2020 | 146 | | | 146 | 6 | 152 |
| 92 | 12/1/2005 | 9/30/2020 | 145.5 | | | 145.5 | | 145.5 |
| 93 | 12/1/2005 | 9/30/2020 | 127.3 | | | 127.3 | 13.7 | 141 |
| 94 | 12/1/2005 | 9/30/2020 | 132.7 | | | 132.7 | 27.3 | 160 |
| 96 | 12/1/2005 | 9/30/2020 | 465.9 | | | 465.9 | | 465.9 |
| 97 | 6/1/2005 | 9/30/2019 | 89.1 | | | 89.1 | | 89.1 |
| 98 | 12/1/2005 | 9/30/2020 | 113.6 | | | 113.6 | | 113.6 |
| 99 | 12/1/2005 | 9/30/2020 | 253.2 | | | 253.2 | | 253.2 |
| 100 | 12/1/2005 | 9/30/2020 | 297 | | | 297 | 2.4 | 299.4 |
| 261 | 10/1/2005 | 9/30/2020 | 336.5 | | | 336.5 | | 336.5 |
| 262 | 12/1/2005 | 9/30/2020 | 120 | | | 120 | 12.4 | 132.4 |
| 264 | 10/1/2005 | 9/30/2020 | 70.7 | | | 70.7 | 2.1 | 72.8 |
| 265 | 12/1/2005 | 9/30/2020 | 125.4 | | | 125.4 | 7.8 | 133.2 |
| 322 | 10/1/2005 | 9/30/2020 | 33.9 | | | 33.9 | | 33.9 |
| 327 | 10/1/2005 | 9/30/2020 | 124.5 | | | 124.5 | | 124.5 |
| 378 | 10/1/2005 | 9/30/2020 | 60.9 | | | 60.9 | | 60.9 |
| 439 | 10/1/2005 | 9/30/2020 | 275.2 | | | 275.2 | 24.7 | 299.9 |
| 508 | 2/1/2006 | 9/30/2020 | 239.7 | | 41.2 | 280.9 | | 280.9 |
| 544 | 1/1/2006 | 9/30/2020 | 190.13 | | | 190.13 | 8.98 | 199.11 |
| 570 | 10/1/2005 | 9/30/2020 | 60 | | | 60 | | 60 |
| 578 | 10/1/2005 | 9/30/2020 | 107.8 | | | 107.8 | | 107.8 |
| 589 | 10/1/2005 | 9/30/2020 | 135.2 | | | 135.2 | | 135.2 |
| 602 | 12/1/2005 | 9/30/2020 | 100.1 | | | 100.1 | 39.4 | 139.5 |
| 603 | 1/1/2006 | 9/30/2020 | | | 78.4 | 78.4 | | 78.4 |
| 605 | 11/1/2005 | 9/30/2020 | 264.8 | | | 264.8 | 40.2 | 305 |
| 606 | 11/1/2005 | 9/30/2020 | 139 | | | 139 | 7.5 | 146.5 |
| 609 | 12/1/2005 | 9/30/2020 | 229.5 | | | 229.5 | 70.8 | 300.3 |
| 618 | 12/1/2005 | 9/30/2020 | 139.7 | | | 139.7 | | 139.7 |
| 624 | 1/1/2006 | 9/30/2020 | 155.6 | | | 155.6 | 16.7 | 172.3 |
| 628 | 1/1/2006 | 9/30/2020 | 252.3 | | | 252.3 | | 252.3 |
| 629 | 1/1/2006 | 9/30/2020 | 126.4 | | | 126.4 | | 126.4 |

| WATER USE CONTRACT NUMBER | START DATE | END DATE | GROUND- WATER ONLY ACRES | SURFACE WATER ONLY ACRES | COMINGLED ACRES | TOTAL IRRIGATED ACRES | TOTAL NON- IRRIGATED ACRES | TOTAL ACRES |
|---------------------------------|---------------|-----------|--------------------------------|-----------------------------------|-----------------|-----------------------------|-------------------------------------|----------------|
| 650 | 12/1/2005 | 9/30/2020 | 309 | | | 309 | 2.2 | 311.2 |
| 665 | 4/1/2006 | 9/30/2020 | | | 30.2 | 30.2 | 10.1 | 40.3 |
| 666 | 12/1/2005 | 9/30/2020 | 90.6 | | | 90.6 | 10.5 | 101.1 |
| 741 | 10/1/2006 | 9/30/2020 | 126.5 | | | 126.5 | | 126.5 |
| 780 | 11/1/2006 | 9/30/2021 | 63.8 | | | 63.8 | 9.1 | 72.9 |
| 781 | 11/1/2006 | 9/30/2021 | 63.9 | | | 63.9 | 12 | 75.9 |
| 802 | 12/1/2006 | 9/30/2021 | 118.8 | | | 118.8 | 2.5 | 121.3 |
| 838 | 1/1/2007 | 9/30/2021 | 130 | | | 130 | 4 | 134 |
| 862 | 10/1/2007 | 9/30/2022 | 129.6 | | | 129.6 | | 129.6 |
| 879 | 11/1/2007 | 9/30/2018 | 226.1 | | | 226.1 | | 226.1 |
| 916 | 11/1/2008 | 9/30/2023 | 129.3 | | | 129.3 | 23.5 | 152.8 |
| 918 | 11/1/2008 | 9/30/2023 | 269.5 | | | 269.5 | 12.7 | 282.2 |
| 919 | 11/1/2008 | 9/30/2023 | 16 | | | 16 | | 16 |
| 922 | 10/1/2008 | 9/30/2023 | 118.5 | | | 118.5 | | 118.5 |
| 972 | 10/1/2016 | 9/30/2026 | 62.21 | | | 62.21 | 0 | 62.21 |
| 974 | 10/1/2016 | 9/30/2026 | 19.56 | | | 19.56 | 0 | 19.56 |
| 975 | 10/1/2016 | 9/30/2031 | 25.98 | | | 25.98 | 0 | 25.98 |
| 976 | 10/1/2016 | 9/30/2026 | 35.92 | | | 35.92 | 0 | 35.92 |
| 992 | 10/1/2016 | 9/30/2026 | 16.44 | | | 16.44 | 0 | 16.44 |
| 1019 | 10/1/2016 | 9/30/2031 | 37.72 | | | 37.72 | 0 | 37.72 |
| GRAND TOTAL | | | 9,919.86 | | 149.8 | 9,769.66 | 517.08 | 10,286.74 |

APPENDIX H

SUMMARY OF ACRES APPROVED BY IRRIGATION DISTRICT AS OF SEPTEMBER 30, 2018

| IRRIGATION DISTRICT | NUMBER OF CONTRACTS | GROUND- WATER ONLY ACRES | SURFACE WATER ONLY ACRES | COMINGLED ACRES | TOTAL IRRIGATED ACRES | TOTAL NON- IRRIGATED ACRES | TOTAL ACRES |
|--|------------------------|-----------------------------------|-----------------------------------|-----------------|-----------------------------|-------------------------------------|----------------|
| Blue Creek Irrigation District | 2 | | 66.41 | | 66.41 | | 66.41 |
| Bostwick Irrigation District | 13 | 90.9 | 276.7 | 406 | 773.6 | 10 | 783.6 |
| Bridgeport Irrigation District | 6 | | 158.4 | 22 | 180.4 | | 180.4 |
| Castle Rock Irrigation District | 1 | | 22.71 | | 22.71 | | 22.71 |
| Central Nebraska Public Power & Irrigation District | 1 | | 11.7 | | 11.7 | | 11.7 |
| Chimney Rock | 1 | | 9.59 | | 9.59 | | 9.59 |
| Cozad Ditch Company | 1 | 46.9 | 21 | 23.1 | 91 | | 91 |
| Farmers Irrigation District | 9 | | 68.21 | 23.1 | 91.31 | | 91.31 |
| Frenchman Valley Irrigation District | 22 | 365.57 | 383.6 | 1,280.21 | 2,029.38 | | 2,029.38 |
| Frenchman-Cambridge Irrigation District | 49 | 129.14 | 2,592.24 | 1,018.65 | 3,740.03 | 84 | 3,824.03 |
| Gering-Ft. Laramie Irrigation District | 6 | | 179.26 | | 179.26 | | 179.26 |
| H & RW Irrigation District | 11 | 78.3 | 187.23 | 582.4 | 847.93 | 23.44 | 871.37 |
| Hooper Irrigation District | 1 | 5 | | 27 | 32 | | 32 |
| Keith-Lincoln County Irrigation District | 4 | | 106.73 | 242.87 | 349.6 | | 349.6 |
| Lisco Irrigation District | 7 | 35.2 | 176 | 63.6 | 274.8 | | 274.8 |
| Mitchell Irrigation District | 1 | | 35.18 | | 35.18 | | 35.18 |
| Northport Irrigation District | 9 | | 331.32 | | 331.32 | 5.3 | 336.62 |
| Pathfinder Irrigation District | 34 | 39.3 | 2,046.53 | 128.7 | 2,214.53 | | 2,214.53 |
| Paxton-Hershey Water Company | 2 | | 58.8 | 74.4 | 133.2 | | 133.2 |
| Platte Valley Irrigation District | 3 | | 65.1 | 9.3 | 74.4 | | 74.4 |
| Suburban Irrigation District | 1 | | 14 | | 14 | | 14 |
| GRAND TOTAL | 184 | 790.31 | 6,788 | 3,879.33 | 11,502.35 | 122.74 | 11,625.09 |

SUMMARY OF ACRES APPROVED BY IRRIGATION DISTRICT BY BASIN AS OF SEPTEMBER 30, 2018

| | P | LATTE RI | VER BASII | N | | | |
|--|--------------------------|-----------------------------------|-----------------------------------|-----------------|-----------------------------|-------------------------------------|----------------|
| IRRIGATION DISTRICT | COUNT OF CONTRACTS | GROUND- WATER ONLY ACRES | SURFACE WATER ONLY ACRES | COMINGLED ACRES | TOTAL IRRIGATED ACRES | TOTAL NON- IRRIGATED ACRES | TOTAL ACRES |
| Blue Creek Irrigation District | 2 | | 66.41 | | 66.41 | | 66.41 |
| Bridgeport Irrigation District | 6 | | 158.4 | 22 | 180.4 | | 180.4 |
| Castle Rock Irrigation District | 1 | | 22.71 | | 22.71 | | 22.71 |
| Central Nebraska Public Power & Irrigation District | 1 | | 11.7 | | 11.7 | | 11.7 |
| Chimney Rock Irrigation District | 1 | | 9.59 | | 9.59 | | 9.59 |
| Cozad Ditch Company | 1 | 46.9 | 21 | 23.1 | 91 | | 91 |
| Farmers Irrigation District | 9 | | 68.21 | 23.1 | 91.31 | | 91.31 |
| Gering-Ft. Laramie Irrigation District | 6 | | 179.26 | | 179.26 | | 179.26 |
| Hooper Irrigation District | 1 | 5 | | 27 | 32 | | 32 |
| Keith-Lincoln County Irrigation District | 4 | | 106.73 | 242.87 | 349.6 | | 349.6 |
| Lisco Irrigation District | 7 | 35.2 | 176 | 63.6 | 274.8 | | 274.8 |
| Mitchell Irrigation District | 1 | | 35.18 | | 35.18 | | 35.18 |
| Northport Irrigation District | 9 | | 331.32 | | 331.32 | 5.3 | 336.62 |
| Pathfinder Irrigation District | 34 | 39.3 | 2,046.53 | 128.7 | 2,214.53 | | 2,214.53 |
| Paxton-Hershey Irrigation District | 2 | | 58.8 | 74.4 | 133.2 | | 133.2 |
| Platte Valley Irrigation District | 3 | | 65.1 | 9.3 | 74.4 | | 74.4 |
| Suburban Irrigation District | 1 | | 14 | | 14 | | 14 |
| GRAND TOTAL | 89 | 126.4 | 3,370.94 | 614.07 | 4,111.41 | 5.3 | 4,116.71 |

| | REPL | JBLICAN | RIVER BA | SIN | | | |
|---|--------------------------|-----------------------------------|--------------------------------|--------------------|-----------------------------|-------------------------------------|----------------|
| IRRIGATION DISTRICT | COUNT OF CONTRACTS | GROUND- WATER ONLY ACRES | SURFACE WATER ONLY ACRES | COMINGLED ACRES | TOTAL IRRIGATED ACRES | TOTAL NON- IRRIGATED ACRES | TOTAL ACRES |
| Bostwick Irrigation District | 13 | 90.9 | 276.7 | 406 | 773.6 | 10 | 783.6 |
| Frenchman Valley Irrigation District | 22 | 365.57 | 383.6 | 1,280.21 | 2,029.38 | | 2,029.38 |
| Frenchman-Cambridge Irrigation District | 49 | 129.14 | 2,592.24 | 1,018.65 | 3,740.03 | 84 | 3,824.03 |
| H & RW Irrigation District | 11 | 78.3 | 187.23 | 582.4 | 847.93 | 23.4 | 871.37 |
| GRAND TOTAL | 95 | 663.91 | 3,439.77 | 3,287.26 | 7,390.94 | 107.4 | 7,508.38 |

IRRIGATION DISTRICT CONTRACTS IN CREP AREA

IRRIGATION DISTRICTS IN PLATTE BASIN AS OF SEPTEMBER 30, 2018

CREP CONTRACTS FOR BLUE CREEK IRRIGATION DISTRICT

| ID | Start Date | End Date | County Name | Groundwater Only Acres | Surface Water Only Acres | Commingled Acres | Total Acres Irrigated | Total Non-Irrigated Acres | Total Acres |
|------|------------|-----------|----------------|---------------------------|-----------------------------------|---------------------|-----------------------------|---------------------------------|----------------|
| 1031 | 10/1/2016 | 9/30/2031 | Garden | j | 58.91 | | 58.91 | | 58.91 |
| 1047 | 10/1/2017 | 9/30/2032 | Garden | | 7.5 | | 7.5 | | 7.5 |
| | | | TOTALS | | 66.41 | | 66.41 | | 66.41 |

CREP CONTRACTS FOR BRIDGEPORT IRRIGATION DISTRICT

| | | | | | Surface Water | | Total | Total | |
|-----|------------|-----------|---------|-------------|------------------|------------|-----------|---------------|-------|
| | | | County | Groundwater | Only | Commingled | Acres | Non-Irrigated | Total |
| ID | Start Date | End Date | Name | Only Acres | Acres | Acres | Irrigated | Acres | Acres |
| 44 | 7/1/2005 | 9/30/2020 | Morrill | | 4.6 | | 4.6 | | 4.6 |
| 713 | 10/1/2008 | 9/30/2023 | Morrill | | 36.6 | | 36.6 | | 36.6 |
| 928 | 10/1/2009 | 9/30/2024 | Morrill | | 54.7 | | 54.7 | | 54.7 |
| 929 | 10/1/2009 | 9/30/2024 | Morrill | | 27.2 | | 27.2 | | 27.2 |
| 942 | 10/1/2011 | 9/30/2026 | Morrill | | 35.3 | | 35.3 | | 35.3 |
| 951 | 10/1/2013 | 9/30/2028 | Morrill | | | 22 | 22 | | 22 |
| | | | TOTALS | | 158.4 | 22 | 180.4 | | 180.4 |

CREP CONTRACT FOR CASTLE ROCK IRRIGATION DISTRICT

| ID | Start Date | End Date | County Name | Groundwater Only Acres | Surface Water Only Acres | Commingled Acres | Total Acres Irrigated | Total Non-Irrigated Acres | Total Acres |
|-----|------------|-----------|----------------|---------------------------|-----------------------------------|---------------------|-----------------------------|---------------------------------|----------------|
| 954 | 10/1/2015 | 9/30/2030 | Scotts Bluff | | 22.71 | | 22.71 | | 22.71 |
| | | | TOTALS | | 22.71 | 32.4 | 55.11 | | 55.11 |

CREP CONTRACT FOR THE CENTRAL NEBRASKA PUBLIC POWER & IRRIGATION DISTRICT

| ID | Start Date | End Date | County Name | Groundwater Only Acres | Surface Water Only Acres | Commingled Acres | Total Acres Irrigated | Total Non-Irrigated Acres | Total Acres |
|-----|------------|-----------|----------------|---------------------------|-----------------------------------|---------------------|-----------------------------|---------------------------------|----------------|
| 933 | 4/1/2010 | 9/30/2020 | Gosper | | 11.7 | | 11.7 | | 11.7 |

CREP CONTRACT FOR CHIMNEY ROCK IRRIGATION DISTRICT

| | | | | | Surface | | | | |
|-----|------------|-----------|---------|-------------|---------|------------|-------------|---------------|-------|
| | | | | | Water | | | Total | |
| | | | County | Groundwater | Only | Commingled | Total Acres | Non-Irrigated | Total |
| ID | Start Date | End Date | Name | Only Acres | Acres | Acres | Irrigated | Acres | Acres |
| 955 | 2/1/2016 | 9/30/2020 | Morrill | | 9.59 | | 9.59 | | 9.59 |

CREP CONTRACT FOR COZAD DITCH COMPANY

| | | | County | Groundwater | Surface Water Only | Commingled | Total Acres | Total Non-Irrigated | Total |
|-----|------------|-----------|--------|-------------|--------------------------|------------|-------------|------------------------|-------|
| ID | Start Date | End Date | Name | Only Acres | Acres | Acres | Irrigated | Acres | Acres |
| 467 | 1/1/2006 | 9/30/2020 | Dawson | 46.9 | 21 | 23.1 | 91 | | 91 |

CREP CONTRACTS FOR FARMERS IRRIGATION DISTRICT

| ID | Start Date | End Date | County Name | Groundwater Only Acres | Surface Water Only Acres | Commingled Acres | Total Acres Irrigated | Total Non-Irrigated Acres | Total Acres |
|------|------------|-----------|----------------|---------------------------|-----------------------------------|---------------------|--------------------------|---------------------------------|----------------|
| 701 | 4/1/2008 | 9/30/2022 | Morrill | , | | 23.1 | 23.1 | | 23.1 |
| 702 | 4/1/2008 | 9/30/2022 | Morrill | | 22.5 | | 22.5 | | 22.5 |
| 921 | 7/1/2008 | 9/30/2020 | Morrill | | 11.5 | | 11.5 | | 11.5 |
| 923 | 10/1/2008 | 9/30/2018 | Morrill | | 10.2 | | 10.2 | | 10.2 |
| 926 | 2/1/2009 | 9/30/2023 | Morrill | | 3.7 | | 3.7 | | 3.7 |
| 948 | 10/1/2013 | 9/30/2023 | Morrill | | 5.7 | | 5.7 | | 5.7 |
| 949 | 10/1/2013 | 9/30/2023 | Morrill | | 4.6 | | 4.6 | | 4.6 |
| 950 | 10/1/2013 | 9/30/2028 | Morrill | | 2.8 | | 2.8 | | 2.8 |
| 1066 | 11/1/2017 | 9/30/2028 | Scotts Bluff | | 7.51 | | 7.51 | | 7.51 |
| | | | TOTALS | | 61 | 23.1 | 84.1 | | 84.1 |

CREP CONTRACTS FOR GERING-FORT LARAMIE IRRIGATION DISTRICT

| ID | Start Date | End Date | County Name | Groundwater Only Acres | Surface Water Only Acres | Commingled Acres | Total Acres Irrigated | Total Non-Irrigated Acres | Total Acres |
|-----|------------|-----------|----------------|---------------------------|-----------------------------------|---------------------|--------------------------|---------------------------------|----------------|
| | | | | Offiny Acres | | Acres | | Acies | |
| 117 | 10/1/2005 | 9/30/2020 | Scotts Bluff | | 50.4 | | 50.4 | | 50.4 |
| 167 | 10/1/2005 | 9/30/2020 | Scotts Bluff | | 39.5 | | 39.5 | | 39.5 |
| 204 | 10/1/2005 | 9/30/2020 | Scotts Bluff | | 44.9 | | 44.9 | | 44.9 |
| 205 | 10/1/2005 | 9/30/2020 | Scotts Bluff | | 13.6 | | 13.6 | | 13.6 |
| 213 | 10/1/2005 | 9/30/2020 | Scotts Bluff | | 7.7 | | 7.7 | | 7.7 |
| 957 | 10/1/2016 | 9/30/2031 | Scotts Bluff | | 28 | | 28 | | 28 |
| | | | TOTALS | | 179.26 | | 179.26 | | 179.26 |

CREP CONTRACT FOR HOOPER IRRIGATION DISTRICT

| ID | Start Date | End Date | County Name | Groundwater Only Acres | Surface Water Only Acres | Commingled Acres | Total Acres Irrigated | Total Non-Irrigated Acres | Total Acres |
|----|------------|-----------|----------------|---------------------------|--------------------------------|---------------------|-----------------------------|---------------------------------|----------------|
| 80 | 2/1/2006 | 9/30/2020 | Garden | 5 | | 27 | 32 | | 32 |

CREP CONTRACTS FOR KEITH-LINCOLN IRRIGATION DISTRICT

| ID | Start Date | End Date | County Name | Groundwater Only Acres | Surface Water Only Acres | Commingled Acres | Total Acres Irrigated | Total Non-Irrigated Acres | Total Acres |
|-----|------------|-----------|----------------|---------------------------|--------------------------------|---------------------|-----------------------------|---------------------------------|----------------|
| 408 | 11/1/2005 | 9/30/2020 | Lincoln | | 0.7 | 43 | 43.7 | | 43.7 |
| 657 | 2/1/2006 | 9/30/2020 | Lincoln | | 43.3 | | 43.3 | | 43.3 |
| 662 | 11/1/2006 | 9/30/2021 | Lincoln | | | 61.9 | 61.9 | | 61.9 |
| 939 | 2/1/2011 | 9/30/2021 | Lincoln | | 62.73 | 137.97 | 200.7 | | 200.7 |
| | | | TOTALS | | 106.73 | 242.87 | 349.6 | | 349.6 |

CREP CONTRACTS FOR LISCO IRRIGATION DISTRICT

| ID | Start Date | End Date | County Name | Groundwater Only Acres | Surface Water Only Acres | Commingled Acres | Total Acres Irrigated | Total Non-Irrigated Acres | Total Acres |
|-----|------------|-----------|----------------|---------------------------|--------------------------------|---------------------|-----------------------------|---------------------------------|----------------|
| 56 | 10/1/2005 | 9/30/2020 | Morrill | | 29.1 | | 29.1 | | 29.1 |
| 301 | 8/1/2005 | 9/30/2019 | Garden | | 25.4 | | 25.4 | | 25.4 |
| 320 | 10/1/2005 | 9/30/2020 | Garden | | 8 | | 8 | | 8 |
| 372 | 10/1/2005 | 9/30/2020 | Garden | | 56.9 | | 56.9 | | 56.9 |
| 373 | 10/1/2005 | 1/30/2020 | Garden | | 37.7 | | 37.7 | | 37.7 |
| 374 | 10/1/2005 | 9/30/2020 | Garden | | 18.9 | | 18.9 | | 18.9 |
| 566 | 10/1/2005 | 9/30/2020 | Morrill | 35.2 | 0 | 63.6 | 98.8 | | 98.8 |
| | | | TOTALS | 35.2 | 176 | 63.6 | 274.8 | | 274.8 |

CREP CONTRACT FOR MITCHELL IRRIGATION DISTRICT

| | | | | | Surface | | Total | Total | |
|------|------------|-----------|--------------|-------------|------------|------------|-----------|---------------|-------|
| | | | County | Groundwater | Water Only | Commingled | Acres | Non-Irrigated | Total |
| ID | Start Date | End Date | Name | Only Acres | Acres | Acres | Irrigated | Acres | Acres |
| 1075 | 5/1/2018 | 9/30/2028 | Scotts Bluff | | 35.18 | | 35.18 | | 35.18 |

CREP CONTRACTS FOR NORTHPORT IRRIGATION DISTRICT

| ID | Start Date | End Date | County Name | Groundwater | Surface Water Only | Commingled | Total Acres | Total Non-Irrigated | Total |
|-----|------------|-----------|----------------|-------------|-----------------------|------------|----------------|------------------------|---------|
| | | | ivame | Only Acres | Acres | Acres | Irrigated | Acres | Acres |
| 41 | 10/1/2005 | 9/30/2020 | Morrill | | 14.8 | | 14.8 | 2.1 | 16.9 |
| 42 | 6/1/2005 | 9/30/2020 | Morrill | | 48.6 | | 48.6 | | 48.6 |
| 46 | 7/1/2005 | 9/30/2019 | Morrill | | 11.4 | | 11.4 | | 11.4 |
| 47 | 7/1/2005 | 9/30/2019 | Morrill | | 58 | | 58 | | 58 |
| 48 | 10/1/2005 | 9/30/2020 | Morrill | | 27.4 | | 27.4 | 3.2 | 30.6 |
| 49 | 1/1/2006 | 9/30/2020 | Morrill | | 29.52 | | 29.52 | | 29.52 |
| 51 | 11/1/2005 | 9/30/2020 | Morrill | | 8.3 | | 8.3 | | 8.3 |
| 52 | 10/1/2005 | 9/30/2020 | Morrill | | 26.5 | | 26.5 | · | 26.5 |
| 706 | 4/1/2008 | 9/30/2022 | Morrill | | 106.8 | | 106.8 | - | 106.8 |
| | | | TOTALS | | 331.32 | | 331.32 | 5.3 | 336.622 |

CREP CONTRACTS FOR PATHFINDER IRRIGATION DISTRICT

| | | | | | Surface | | Total | Total | |
|-----|------------|-----------|--------------|-------------|------------|------------|-----------|---------------|-------|
| | | | County | Groundwater | Water Only | Commingled | Acres | Non-Irrigated | Total |
| ID | Start Date | End Date | Name | Only Acres | Acres | Acres | Irrigated | Acres | Acres |
| 109 | 10/1/2005 | 9/30/2020 | Scotts Bluff | | | 54 | 54 | | 54 |
| 111 | 10/1/2005 | 9/30/2020 | Scotts Bluff | 39.3 | 70.5 | | 109.8 | | 109.8 |
| 114 | 10/1/2005 | 9/30/2020 | Scotts Bluff | | 22.2 | | 22.2 | | 22.2 |
| 115 | 10/1/2005 | 9/30/2020 | Scotts Bluff | | 103.4 | | 103.4 | | 103.4 |
| 150 | 10/1/2005 | 9/30/2020 | Scotts Bluff | | 132.5 | | 132.5 | | 132.5 |
| 151 | 8/1/2005 | 9/30/2019 | Scotts Bluff | | 71.4 | | 71.4 | | 71.4 |
| 154 | 10/1/2005 | 9/30/2019 | Scotts Bluff | | 17.6 | | 17.6 | | 17.6 |
| 157 | 10/1/2005 | 9/30/2020 | Scotts Bluff | | 39.5 | | 39.5 | | 39.5 |
| 158 | 10/1/2005 | 9/30/2020 | Scotts Bluff | | 125.9 | | 125.9 | | 125.9 |
| 159 | 10/1/2005 | 9/30/2020 | Scotts Bluff | | 8.5 | | 8.5 | | 8.5 |
| 160 | 10/1/2005 | 9/30/2020 | Scotts Bluff | | 20.2 | | 20.2 | | 20.2 |
| 161 | 10/1/2005 | 9/30/2020 | Scotts Bluff | | 141.5 | | 141.5 | | 141.5 |
| 162 | 10/1/2005 | 9/30/2020 | Sioux | | 18.4 | | 18.4 | | 18.4 |
| 163 | 10/1/2005 | 9/30/2020 | Sioux | | 6 | | 6 | | 6 |
| 164 | 10/1/2005 | 9/30/2020 | Sioux | | 18.6 | | 18.6 | | 18.6 |
| 168 | 10/1/2005 | 9/30/2020 | Sioux | | 56.5 | | 56.5 | | 56.5 |
| 169 | 1/1/2006 | 9/30/2021 | Sioux | | 123.6 | | 123.6 | | 123.6 |
| 194 | 8/1/2005 | 9/30/2020 | Scotts Bluff | | 24.2 | | 24.2 | | 24.2 |
| 195 | 10/1/2005 | 9/30/2020 | Scotts Bluff | | 24.1 | | 24.1 | | 24.1 |
| 196 | 10/1/2005 | 9/30/2020 | Scotts Bluff | | 86.6 | | 86.6 | | 86.6 |
| 197 | 10/1/2005 | 9/30/2020 | Scotts Bluff | | 158.2 | | 158.2 | | 158.2 |
| 200 | 10/1/2005 | 9/30/2020 | Scotts Bluff | | 69.6 | | 69.6 | | 69.6 |
| 201 | 10/1/2005 | 9/30/2020 | Scotts Bluff | | 103.6 | | 103.6 | | 103.6 |
| 214 | 10/1/2005 | 9/30/2020 | Scotts Bluff | | 198.6 | | 198.6 | | 198.6 |
| 215 | 10/1/2005 | 9/30/2020 | Scotts Bluff | | | 74.7 | 74.7 | | 74.7 |
| 216 | 10/1/2005 | 9/30/2020 | Scotts Bluff | | 64.9 | | 64.9 | | 64.9 |
| 218 | 10/1/2005 | 9/30/2020 | Scotts Bluff | | 65.3 | | 65.3 | | 65.3 |
| 714 | 10/1/2008 | 9/30/2018 | Morrill | | 140.3 | | 140.3 | | 140.3 |

2018 CREP Performance Report December 2018

| | | | County | Groundwater | Surface Water Only | Commingled | Total Acres | Total Non-Irrigated | Total |
|------|------------|-----------|--------------|-------------|-----------------------|------------|----------------|------------------------|----------|
| ID | Start Date | End Date | Name | Only Acres | Acres | Acres | Irrigated | Acres | Acres |
| 925 | 2/1/2009 | 9/30/2023 | Morrill | | 10 | | 10 | | 10 |
| 941 | 6/1/2011 | 9/30/2025 | Morrill | | 17.4 | | 17.4 | | 17.4 |
| 953 | 10/1/2014 | 9/30/2024 | Scotts Bluff | | 11.01 | | 11.01 | | 11.01 |
| 1068 | 3/1/2018 | 9/30/2023 | Scotts Bluff | | 70.06 | | 70.06 | | 70.06 |
| 1070 | 4/1/2018 | 9/30/2032 | Scotts Bluff | | 38.99 | | 38.99 | | 38.99 |
| | | | TOTALS | 39.3 | 2,046.53 | 128.7 | 2,214.53 | | 2,214.53 |

CREP CONTRACTS FOR PAXTON-HERSHEY WATER COMPANY

| ID | Start Date | End Date | County Name | Ground- water Only Acres | Surface Water Only Acres | Commingled Acres | Total Acres Irrigated | Total Non-Irrigated Acres | Total Acres |
|-----|------------|-----------|----------------|-----------------------------------|-----------------------------------|---------------------|--------------------------|---------------------------------|----------------|
| 397 | 8/1/2005 | 9/30/2019 | Lincoln | | 58.8 | | 58.8 | | 58.8 |
| 537 | 1/1/2006 | 9/30/2020 | Lincoln | | | 74.4 | 74.4 | | 74.4 |
| | | | TOTALS | | 58.8 | 74.4 | 133.2 | | 133.2 |

CREP CONTRACTS FOR PLATTE VALLEY IRRIGATION DISTRICT

| ID | Start Date | End Date | County Name | Ground- water Only Acres | Surface Water Only Acres | Commingled Acres | Total Acres Irrigated | Total Non-Irrigated Acres | Total Acres |
|-----|------------|-----------|----------------|-----------------------------------|-----------------------------------|---------------------|--------------------------|---------------------------------|----------------|
| 375 | 10/1/2005 | 9/30/2020 | Lincoln | | 42 | | 42 | | 42 |
| 736 | 7/1/2006 | 9/30/2021 | Lincoln | | | 9.3 | 9.3 | | 9.3 |
| 789 | 1/1/2007 | 9/30/2021 | Lincoln | | 23.1 | | 23.1 | | 23.1 |
| | | | TOTALS | | 65.1 | 9.3 | 74.4 | | 74.4 |

CREP CONTRACT FOR SUBURBAN IRRIGATION DISTRICT

| ID | Start Date | End Date | County Name | Ground- water Only Acres | Surface Water Only Acres | Commingled Acres | Total Acres Irrigated | Total Non-Irrigated Acres | Total Acres |
|-----|------------|-----------|----------------|-----------------------------------|-----------------------------------|---------------------|--------------------------|---------------------------------|----------------|
| 398 | 3/1/2006 | 9/30/2020 | Lincoln | | 14 | | 14 | | 14 |

IRRIGATION DISTRICTS IN REPUBLICAN BASIN

CREP CONTRACTS FOR BOSTWICK IRRIGATION DISTRICT

| | | | County | Ground- water Only | Surface Water Only | Commingled | Total Acres | Total Non-Irrigated | Total |
|-----|------------|-----------|----------|--------------------------|--------------------------|------------|-------------|------------------------|-------|
| ID | Start Date | End Date | Name | Acres | Acres | Acres | Irrigated | Acres | Acres |
| 29 | 1/1/2006 | 9/30/2020 | Franklin | | 0 | 85.7 | 85.7 | | 85.7 |
| 31 | 1/1/2006 | 9/30/2020 | Franklin | | 77 | | 77 | | 77 |
| 281 | 11/1/2005 | 9/30/2020 | Webster | | 44.4 | | 44.4 | | 44.4 |
| 288 | 9/1/2005 | 9/20/2019 | Franklin | | 14.9 | | 14.9 | | 14.9 |
| 316 | 10/1/2005 | 9/30/2020 | Franklin | 60.7 | 0 | 18.6 | 79.3 | 10 | 89.3 |
| 317 | 11/1/2005 | 9/30/2020 | Franklin | 23.4 | 0 | 125 | 148.4 | | 148.4 |
| 318 | 1/1/2006 | 9/30/2020 | Franklin | 4.5 | 0 | 173 | 177.5 | | 177.5 |
| 448 | 12/1/2005 | 9/30/2020 | Webster | | 29.7 | | 29.7 | | 29.7 |
| 449 | 12/1/2005 | 9/30/2020 | Webster | | 48.1 | | 48.1 | | 48.1 |
| 743 | 10/1/2006 | 9/30/2021 | Webster | | 9.4 | | 9.4 | | 9.4 |
| 785 | 10/1/2006 | 10/1/2021 | Nuckolls | | 11 | | 11 | | 11 |
| 792 | 2/1/2007 | 9/30/2021 | Franklin | 2.3 | 0 | 3.7 | 6 | | 6 |
| 956 | 6/1/2016 | 9/30/2026 | Franklin | | 42.2 | | 42.2 | | 42.2 |
| | | | TOTALS | 90.9 | 276.7 | 406.0 | 773.6 | 10 | 783.6 |

CREP CONTRACTS FOR FRENCHMAN VALLEY IRRIGATION DISTRICT

| | | | County | Ground- water Only | Surface Water Only | Commingled | Total Acres | Total Non-Irrigated | Total |
|------|------------|-----------|-----------|--------------------------|--------------------------|------------|-------------|------------------------|----------|
| ID | Start Date | End Date | Name | Acres | Acres | Acres | Irrigated | Acres | Acres |
| 338 | 1/1/2006 | 9/30/2020 | Hitchcock | | 37.8 | | 37.8 | | 37.8 |
| 347 | 1/1/2005 | 9/30/2020 | Hitchcock | 41.6 | | 20 | 61.6 | | 61.6 |
| 349 | 11/1/2005 | 9/30/2020 | Hitchcock | 25.13 | 22.57 | | 47.7 | | 47.7 |
| 351 | 11/1/2005 | 9/30/2020 | Hitchcock | | | 144.3 | 144.3 | | 144.3 |
| 352 | 1/1/2006 | 9/30/2020 | Hitchcock | | 25.4 | 154.7 | 180.1 | | 180.1 |
| 355 | 1/1/2006 | 9/30/2020 | Hitchcock | | | 177.1 | 177.1 | | 177.1 |
| 364 | 11/1/2005 | 9/30/2020 | Hitchcock | 1.52 | | 100.88 | 102.4 | | 102.4 |
| 367 | 1/1/2006 | 9/30/2020 | Hitchcock | 16.2 | | 73.2 | 89.4 | | 89.4 |
| 384 | 12/1/2005 | 9/30/2020 | Hitchcock | | | 56.8 | 56.8 | | 56.8 |
| 437 | 2/1/2006 | 9/30/2020 | Hitchcock | 5.4 | | 60.1 | 65.5 | | 65.5 |
| 444 | 1/1/2006 | 9/30/2020 | Hitchcock | 99.5 | | 26 | 125.5 | | 125.5 |
| 535 | 12/1/2005 | 9/30/2020 | Hitchcock | | 108 | | 108 | | 108 |
| 639 | 5/1/2006 | 9/30/2020 | Hitchcock | | 78 | | 78 | | 78 |
| 671 | 1/1/2006 | 9/30/2020 | Hitchcock | | 11.1 | 34.8 | 45.9 | | 45.9 |
| 672 | 1/1/2006 | 9/30/2020 | Hitchcock | | | 119.9 | 119.9 | | 119.9 |
| 761 | 10/1/2006 | 9/30/2021 | Hitchcock | 70.9 | | 22.6 | 93.5 | | 93.5 |
| 764 | 12/1/2006 | 9/30/2021 | Hitchcock | 76.6 | | | 76.6 | | 76.6 |
| 814 | 11/1/2006 | 9/30/2021 | Hitchcock | | 50.4 | | 50.4 | | 50.4 |
| 856 | 4/1/2007 | 9/30/2021 | Hitchcock | 16.4 | | 68 | 84.4 | | 84.4 |
| 877 | 10/1/2007 | 9/30/2022 | Hitchcock | | 50.3 | | 50.3 | | 50.3 |
| 979 | 10/1/2016 | 9/30/2026 | Hitchcock | 12.35 | | 150.46 | 162.81 | | 162.81 |
| 1002 | 10/1/2016 | 9/30/2026 | Hitchcock | | | 71.37 | 71.37 | | 71.37 |
| | | | TOTALS | 365.57 | 383.6 | 1,280.21 | 2,029.38 | | 2,029.38 |

CREP CONTRACTS FOR FRENCHMAN-CAMBRIDGE IRRIGATION DISTRICT

| | | | | Ground- water | Surface Water | | | Total | |
|-----|------------|-----------|------------|------------------|------------------|------------|-------------|---------------|-------|
| | | | County | Only | Only | Commingled | Total Acres | Non-Irrigated | Total |
| ID | Start Date | End Date | Name | Acres | Acres | Acres | Irrigated | Acres | Acres |
| 60 | 11/1/2005 | 9/30/2020 | Furnas | | 251.5 | | 251.5 | | 251.5 |
| 232 | 1/1/2006 | 9/30/2020 | Red Willow | | 56 | | 56 | | 56 |
| 234 | 11/1/2005 | 9/30/2020 | Red Willow | | 181.4 | | 181.4 | | 181.4 |
| 242 | 10/1/2005 | 9/30/2020 | Red Willow | | 26.6 | | 26.6 | | 26.6 |
| 243 | 10/1/2005 | 9/30/2020 | Red Willow | | 37.9 | | 37.9 | | 37.9 |
| 249 | 11/1/2005 | 9/30/2020 | Red Willow | | 22.9 | | 22.9 | | 22.9 |
| 334 | 11/1/2005 | 9/30/2020 | Hitchcock | | 40.5 | 21 | 61.5 | | 61.5 |
| 339 | 1/1/2006 | 9/30/2020 | Hitchcock | | 97 | | 97 | 6 | 103 |
| 341 | 11/1/2005 | 9/30/2020 | Hitchcock | | 222.5 | | 222.5 | | 222.5 |
| 354 | 1/1/2006 | 9/30/2020 | Hitchcock | | 2.8 | 59.3 | 62.1 | | 62.1 |
| 365 | 1/1/2006 | 9/30/2020 | Hitchcock | | 221.7 | | 221.7 | | 221.7 |
| 370 | 1/1/2006 | 9/30/2020 | Hitchcock | | 127.8 | | 127.8 | 18.5 | 146.3 |

2018 CREP Performance Report December 2018

| | | | | Ground- | Surface | | | | |
|-----------|-------------|-------------|------------|---------|----------|------------|-------------|---------------|----------|
| | | | | water | Water | | | Total | |
| ID. | Ot and Data | Ford Data | County | Only | Only | Commingled | Total Acres | Non-Irrigated | Total |
| ID 456 | Start Date | End Date | Name | Acres | Acres | Acres | Irrigated | Acres | Acres |
| 456 | 12/1/2005 | 9/30/2020 | Red Willow | | 15 | | 15 | | 15 |
| 458 | 11/1/2005 | 9/30/2020 | Red Willow | | 48.4 | | 48.4 | | 48.4 |
| 459 | 12/1/2005 | 9/30/2020 | Red Willow | | | 137.6 | 137.6 | 9.6 | 147.2 |
| 462 | 11/1/2005 | 9/30/2020 | Hitchcock | 31.7 | | 93 | 124.7 | | 124.7 |
| 488 | 10/1/2005 | 9/30/2020 | Hitchcock | | 71.2 | | 71.2 | | 71.2 |
| 571 | 1/1/2006 | 9/30/2020 | Red Willow | | 151.9 | | 151.9 | | 151.9 |
| 572 | 1/1/2006 | 9/30/2020 | Red Willow | | 20.7 | | 20.7 | | 20.7 |
| 593 | 1/1/2006 | 9/30/2020 | Red Willow | | 103.2 | | 103.2 | | 103.2 |
| 641 | 11/1/2005 | 9/30/2020 | Red Willow | | 110.1 | | 110.1 | | 110.1 |
| 738 | 12/1/2006 | 9/30/2020 | Red Willow | | | 40.98 | 40.98 | 4.92 | 45.9 |
| 746 | 6/1/2006 | 9/30/2020 | Red Willow | 13.7 | | 85.7 | 99.4 | | 99.4 |
| 760 | 7/1/2006 | 9/30/2020 | Hitchcock | | | 7.3 | 7.3 | | 7.3 |
| 849 | 11/1/2007 | 9/30/2018 | Red Willow | | 105.8 | | 105.8 | | 105.8 |
| 857 | 12/1/2007 | 9/30/2021 | Red Willow | | 14.3 | | 14.3 | | 14.3 |
| 858 | 4/1/2007 | 9/30/2020 | Red Willow | 0 | 9.53 | | 9.53 | | 9.53 |
| 872 | 1/1/2008 | 9/30/2022 | Hitchcock | 0.7 | | 57.3 | 58 | | 58 |
| 874 | 11/1/2007 | 9/30/2020 | Red Willow | | 40.2 | | 40.2 | | 40.2 |
| 913 | 1/1/2008 | 9/30/2020 | Red Willow | | 11 | | 11 | | 11 |
| 936 | 10/1/2010 | 9/30/2020 | Red Willow | | 2.2 | | 2.2 | | 2.2 |
| 937 | 10/1/2010 | 9/30/2020 | Red Willow | | 1.5 | | 1.5 | | 1.5 |
| 977 | 10/1/2016 | 9/30/2026 | Red Willow | | | 172.26 | 172.26 | | 172.26 |
| 981 | 10/1/2016 | 9/30/2026 | Red Willow | 64.15 | 27.48 | | 91.63 | 10.55 | 102.18 |
| 983 | 10/1/2016 | 9/30/2026 | Red Willow | | 18.48 | | 18.48 | | 18.48 |
| 984 | 10/1/2016 | 9/30/2026 | Red Willow | | | 52.04 | 52.04 | | 52.04 |
| 990 | 10/1/2016 | 9/30/2026 | Red Willow | | 2 | 46.58 | 48.58 | | 48.58 |
| 994 | 10/1/2016 | 9/30/2026 | Red Willow | | 7 | | 7 | | 7 |
| 995 | 10/1/2016 | 9/30/2026 | Red Willow | | 69.8 | | 69.8 | 2.47 | 72.27 |
| 996 | 10/1/2016 | 9/30/2026 | Red Willow | | 7.61 | | 7.61 | | 7.61 |
| 1001 | 10/1/2016 | 9/30/2026 | Red Willow | | 124.4 | | 124.4 | 31.96 | 156.36 |
| 1005 | 10/1/2016 | 9/30/2031 | Red Willow | | 54.01 | | 54.01 | | 54.01 |
| 1006 | 10/1/2016 | 9/30/2026 | Red Willow | 30.1 | 3 1.0 1 | 84.6 | 114.7 | | 114.7 |
| 1007 | 10/1/2016 | 9/30/2026 | Red Willow | 30.1 | 40.1 | 54.0 | 40.1 | | 40.1 |
| 1010 | 10/1/2016 | 9/30/2026 | Red Willow | 2.48 | 70.1 | 37.6 | 40.08 | | 40.08 |
| 1011 | 10/1/2016 | 9/30/2026 | Red Willow | 14.91 | 51.4 | 25.09 | 91.4 | | 91.4 |
| 1013 | 10/1/2016 | 9/30/2026 | Hitchcock | 14.71 | 102.63 | 23.09 | 102.63 | | 102.63 |
| 1055 | 10/1/2017 | 9/30/2020 | Furnas | | 37.74 | | 37.74 | | 37.74 |
| 1067 | 10/1/2017 | 9/30/2032 | Red Willow | | 125.66 | | 126.66 | | 125.66 |
| 1007 | 10/1/201/ | 9/ 3U/ ZU3Z | | 100 14 | | 1.010.65 | | 0.4 | |
| | | | TOTALS | 129.14 | 2,592.24 | 1,018.65 | 3,740.03 | 84 | 3,824.03 |

2018 CREP Performance Report December 2018

CREP CONTRACTS FOR H&RW IRRIGATION DISTRICT

| | | | County | Ground- water Only | Surface Water Only | Commingled | Total Acres | Total Non-Irrigated | Total |
|------|------------|-----------|------------|--------------------------|--------------------------|------------|----------------|------------------------|--------|
| ID | Start Date | End Date | Name | Acres | Acres | Acres | Irrigated | Acres | Acres |
| 230 | 1/1/2006 | 9/30/2020 | Red Willow | | | 134.9 | 134.9 | | 134.9 |
| 248 | 11/1/2005 | 9/30/2020 | Red Willow | 73.8 | 10.1 | 49.9 | 133.8 | 6.9 | 140.7 |
| 253 | 10/1/2005 | 9/30/2020 | Hitchcock | | | 24 | 24 | | 24 |
| 382 | 1/1/2006 | 9/30/2020 | Hitchcock | | 53.9 | | 53.9 | | 53.9 |
| 563 | 10/1/2005 | 9/30/2020 | Red Willow | | | 120.1 | 120.1 | | 120.1 |
| 585 | 11/1/2005 | 9/30/2016 | Red Willow | | | 79.1 | 79.1 | | 79.1 |
| 698 | 10/1/2006 | 9/30/2021 | Hitchcock | 4.5 | | 80.5 | 85 | | 85 |
| 875 | 12/1/2007 | 9/30/2022 | Red Willow | | 50.6 | | 50.6 | 1.6 | 52.2 |
| 959 | 10/1/2016 | 9/30/2026 | Red Willow | | | 70 | 70 | 9.1 | 79.1 |
| 1000 | 12/1/2016 | 9/30/2026 | Red Willow | | 53.33 | | 53.3 | 5.84 | 59.17 |
| 1020 | 10/1/2016 | 9/30/2026 | Red Willow | | 19.3 | 87.5 | 106.8 | | 106.8 |
| 1056 | 10/1/2017 | 9/30/2027 | Red Willow | | | 15.5 | 15.5 | | 15.5 |
| | | | TOTALS | 78.3 | 187.23 | 582.4 | 847.93 | 23.44 | 871.37 |

<u>APPENDIX I</u>

Republican Basin CREP Accounting Procedures

The basic premise for the Platte-Republican Conservation Reserve Enhancement Program (CREP) is to improve water quantity and quality, enhance wildlife habitat, reduce irrigation water consumptive use and reduce agricultural chemical and sediment runoff by retiring existing water uses for a period of ten to fifteen years. The retirement of existing water uses must not cause harm to existing water rights users. It is our task to protect and/or store only the consumptive use portion of the of the water right enrolled in CREP and in turn maintain return flows in proper timing and amount.

Natural Flow Only Permits (Non Project Water)

- 1) Protected by natural flow transfer permit
- 2) Transferred permit retains same priority date
- 3) According to Nebraska Law, if the transferred permit is senior to a storage reservoir, the transferred permit water would be passed through the reservoir. If the transferred permit is junior to a storage reservoir, it could be stored in the reservoir.

Storage Permits (Project Water)

- 1) Calculate the amount of estimated water supply for each acre assuming no CREP.
- 2) Calculate CREP Water saved due to diversions foregone.

(CREP Acres) x (Estimated Delivery per Acre) x (% Consumptive Use) = CREP Water (Consumptive Use Portion)

3) Calculate amount of water not consumed due to diversions forgone by CREP contract.

(Estimated Total Release) – (CREP Water) = Total Water Available for Diversion

4) The amount of CREP Water (Consumptive Use Portion) will remain in the reservoir as "CREP Water" as long as the total reservoir contents are below the reservoirs target level as determined by the Nebraska Game and Parks Commission to maintain the fishery.

Desirable Target Elevations - NE Game & Parks Co.

| Reservoir Name | Elevation | Content - AF | | |
|----------------|-----------|--------------|--|--|
| Enders | 3,089.40 | 14,009 | | |
| Swanson | 2,735.00 | 45,211 | | |
| Hugh Butler* | 2,570.00 | 19,901 | | |
| Harry Strunk | 2,355.00 | 19,631 | | |
| Harlan County | 1,927.00 | 118,099 | | |

- 5) The CREP savings will be credited to a CREP storage account for each lake having CREP savings on September 30th of the year that it was accrued. The CREP Storage Account will be charged evaporation and seepage losses in proportion to the amount of water in the CREP account in proportion to the total amount of water in the lake that has savings due to CREP.
- 6) If at any time during the year the elevation of each lake having CREP storage savings reaches the trigger level elevation as identified in the Platte-Republican CREP Memorandum of Agreement (MOA), then the CREP Account will be reset to zero. When the elevation of any lake identified in the Platte-Republican CREP MOA falls below the target, CREP Water Savings will accrue when diversions are made.

Accounting Notes:

- Consumptive Use shall be defined as 1 Return Flow as percent (%) of canal diversion as computed in the Republican River Compact Agreement annual accounting procedures, Attachment 7. The most recent computations for each canal will be used to calculate consumptive use.
- Evaporation is to be calculated monthly
- Monthly evaporation charged to the CREP account will be totaled for the year.
- Evaporation charged to the CREP account is to be proportionate to the amount of CREP Water in relation to total amount of water in the reservoir
- CREP accounting is to be completed by December 1st each year
- The Bureau of Reclamation will make a good faith effort to avoid releasing any CREP water during the year.
- *Hugh Butler Lake elevation was being maintained near the dead pool to reduce risk related to embankment cracking discovered in late 2009. The reservoir storage has been evacuated and no irrigation releases will be made until the dam has been repaired. Due to the current condition for the purposes of this report the reservoir is considered to be operationally full and no net savings of CREP water can be realized.

APPENDIX J

Accounting for CREP Water Stored in Lake McConaughy

MEMORANDUM OF AGREEMENT

between
Nebraska Department of Natural Resources
and
The Central Nebraska Public Power and Irrigation District
regarding
Accounting for CREP Water Stored in Lake McConaughy

This Memorandum of Agreement is entered into by the State of Nebraska, Department of Natural Resources (NDNR), 301 Centennial Mall South, P.O. Box 94676, Lincoln, NE 68509 and The Central Nebraska Public Power and Irrigation District (CNPPID), 415 Lincoln Street, P.O. Box 740, Holdrege, NE 68949 on this __174h_ day of October, 2006.

WHEREAS, the State of Nebraska and the United States Department of Agriculture have implemented a joint program known as the Platte-Republican Resources Area Conservation Reserve Enhancement Program (CREP) whose purposes are to enhance wildlife habitat in Nebraska and to improve water quality and quantity; and

WHEREAS, the CREP program requires the State of Nebraska to, among other things, reduce the consumptive use of water for crop irrigation and increase the amount of water within reservoirs in the CREP priority area; and

WHEREAS, the CNPPID owns and operates Lake McConaughy, a large reservoir within the CREP priority area that stores water appropriated for irrigation use, including water appropriated to farmers who have enrolled in CREP; and

WHEREAS, the CNPPID desires to cooperate with the State of Nebraska and assist the State with its efforts to enhance wildlife habitat and improve water quantity and quality in the State through the CREP program by accounting for water stored in Lake McConaughy due to participation in the CREP program.

NOW THEREFORE, the parties hereby agree that water stored in Lake McConaughy that can be attributed to the CREP program will be accounted for as follows:

- CNPPID agrees to limit the use of a quantity of water in Lake McConaughy in
 accordance with the procedures and formulae described below in order to account
 for the reduction in water used by customers of the canals and irrigation districts
 below Lake McConaughy on lands served by storage water or served by a
 combination of storage and natural flow who are enrolled in CREP. This
 quantity of water shall be referred to as "CREP water."
- The water shall be considered CREP water as long as no more than a total of 2,000 acres of land irrigated by storage water from CNPPID's Lake McConaughy are enrolled in CREP in any given year. If more than this amount is enrolled in CREP, a different accounting system will be developed if determined to be necessary by CNPPID.

3. If the appropriation enrolled in CREP did not receive an instream use transfer, the formula for quantifying the CREP water shall be:

((Cumulative total irrigation diversion in the storage use time period x (1-transportation loss) x (1 - application loss)) / number of acres under the canal water right) x CREP acres = water saved by CREP in Lake McConaughy, by canal

WHERE:

- a. Storage use time period = any day in which storage water was diverted at the headgate of each canal. CNPPID and NDNR, (and following consultation with the Nebraska Public Power District (NPPD) in those cases involving NPPD canals or their contract canals), will agree which of these periods will be included in the cumulative total diversion in the formula.
- b. Transportation loss = loss between diversion at the canal Headgate on the river and delivery to the field which is assumed to be 50%
- Application loss = assumed efficiency of the field application for the CREP acres which is assumed to be 50%
- 4. If the appropriation enrolled in CREP received an instream use transfer, the formula for quantifying the CREP water in Lake McConaughy shall be the same as #3 above but the amount of water transferred to an instream use will be subtracted from this calculation. NDNR and CNPPID must mutually determine that this formula should be applied and if agreement is not reached, no water will be credited to Lake McConaughy from these CREP acres.
- 5. There may be periods (one or more days) during the summer that contractual limitations preclude CREP from saving water or wet periods that prevent natural flow from being saved. CNPPID will gather information about the way in which the weather affected operation of irrigation canals from the operators of the canals and irrigation districts that have Lake McConaughy storage use rights. When the canals have to alter their operating procedures because of the weather conditions described below, the formula in #3 above will not be applied.
 - The climatic conditions were not dry enough to require that storage water for irrigation be released from McConaughy and diverted by the canal.
 - b. The climatic conditions were so dry that canal operations were planned to not meet the full irrigation demand for the acres under contract to receive surface water.
 - c. The natural flow water conserved by the reduction in consumptive use due to participation in CREP is not used by another canal relying on Lake McConaughy as a source of supply and that canal is not taking storage

water. (Another canal must be able to make use of the conserved natural flow in exchange for reduced storage releases from Lake McConaughy for the benefit to accrue in the Lake.) Examples of when this might occur include when natural flow available exceeds the demands by canals relying on McConaughy or when canals not associated with McConaughy storage are opened from administration. This exception to the use of the formula in #3 will be applied when there is natural flow passing the Platte River at Cozad gage and/or being returned at the Johnson #2 River Return and Kearny Canal is not requesting administration. The record of the most junior natural flow appropriation that is not being regulated will also be used to determine the application of this exception.

- The maximum water quantified as CREP water from CNPPID's contract canals cannot exceed the difference between the contracted storage limit measured at the headgate of those canals and the actual storage delivered.
- 7. The maximum water quantified as CREP water from NPPD's canals and contract canals cannot exceed the difference between the contractual limitation on storage water use contained in the 1954 Water Storage Agreement between CNPPID and NPPD and the actual storage delivered to that location.
- 8. The CREP water savings will be calculated on September 30 of the year that it was accrued and will be tracked separately in Lake McConaughy. The CREP water will be charged evaporation and seepage losses in proportion to the amount of CREP water to the total amount of water in the Lake in the same manner as the Environmental Account.
- 9. If at any time during the year the elevation of Lake McConaughy is above the target elevation of 3,218 feet msl or 650,000 acre feet of storage as identified in the Memorandum of Agreement between the United States Department of Agriculture and the NDNR regarding the Nebraska Platte-Republican Resources Area CREP, the CREP water will cease to be tracked separately and will become available for use by CNPPID and its water service customers. When the elevation of Lake McConaughy falls below the target elevation, CREP water savings will accrue when diversions are made.
- 10. If the land enrolled in CREP is irrigated by both surface and ground water it shall be assumed that the land was irrigated with ground water only. No surface water savings will be considered CREP water unless the NDNR provides documentation to prove otherwise.
- 11. CNPPID does not guarantee, warrant or insure to the NDNR its right or authority to enter into this Agreement or to provide the water services described herein. NDNR shall make no claims against CNPPID on account of any party having a superior right to the use of the CREP water. In the event any party claims to have a superior right to the use of the CREP water, CNPPID, in its sole discretion, may settle said claim or claims for such consideration and upon such terms as CNPPID may deem proper.

12. This Agreement is for a term of twenty (20) years beginning on the first day of April, 2005, and ending on the last on the last day of March, 2025. The term of this Agreement may be extended or earlier terminated by mutual written agreement of CNPPID and NDNR.

THE CENTRAL NEBRASKA PUBLIC POWER AND IRRIGATION DISTRICT

By: Date: 10-12-06

Don Kraus, General Manager

NEBRASKA DEPARTMENT OF NATURAL RESOURCES

Nebraska Department of Natural Resources

APPROVED

AS TO FORM & CONTENT BY NDNR LEGAL COUNSEL

DATE 10-18-06