# Welcome to the Statewide Flood Hazard Mitigation Plan Update

#### Planning Committee Meeting #2 8/10/2021



If you encounter any technical difficulties, please send a private chat message to Michele York, or email <u>Michele.York@Nebraska.gov</u>



This webinar is being recorded and will be posted for those unable to attend



#### WELCOME



#### **STUDY TEAM**

#### Nebraska Department of Natural Resources

#### Adele Phillips, CFM

Flood Mitigation Planner Adele.Phillips@nebraska.gov 402-471-9252

#### **Engineering Consultant: HDR, Inc.**

John Engel, PE Water Resources Engineer John.Engel@hdrinc.com 402-926-7110

#### Stephanie Rittershaus Communications Stephanie.Rittershaus@hdrinc.com 402-548-5017

Julie Molacek Coordinator Julie.Molacek@hdrinc.com 402-399-1458



## PLANNING COMMITTEE ROLE

- Cooperation in Plan development
- Ensure agency and statewide representation and participation
- Share mutually-beneficial information
- Provide Plan review and comments



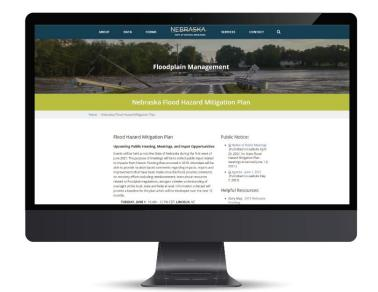
#### **01** Welcome

- **02** Review of Online Public Meeting Input
- **03** Past Document "Flood History and Flood Types" Update
- **04** Current Document Sections for Review
- **05** Input Flood Mitigation Strategies
- 06 Next Steps

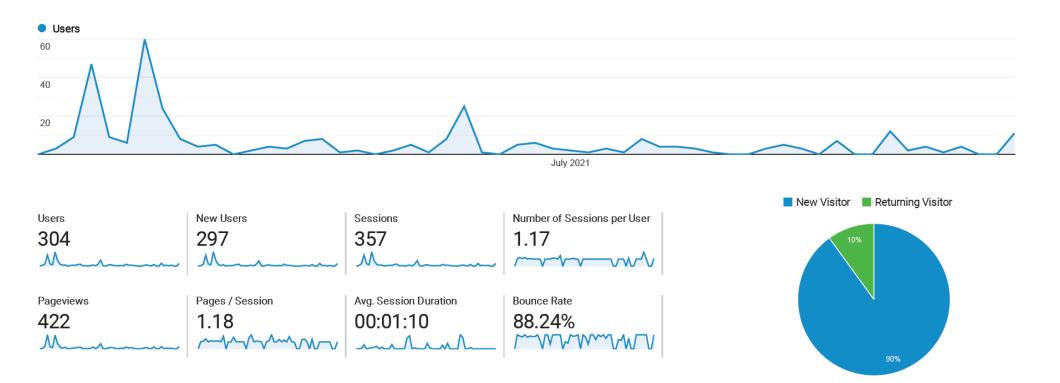


## **ONLINE MEETING OVERVIEW**

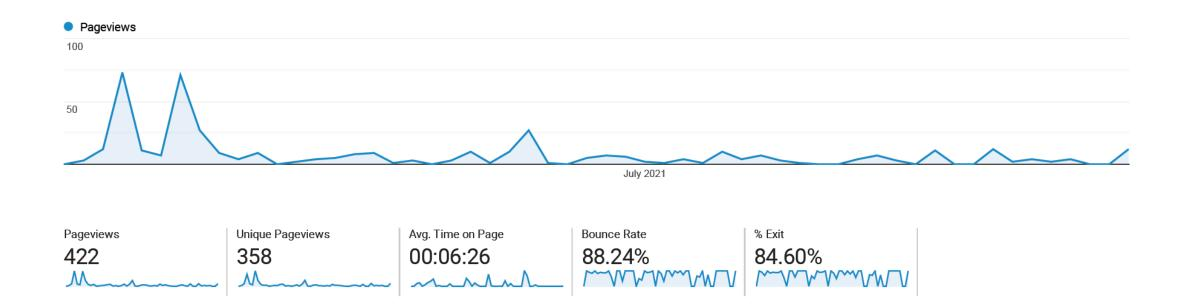
- Story Map Format
  - <u>https://dnr.nebraska.gov/floodplain/nebraska-flood-hazard-mitigation-plan</u>
- Interactive GIS mapping to provide comments
- Surveys/Input
  - 2019 flood impacts and recovery
  - Floodplain management resources
  - General comments
  - Closed Friday, July 23, 2021



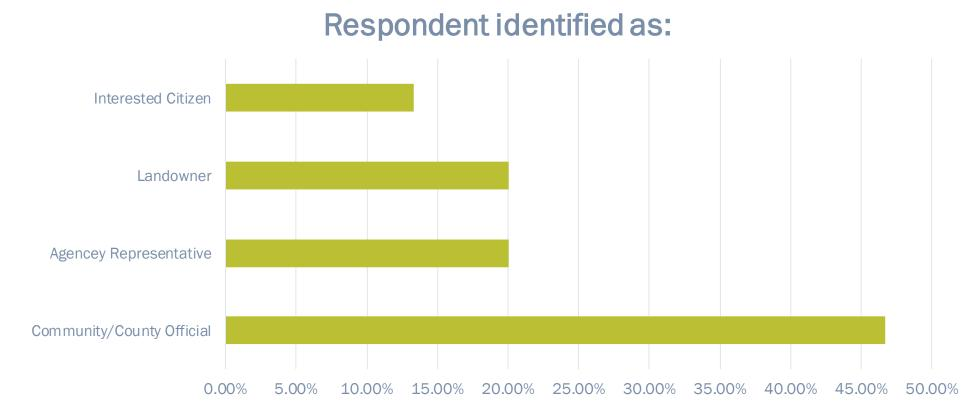






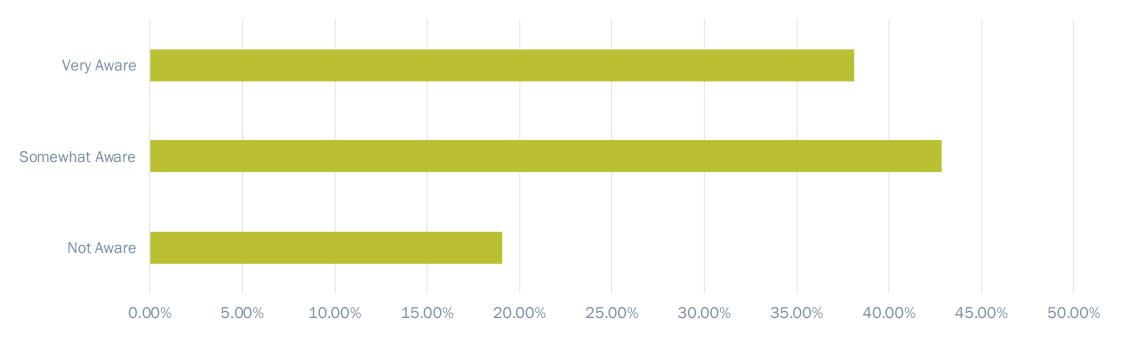






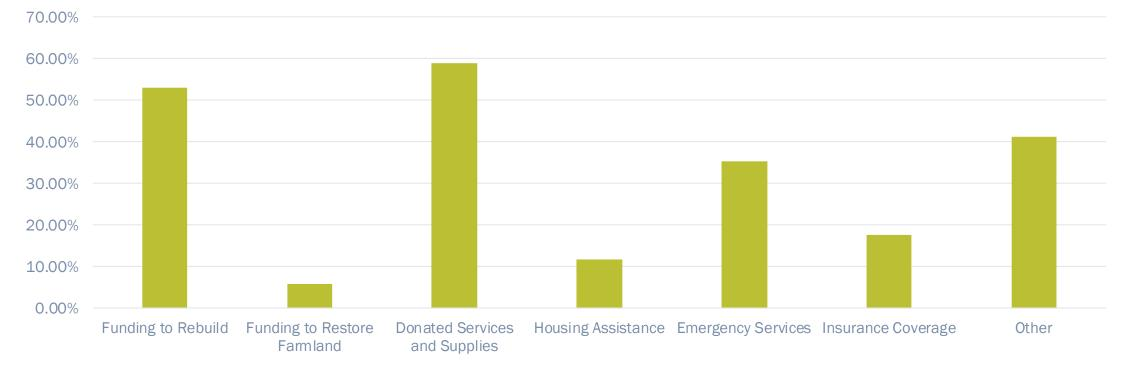


# Level of awareness regarding the availability of flood recovery resources



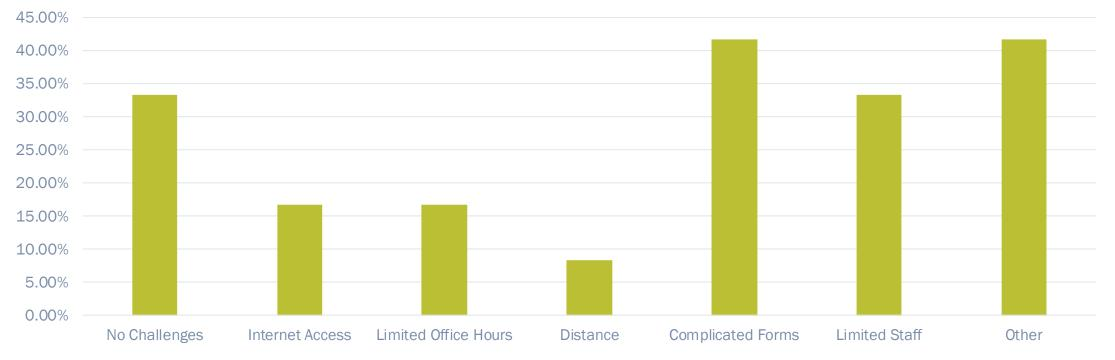


#### All Flood recovery resources accessed:



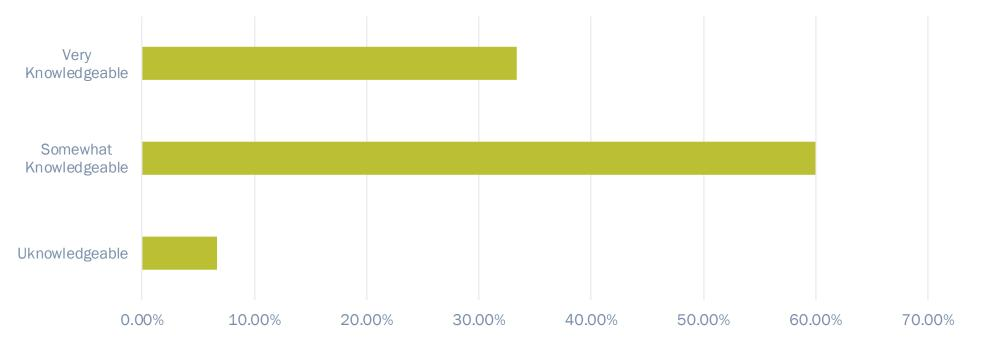


What challenges were encountered related to availability and ease of accessing resources?



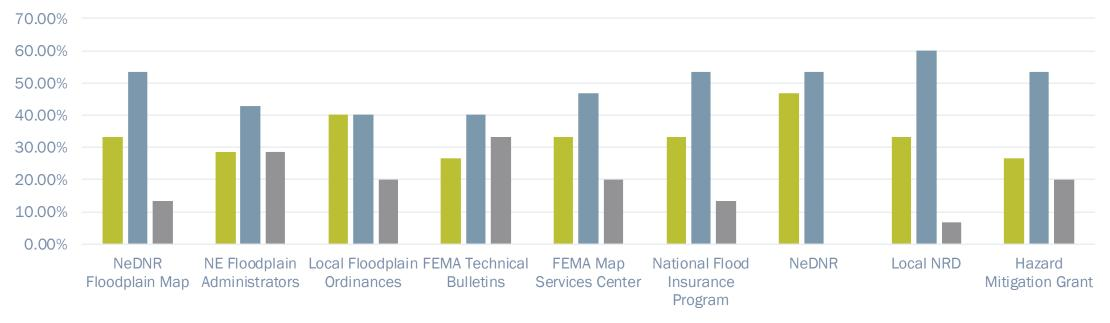


# How knowledgeable are respondents regarding community floodplain regulations?





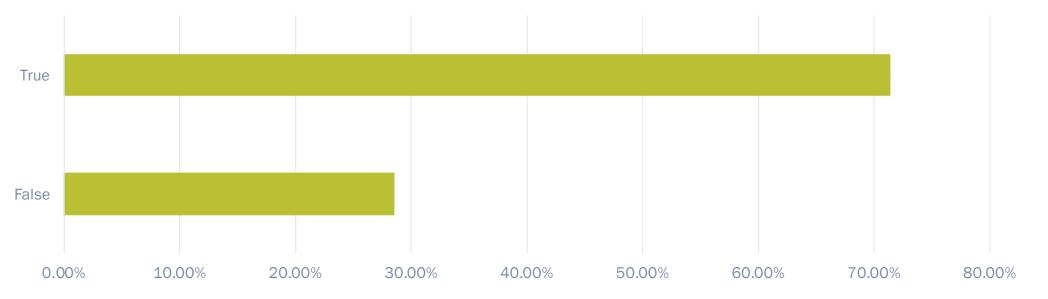
#### Level of Awareness and Interaction with Floodplain Resources and Sources for Information



Very Aware Somewhat Aware Not Aware



Respondent understands which agencies require consultation, coordination, and/or permits prior to flood repairs and any planned mitigations.





### FLOOD HISTORY AND FLOOD TYPES DOCUMENT SECTION

- Comment Period on Document closed
- Received approximately 15 comments
- Currently addressing comments and incorporating into Document
- Anticipate finalizing this section this month



# PLAN DOCUMENTS FOR REVIEW



- <u>https://dnr.nebraska.gov/floodplain/nebraska-flood-hazard-mitigation-plan</u>
  - Documents currently available for review
  - Review/comment form
- Plan Process
- Funding
- Lessons Learned
- \$
- Available now through Tuesday, August 31, 2021 (three weeks from today)
- Upcoming: Regulatory Review



#### SECTION 2 – PLANNING PROCESS

- Section sets the stage for this planning effort
  - Current Plan from 2013
  - Numerous flood events, change in funding sources, shift in priorities, etc. have occurred necessitating plan update
  - Planning process, documentation, and coordination/integration with other planning efforts



### **SECTION 5 – FUNDING SOURCES**

#### Federal



- •Other
- Funding Issues and Challenges



## **SECTION 6 – LESSONS LEARNED**

- Disasters hinder effective coordination and communication. In 2019 funding entities had difficulty effectively sharing information about disaster recovery resources with impacted communities and individuals.
- Disaster-related federal funding provides a valuable opportunity. However, these programs have significant administrative work and cost-matching requirements that were a major burden on staff statewide following the 2019 disasters.
- While there are numerous federal programs providing funding to support the recovery from the 2019 disasters, the state may experience a shortage of funding to cover the entire cost.
- The 2019 disasters revealed flood risks in areas outside of the special flood hazard area.
- Some preexisting policies and regulations posed notable challenges to response and recovery efforts following the 2019 disasters.



# **SECTION 6 – LESSONS LEARNED**

- Housing damaged by disasters and left unrepaired can rapidly become a burden to the surrounding community.
- Process for a local jurisdiction to access funding to remediate an impacted property is often cumbersome and may be slower than the community desires.
- Homeowner's and renter's insurance policies typically do not cover damage resulting from flooding. More than 400 Nebraska communities participate in the National Flood Insurance Program, less than 20% of 2019 Individual Assistance Program applicants and less than two percent of renters had flood insurance coverage.
- Active mitigation measures can be difficult to implement, especially in instances of flooding where conditions can worsen rapidly and without warning.



# PLAN DOCUMENTS FOR REVIEW



- <u>https://dnr.nebraska.gov/floodplain/nebraska-flood-hazard-mitigation-plan</u>
  - Documents currently available for review
  - Review/comment form
- Plan Process
- Funding
- Lessons Learned
- \$
- Available now through Tuesday, August 31, 2021 (three weeks from today)
- Upcoming: Regulatory Review



### INPUT

- Flood Mitigation Strategies
  - Facilitate response/recovery
  - Lessen Flood Impacts
  - Overall community resiliency from flooding
- Have you identified mitigation strategies for your area?
- Have you identified specific flooding sources/impact areas for mitigation?





## **NEXT STEPS**

- Visit the website to access documents for review, more information, links
  - <u>https://dnr.nebraska.gov/floodplain/nebraska-flood-hazard-mitigation-plan</u>
- Meetings
  - Regular meetings will be held every other month
    - October 12, 2021 10:00 AM
      - Risk assessment Approach
      - Mitigation Strategies





#### **FUTURE MEETING TOPICS**

ිලින් Meeting	Age Meeting Topic	
Kickoff Meeting ( <b>July 23</b> )	<ul> <li>Introduction and Purpose</li> <li>Public Meeting Recap</li> </ul>	<ul> <li>Flood Types and Flood History</li> <li>Next Steps</li> </ul>
Meeting #2 ( <b>TODAY</b> )	<ul> <li>Recovery and Funding Sources</li> <li>Assessment of Opportunities for Improvement</li> </ul>	<ul> <li>Plan Maintenance Process</li> </ul>
Meeting #3	<ul> <li>Flood Impact Analysis, Pt. 1</li> </ul>	<ul> <li>Mitigation Strategy, Pt. 1</li> </ul>
Meeting #4	<ul> <li>State Capability Assessments</li> </ul>	<ul> <li>Regulatory Framework Evaluation</li> </ul>
Meeting #5	<ul> <li>Flood Impact Analysis, Pt. 2</li> <li>Mitigation Strategy, Pt. 2</li> </ul>	<ul> <li>Coordination with Local Mitigation</li> <li>Planning</li> </ul>
Meeting #6	<ul> <li>Draft Plan Review</li> </ul>	
Meeting #7	<ul> <li>Public Hearing Recap</li> </ul>	<ul> <li>Final Draft Plan Approval</li> </ul>



## **QUESTIONS?**

